A CENTURY OF SCIENCE IN SOUTH AFRICAN ESTUARIES: BIBLIOGRAPHY AND REVIEW OF RESEARCH TRENDS

A.K. Whitfield & N.G. Baliwe

South African Institute for Aquatic Biodiversity (SAIAB) Private Bag 1015, Grahamstown 6140

TABLE OF CONTENTS

ACKNOWLEDGEMENTS

This report, published by the South African Network for Coastal and Oceanic Research (SANCOR), was supported and sponsored by the South African Institute for Aquatic Biodiversity (SAIAB). Numerous individuals from several academic and research institutions are thanked for their support and contributions to the bibliography. In particular, we are most grateful to the SAEON Elwandle Node staff for compiling the South African Estuarine Information System (http://www.saeonmarine.co.za/saeis) and making it available to all. The fact that references on the SAEIS database are freely available in pdf format has meant that some unpublished grey literature can now be included in this bibliography.

This report should be cited as follows:

Whitfield, A.K. & Baliwe, N.G. 2013. A century of science in South African estuaries: Bibliography and review of research trends. SANCOR Occasional Report No. 7: 289 pp.

An electronic copy of this report can be downloaded from the SANCOR website http://sancor.nrf.ac.za and a regularly updated version of the bibliography will available on the SAIAB website http://www.saiab.ac.za.

INTRODUCTION

In March 1993 a co-ordinated research programme on Decision Support for the Conservation and Management of Estuaries was launched under the auspices of the Consortium for Estuarine Research & Management (CERM) and funded by the Water Research Commission (WRC). A procedure was developed whereby decision support systems were to be structured around certain key issues, with currently available information and wisdom providing the basis for individual decision support modules. A collation of scientific information on individual southern African estuaries was identified as a high priority in order to facilitate subsequent components of the CERM contract with the WRC. To cater for this need, a separate WRC Report (No. 577/1/95) entitled *Available Scientific Information on Individual South African Estuarine Systems* was published in 1995.

In June 2000 it was recommended that an updated hard copy of the report be produced and this was implemented in July 2000 with the production of WRC Report No. 577/3/00. In addition to providing valuable data sources for individual systems, the more recent version also highlighted those estuaries for which limited information was available. The additional work and new interpretations concerning South African estuaries during the past decade has necessitated the production of this latest version which we hope will be of use to local and international estuarine scientists, students, environmental practitioners and managers. We have also used the bibliography to examine research outputs and trends in the South African estuarine science field.

APPROACH & ANALYSES

For the purposes of this report, estuarine systems have been divided into three major biogeographic regions, viz. subtropical from the Kosi Estuary in KwaZulu-Natal to the Mbhashe Estuary in the Eastern Cape, warm temperate from the Mendwana Estuary in the Eastern Cape to the Ratels Estuary near Cape Agulhas, and cool temperate from the Uilkraals Estuary to the Orange River mouth on the Northern Cape coast Each estuary has been placed in one of the three biogeographic categories described above, a map of which is shown below.

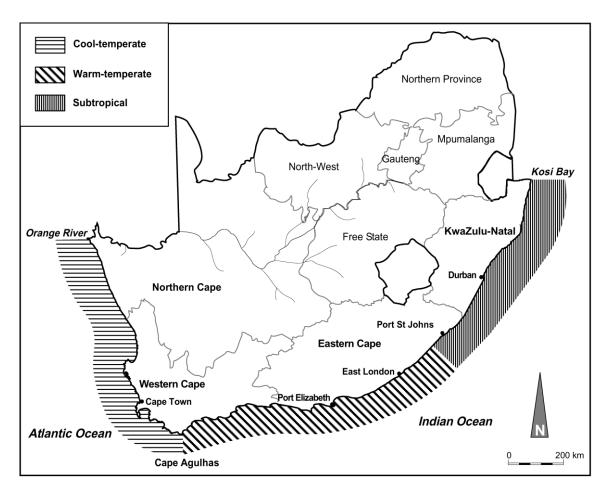


Figure 1. Map of southern Africa showing the three major biogeographic regions used in this document.

Systems that do not function as estuaries using the widely accepted definition of Day (1980) were not included in this report and are listed in Table 1. Previously functional estuaries such as the Sout, Baakens, Ngqurha and Sipingo, which have been drastically altered as a result of canalization, industrialization and urbanization, are included in this report because of the potential for rehabilitation. The Papkuils, which may not have been a functional estuary in its natural state (and is now an industrial waste-water canal), is excluded from this analysis.

Table 1. Inlets to the sea (some of which are intermittent) that probably do not function as estuaries.

COASTAL INLET NAME	GPS COORDINATES	BIOGEOGRAPHIC REGION Cool temperate		
Holgat	28°58'43"S; 16°43' 15" E			
Buffels	29°40'38"S; 17°3'2"E	Cool temperate		
Swartlintjies	30°15'47"S; 17°15'33"E	Cool temperate		
Spoeg	30°28' 21"S; 17°21'31"E	Cool temperate		
Bitter	30°35'53"S; 17°26'34"E	Cool temperate		
Groen	30°50'48"S; 17°34'35"E	Cool temperate		
Dwars (North)	33°24'15"S; 18°13'39"E	Cool temperate		
Dwars (South)	33°26'12"S; 18°15'46"E	Cool temperate		
Modder	33°29'5"S; 18°18'24"E	Cool temperate		
Jakkals	32°5'4"S; 18°18'48"E	Cool temperate		
Lêerbaai	33°32'14"S; 18°19'4"E	Cool temperate		
Jacobsbaai	33°31'12"S; 18°19'27"E	Cool temperate		
Wadrif	32°12'16"S; 18°19'30"E	Cool temperate		
Bok	33°34'8"S; 18°20'2"E	Cool temperate		
Silwerstroom	33°34'39"S; 18°21'8"E	Cool temperate		
Olifantsbos	34°15'26"S; 18°22'58"E	Cool temperate		
Elsies	34°9'37"S; 18 ⁰ 25'53"E	Cool temperate		
Buffels (West)	34°19'5"S; 18°27'42"E	Cool temperate		
Mossel	34°24'29"S; 19°16'21"E	Cool temperate		
Rooi	34°3'3"S; 22°17'3"E	Warm temperate		
Skaapkop	34°2'23"S; 22°29'55"E	Warm temperate		
Meul	34°0'49"S; 22°32'35"E	Warm temperate		
Grooteiland	34°5'9"S; 23°12'34"E	Warm temperate		
Kranshoek	34°5'11"S; 23°13'30"E	Warm temperate		
Crooks	34°5'28"S; 23°14'44"E	Warm temperate		
Brak	33°59'49"S; 23°31'49"E	Warm temperate		
Witels	33°59'18"S; 23°42'8"E	Warm temperate		
Geelhoutbos	34° 0'22"S; 23°47'8"E	Warm temperate		
Kleinbos	34° 0'42"S; 23°48'46"E	Warm temperate		
Bruglaagte	34°1'34"S; 23°56'12"E	Warm temperate		
Langbos	34°1'58"S; 23°58'25"E	Warm temperate		
Sanddrif	34°2'13"S; 24°0'17"E	Warm temperate		
Boskloof	34° 5'31"S; 24°17'41"E	Warm temperate		
Klipdrif	34°10'20"S; 24°38'13"E	Warm temperate		
Salt vlei	33°36'54"S; 26°52'55"E	Warm temperate		
Blue Krans	33°21'15"S; 27°22'36"E	Warm temperate		
Freshwater Poort	33°20'6"S; 27°24'50"E	Warm temperate		
Mfihlelo	31°26'9"S; 29°47'53"E	Subtropical region		
Mlambomkhulu	31°26'0"S; 29°49'18"E	Subtropical region		
Mkhambathi	31°16'27"S; 30°1'26"E	Subtropical region		
Mlazi	29°58'10"S; 30°58'42"E	Subtropical region		

The following extremely small systems (Table 2) have catchments arising within the immediate coastal environment, are seldom linked to the sea, and make a minimal contribution (in some instances a zero contribution) to the overall estuarine biota of southern Africa. All these systems are excluded from this report because of their limited proven estuarine functions. However, this does not imply that they are unimportant ecosystems. There are also numerous small coastal stream inlets (micro-estuaries?) linked to the sea, especially along the Eastern Cape coast, which may or may not have estuarine attributes. These inlets, mostly unnamed, are included in Table 2 and require further study in order to determine whether they function as estuaries or not.

Table 2. Extremely small estuaries with very limited estuarine biota, as well as small coastal stream inlets whose functioning is currently unknown.

NAME OF ESTUARY	GPS COORDINATES	GEOGRAPHIC REGION Cool temperate		
Sewejaarskop	31°05'53"S; 17°43'53"E			
Paternosterbaai	32°48'8"S; 17°54'1"E	Cool temperate		
Booiskraal	34°17'14"S; 18°23'46"E	Cool temperate		
Kaapsedrif	34°6'20"S; 24°23'13"E	Warm temperate		
Helpmekaars	33°58'48"S; 23°35'57"E	Warm temperate		
Klip	33°58'42"S; 23°37'1"E	Warm temperate		
Shwele-Shwele	33°15'36"S; 27°31'19"E	Warm temperate		
Mvubukazi	33°4'11"S; 27°50'33"E	Warm temperate		
Ngqenga	33°3'22"S; 27°51'53"E	Warm temperate		
Mthwendwe	32°44'26"S; 28°17'9"E	Warm temperate		
Mbokotwana	32°37'20"S; 28°27'17"E	Warm temperate		
Masiminana	32°33'09"S; 28°33' 15"E	Warm temperate		
Gume	32°19'15"S; 28° 48' 58"E	Warm temperate		
Ngomane	32°18'48"S; 28°49'32"E	Warm temperate		
Dwesana	32°16'56"S; 28°52'27"E	Warm temperate		
Unnamed 1	32°15'45"S; 28°53'24"E	Warm temperate		
Dakana	32°13'13"S; 28°56'17"E	Subtropical region		
Kwa-Suka	32°12'19"S; 28°56'48"E	Subtropical region		
Unnamed 2	32°6'23"S; 29°02'46"E	Subtropical region		
Lubanzi	32°4'28"S; 29°5'10"E	Subtropical region		
Mhlahlane	32°3'50"S; 29°5'14"E	Subtropical region		
Mthonjane	32°1'59"S; 29°6'43"E	Subtropical region		
Unnamed 3	32°1'14"S; 29°7'30"E	Subtropical region		
Unnamed 4	32°1'1"S; 29°7'46"E	Subtropical region		
Unnamed 5	31°59'44"S; 29°8'13"E	Subtropical region		
Ku-Bomvu	31°59'19"S; 29°8'56"E	Subtropical region		
Unnamed 6	31°55'30"S; 29°13'29"E	Subtropical region		
Unnamed 7	31°55'25"S; 29°13'37"E	Subtropical region		
Unnamed 8	31°55'8"S; 29°13'40"E	Subtropical region		
Unnamed 9	31°54'44"S; 29°14'03"E	Subtropical region		
Unnamed 10	31°54'30"S; 29°14'12"E	Subtropical region		
Unnamed 11	31°52'46"S; 29°15'41"E	Subtropical region		
Unnamed 12	31°52'27"S; 29°15'45"E	Subtropical region		
Unnamed 13	31°52'13"S; 29°15'44"E	Subtropical region		
Unnamed 14	31°50'26"S; 29°17'27"E	Subtropical region		
Mtonga Unnamed 15	31°47'35"S; 29°20'53"E	Subtropical region Subtropical region		
Unnamed 16	31°46′50"S; 29°21′13"E 31°46′8"S; 29°21′14"E	Subtropical region Subtropical region		
Ndluzula	31°44'28"S; 29°23'13"	Subtropical region		
Tyityane	31°40′5″S; 29°29′29″E	Subtropical region		
Ntloloba	31°39'33"S; 29°30'3"E	Subtropical region		
Gxwaleni	31°39'19"S; 29°30'24"E	Subtropical region		
Mnenga	31°37'S; 29°34'5"E	Subtropical region		
Unnamed 17	31°36'57"S; 29°34'7"E	Subtropical region		
Unnamed 18	31°36'47"S; 29°34'7E 31°36'47"S; 29°34'27"E	Subtropical region		
Manzana	31°36'1"S; 29°36'4"E	Subtropical region		
Gugu	31°35'6"S; 29°36'58"E	Subtropical region		
Unnamed 19	31°34'39"S; 29°37'39"E	Subtropical region Subtropical region		
Unnamed 20	31°34'39'S, 29°37'39 E 31°34'35"S; 29°37'39"E	Subtropical region Subtropical region		
Unnamed 21	31°33'32'S; 29°38'47"E	Subtropical region		
Unnamed 22	31°33'17"S; 29°39'05"E	Subtropical region		
Ingo	31°32'56"S; 29°39'38"E	Subtropical region		
11180	51 52 50 B, 27 57 50 E	Suotropical region		

NAME OF ESTUARY	GPS COORDINATES	GEOGRAPHIC REGION			
Ntyivini	31°32'41"S; 29°40'3"E	Subtropical region			
Dakana	31°32'6"S; 29°40'43"E	Subtropical region			
Mguga	31°30'45"S; 29°41'51"E	Subtropical region			
KwaNyambalala	31°28'6"S; 29°44'4"E	Subtropical region			
Unnamed 23	31°27'4"S; 29°45'17"E	Subtropical region			
Unnamed 24	31°26'47"S; 29°45'55"E	Subtropical region			
Unnamed 25	31°26'42"S; 29°46'6"E	Subtropical region			
Sikatsha	31°26'37"S; 29°46'17"E	Subtropical region			
Cutweni	31°26'18"S; 29°47'12"E	Subtropical region			
Unnamed 26	31°26'8"S; 29°48'9"E	Subtropical region			
Unnamed 27	31°26'4"S; 29°48'32"E	Subtropical region			
Unnamed 28	31°23'51"S; 29°52'44"E	Subtropical region			
Unnamed 29	31°23'49"S; 29°52'49"E	Subtropical region			
Maviti	31°23'26"S; 29°53'41"E	Subtropical region			
Thezana	31°22'31"S; 29°54'21"E	Subtropical region			
Magogo	31°22'1"S; 29°55'10"E	Subtropical region			
Unnamed 30	31°21'38"S; 29°55'37"E	Subtropical region			
Kilroe Beach	31°21'34"S; 29°55'45"E	Subtropical region			
Mbaxeni	31°21'3"S; 29°56'19"E	Subtropical region			
Unnamed 31	31°18'55"S; 29°58'53"E	Subtropical region			
Butsha	31°18'45"S; 29°59'6"E	Subtropical region			
Kwa-Nondindwa	31°18'37"S; 29°59'22"E	Subtropical region			
Daza	31°18′20″S; 29°59′50″E	Subtropical region			
Mgwetyana	31°15'41"S; 30°02'24"E	Subtropical region			
Unnamed 32	31°15'4"S; 30°02'42"E	Subtropical region			
Unnamed 33	31°14'31"S; 30°03'08"E	Subtropical region			
Unnamed 34	31°14'26"S; 30°03'24"E	Subtropical region			
Mtholane	31°9'34"S; 30°7'37"E	Subtropical region			
Unnamed 35	31°3'52"S; 30°13'10"E	Subtropical region			
Unnamed 36	31°1'17"S; 30°14'48"E	Subtropical region			
Unnamed 37	30°55'26"S; 30°19'9"E	Subtropical region			
Unnamed 38	30°54'19"S; 30°20'13"E	Subtropical region			
Unnamed 39	30°53'47"S; 30°20'44"E	Subtropical region			
Unnamed 40 Unnamed 41	30°48'16"S; 30°24'47"E 30°48'4"S; 30°24'57"E	Subtropical region Subtropical region			
Unnamed 42	30°47'54"S; 30°25'3"E	Subtropical region Subtropical region			
Unnamed 42 Unnamed 43	30°47'38"S; 30°25'16"E	Subtropical region Subtropical region			
Unnamed 44	30°34′25″S; 30°34′37″E	Subtropical region			
Unnamed 45	30°32'43"S; 30°35'46"E	Subtropical region			
Unnamed 46	30°31'2"S; 30°37'2"E	Subtropical region			
Unnamed 47	30°26'33"S; 30°39'39"E	Subtropical region			
Unnamed 48	30°26'7"S; 30°40'2"E	Subtropical region			
Mdezingane/Mdesingane	30°25'31"S; 30°40'18"E	Subtropical region			
Unnamed 49	30°22'39"S; 30°42'4"E	Subtropical region			
Nkomba	30° 21' 10"S; 30° 43' 13"E	Subtropical region			
Unnamed 50	30°20'1"S; 30°44'3"E	Subtropical region			
Unnamed 51	30°14'36"S; 30°46'54"E	Subtropical region			
Unnamed 52	30°12'50"S; 30°47'53"E	Subtropical region			
Unnamed 53	30°5'41"S; 30°51'43"E	Subtropical region			
Unnamed 54	29°59'12"S; 30°57'48"E	Subtropical region			
Unnamed 55	29°36'33"S; 30°09'37"E	Subtropical region			
Zimbali	29°33'02"S; 31°12'25"E	Subtropical region			
Bob's Stream	29° 26' 16"S 31° 17' 41"E	Subtropical region			
Unnamed 56	29°24'38"S; 31°19'2"E	Subtropical region			
Unnamed 57	29°24'34"S; 31°19'4"E	Subtropical region			
Unnamed 58	29°24'14"S; 31°19'27"E	Subtropical region			

The estuarine classification system used in this review mainly follows that of Whitfield (1992), viz. permanently open estuaries, temporarily open/closed estuaries, estuarine lake systems, estuarine bays and river mouths. Langebaan has been added to the above estuary categories, a review of which is contained in Whitfield (2005a). That discussion came to the conclusion that the Langebaan system should be classified as an estuarine embayment and is therefore included in this analysis.

Individual systems may change from one estuarine type to another under the influence of natural events or anthropogenic influences. Human induced changes have resulted in rapid and dramatic alterations to a number of systems, e.g. Richards Bay has been transformed from an estuarine lake into two estuarine bays through harbour development. It should be noted that a water body must have a surface area exceeding 1000 ha to be considered as an estuarine lake or estuarine bay system. It should also be noted that permanently open estuaries and river mouths do sometimes close during prolonged drought periods, but that under normal seasonal river flow conditions they remain open. Increasing freshwater abstraction from perennial river systems for agricultural, domestic and industrial use will inevitably lead to changes in sediment scouring patterns and mouth dynamics, with concomitant changes in the future classification of these estuaries.

The condition of each estuary, which is based on the degree to which human activities have changed the functioning or viability of a particular system, is broadly classified as poor, fair, good or excellent. These assessments are based on the opinions of scientists from the different regions, use of Google Earth to view each estuary and its surrounding catchment, as well as information from the literature data base presented in this report. The following criteria acted as guidelines in the designation of the condition of a particular estuary:

Excellent - estuary appears to be in a near pristine condition (negligible human impact). Good - no major negative anthropogenic influences on either the estuary or catchment (low impact). Fair - noticeable degree of ecological degradation in the catchment and/or estuary (moderate impact). Poor - major ecological degradation arising from a combination of anthropogenic influences (high impact). A biogeographical analysis of the current situation is given below (Table 3).

Table 3. A subjective assessment of the condition of South African estuaries in each biogeographical region.

REGION								
ESTUARINE CONDITION	Cool Temperate		Warm Temperate		Subtropical		South Africa	
	No.	%	No.	%	No.	%	No.	%
Poor	9	35	6	5	24	19	39	14
Fair	9	35	37	29	48	38	94	34
Good	7	27	71	56	40	31	118	42
Excellent	1	4	13	10	15	12	29	10
TOTAL	26	100	127	100	127	100	280	100

A subjective assessment of estuarine condition, based on expert opinion from the Whitfield (2000) bibliography, together with a more recent Google Earth view of catchment and estuary development/degradation was used to independently compare the state of each estuary to that obtained by van Niekerk & Turpie (2012) as part of the 2011 National Biodiversity Assessment (NBA) Report. Based on the 271 estuaries for which information was available, 179 had identical scores, 91 showed a single category difference, and one estuary differed by two categories. Table 3 represents the results from the 280 estuaries that were analysed and showed that a majority of systems (52%) were in a good or excellent condition, with 48% in a poor or fair condition. This table also revealed that the estuaries in the warm temperate biogeographic region were in the best condition when compared to those in the cool temperate and subtropical regions. Although 15 estuaries from the subtropical region were assessed as being in excellent condition, all these systems were located along the Pondoland coast and not in the highly developed KwaZulu-Natal region. This latter area had 24 estuaries (19%) in poor condition, which was more than the 9 estuaries in poor condition in the cool temperate zone but that latter figure equated to 35% of the 26 systems within that zone.

The estuary information categories are, of necessity, very broad and the contents of a number of papers cover more than one category. Although published works in scientific journals and books have received the most attention, numerous reports synthesizing both published and unpublished information on South African estuaries are also given. In addition, much of the 'grey' literature which is readily accessible has been included in this report but a number of documents were excluded on the basis that this type of information is not available to either scientists or managers (e.g. unpublished honours projects). Abstracts from conferences are also excluded from the data base since these often cover preliminary findings which are published in detail at a later date.

Where an unpublished report or progress report duplicates information provided by the same author in a published article, the former document is excluded from this analysis. Likewise, if preliminary reports are followed by final reports which include the information given previously, then only the final document is indexed. Taxonomic papers dealing with the descriptions of species have not been included in this database. Selected references from both the marine and freshwater environment have been included where they contain considerable information directly relevant to estuaries or typical estuarine organisms. It is important to note that references listed in the section "General Estuarine References" are not repeated under the individual estuary headings. In a number of instances we have provided alternative isiXhosa and isiZulu spelling for the earlier accepted spelling and pronunciation of many estuaries in the Eastern Cape and KwaZulu-Natal.

Information availability on each estuary is categorized as nil, poor, moderate, good or excellent. Systems with 1-9 references were classified as poor, 10-19 as moderate, 20-39 as good, and 40+ as excellent. A preliminary analysis of the estuarine information database in the different biogeographic regions is shown in Table 4. Indications are that the status of information on 79% of South African estuaries was classified as nil or poor, with 10% having moderate information and 11% having good or excellent information. One third of the poor returns are from the former Transkei region of the Eastern Cape, where 82 out of 87 estuaries have little or no published information. A similar situation pertains to the former Ciskei, where 10 of the 14 estuaries have limited available information.

Table 4. Synthesis of available information categories from individual estuaries in each biogeographical region.

REGION								
ESTUARINE INFORMATION	Cool Te	mperate	nperate Warm Temperate		Subtropical		South Africa	
	No.	%	No.	%	No.	%	No.	%
Nil	-	-	13	10	8	6	21	8
Poor	16	61	87	69	97	77	200	71
Moderate	3	12	14	11	12	9	29	10
Good	5	19	4	3	7	6	16	6
Excellent	2	8	9	7	3	2	14	5
TOTAL	26	100	127	100	127	100	280	100

A long-term analysis of the number of references per decade over the past century revealed several interesting trends. From a low base in the 1950s and 1960s virtually all outputs went from strength to strength until the beginning of the 1990s, after which they went into decline (Figure 2). The reason for the decline in virtually all the analysed categories after 1991 appears to be directly related to the decline in highly productive researchers in the subsequent decades (Figure 3). Although the 'brain drain' and retirement factors may be partially responsible for the above decline, the exact reasons for this trend are unknown.

Overall, there appear to be similar outputs in terms of references from each of the major regions along the South African coast. This is particularly the case for physical and chemical studies (Figure 4). However, as far as biological and ecological studies are concerned, outputs are considerably higher in the Eastern Cape Province when compared to the Western and Northern Cape.

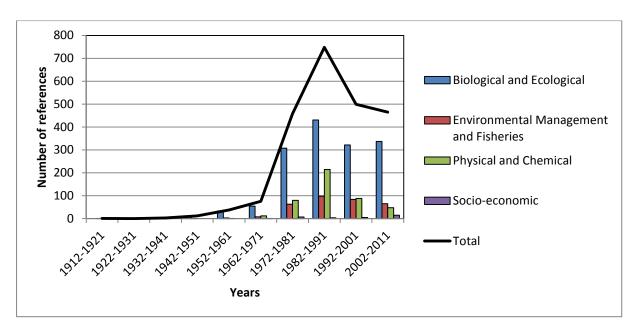


Figure 2. A decadal analysis of the number of references in different categories over the past century. The total number of publications in each decade is also shown.

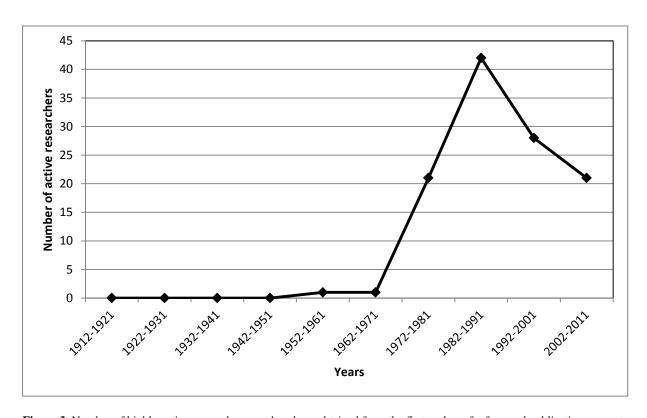


Figure 3. Number of highly active researchers per decade as obtained from the first author of referenced publications, reports and thesis. To qualify as an active researcher in a particular decade, a minimum of five senior authored outputs had to be produced by that individual in the decade.

A total of 249 Masters and PhD theses on South African estuaries have been produced, with the overwhelming majority (173) covering biological and ecological topics (Figure 5). This was followed by the physico-chemical category with 51 theses, and environmental management and fisheries with 19 theses. Only six theses over the past century had a primary focus on socio-economic issues.

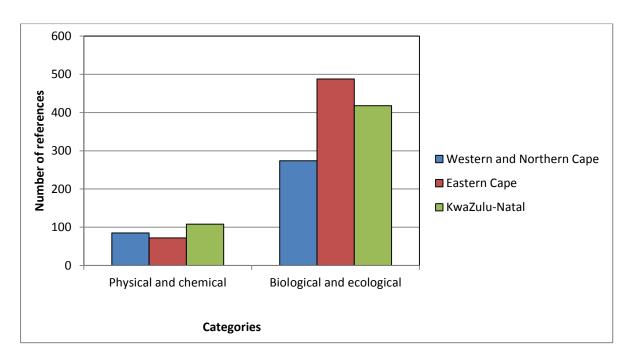


Figure 4. Diagram illustrating the number of estuarine references in two different categories from three major regions along the South African coast.

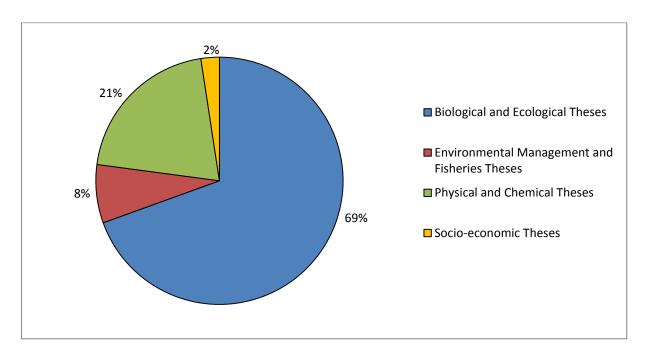


Figure 5. Diagram illustrating the composition of theses involving studies on South African estuaries based on four major themes.

The graduation of Masters and Doctoral students in South African estuarine studies was dominated by four coastal universities (Figure 6), namely Nelson Mandela Metropolitan University (36%), University of KwaZulu-Natal (28%), Rhodes University (13%) and the University of Cape Town (12%). Together these universities accounted for 89% of all degrees awarded in the estuarine research field, with the remaining 12 universities responsible for 11% of graduates within this field. The reasons why the four coastal universities have dominated the supervision of postgraduate students is linked to the location of the universities, their infrastructure and funding resources, but perhaps most of all, the research interests of lecturing staff at these institutions. Certain staff at these universities have been responsible for training a large number of students during their careers and in many cases were succeeded by lecturers with similar interests to their own, thus continuing the tradition of

estuarine research at that particular university. In other cases, collaboration within and between universities and research institutes created teams of researchers who worked together on estuarine programmes to the benefit of both the science and students at these institutions.

The presence of research institutes such as the Institute for Coastal Research at the University of Port Elizabeth, the South African Institute for Aquatic Biodiversity associated with Rhodes University, and the Oceanographic Research Institute associated with the University of KwaZulu-Natal, also contributed to the relative strengths of estuarine research at these universities, when compared to others where such collaborative links were absent. The importance of a university's location in determining whether estuarine studies are a feature of these institutions or not can be gauged from the minimal student contribution to estuarine research by the large University of the Witwatersrand and Pretoria University. Conversely, the Walter Sisulu University is located relatively close to a large number of important estuaries in the Eastern Cape but has not fully utilized the training opportunities provided by these systems. The reasons for this mismatch can be traced back to the historically disadvantaged nature of this university and the pressures on graduating students to seek employment once a Bachelor's degree has been obtained.

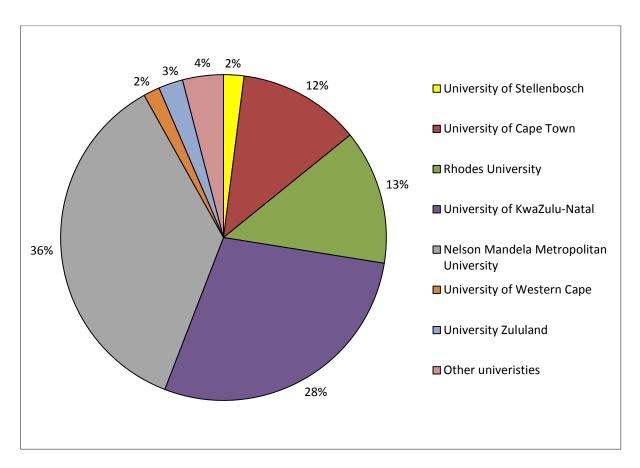


Figure 6. Diagram illustrating the graduation of Masters and Doctoral students in South African estuarine studies at various universities.

A temporal breakdown of the relative contributions by the different universities towards the production of Masters and Doctoral theses over time is shown in Figure 7. The important role of Nelson Mandela Metropolitan University in the training of postgraduate students in estuarine work from the 1970s to the present is most apparent. Similarly, Rhodes University and the University of KwaZulu-Natal have made important contributions over the same period, although the latter university seems to have faltered during the 1990s before increasing its outputs following the turn of the century. Again, these trends can be traced back to the changing staff composition in various departments at this university.

There appears to be a strong disjuncture between the peak in thesis production during the period 2002-2011(Figure 7) and the continued overall decline in published papers and reports in various disciplines during the same period (Figure 2). The reasons for this mismatch are obscure but may be related to a change in

emphasis by lecturers and scientists towards the training new Masters and Doctoral students, together with a reduced focus on the publication of results from these theses. This does, however, run counter to the pressures on supervisors to generate publications for their universities and institutes for subsidy and NRF rating purposes, although it is also true that government subsidies for postgraduate students graduating with these higher degrees has also increased markedly within the last decade. Another reason for the decline in published documents during the past two decades could be the curtailment of report outputs during this period. For example, a number of substantial Department of Environmental Affairs estuarine contracts with the CSIR came to an end during the 1980s and led to a major drop in outputs from this source during the 1990s and onwards (Figure 8).

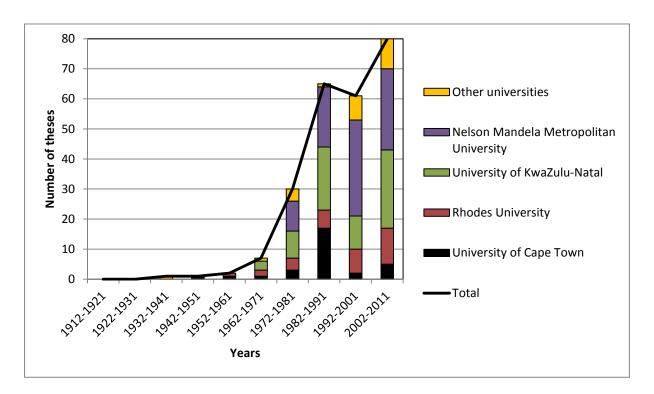


Figure 7. Decadal diagram illustrating the production of Masters and Doctoral theses by students conducting South African estuarine studies at various universities.

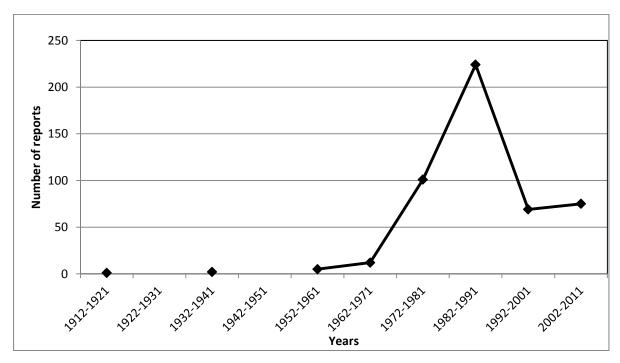


Figure 8. Number of estuarine reports produced per decade between 1912 and 2011.

COOL TEMPERATE ESTUARIES

ORANGE ESTUARY

LOCALITY: 28°38'01"S; 16°27'28"E REGION: Cool temperate

CLASSIFICATION: River mouth INFORMATION: Good

CONDITION: Fair (Remarks: Reduced riverine input will lead to increased mouth closure in the future)

HEALTH (NBA ASSESSMENT): Green (Fair)

AVAILABLE LITERATURE

- (a) PHYSICAL/CHEMICAL: Morant & O'Callaghan (1990), Swart et al. (1988), Swart et al. (1990), van Heerden (1986)
- (b) BIOLOGICAL/ECOLOGICAL: Bornman (2002), Bornman et al. (2004), Brown (1958), Grindley (1959), Harrison (1997a), Shaw (2007), Shaw et al. (2008), Seaman & van As (1998), Williams (1986)
- (c) SYNTHESES/REVIEWS: Day (1981h)
- (d) REPORTS/DOCUMENTS: Anderson (2006), Council for Scientific and Industrial Research (1985a), Cowan (1995), Department of Water Affairs and Forestry (2003a), Harrison et al. (1994a), Harrison et al. (1994b), Prins (1990), Prins (2002), van der Merwe (1988a), van der Merwe (1988b)

OLIFANTS ESTUARY

LOCALITY: 31°42'03"S; 18°11'19"E REGION: Cool temperate

CLASSIFICATION: Permanently open estuary INFORMATION: Moderate

CONDITION: Fair (Remarks: Estuary in good condition but major agricultural developments in catchment)

HEALTH (NBA ASSESSMENT): Green (Fair)

- (a) PHYSICAL/CHEMICAL:
- (b) BIOLOGICAL/ECOLOGICAL: Bornman (2002), Bornman & Adams (2010), Bornman et al. (2002), Bornman et al. (2003), Harrison (1998a), Montoya-Maya & Strydom (2009a), Montoya-Maya & Strydom (2009b)
- (c) SYNTHESES/REVIEWS: Coetzee et al. (1997), Day (1981h), Morant (1984)
- (d) REPORTS/DOCUMENTS: Council for Scientific and Industrial Research (1990a), Harrison et al. (1994a), Harrison et al. (1994b), Slinger (1990), van der Merwe (1988b)

VERLORENVLEI ESTUARY

LOCALITY: 32°18' 57"S; 18°19' 59"E REGION: Cool temperate

CLASSIFICATION: Estuarine lake INFORMATION: Poor

CONDITION: Poor (Remarks: Human impacts on freshwater supply high and reduced marine connectivity)

HEALTH (NBA ASSESSMENT): Green (Fair)

AVAILABLE LITERATURE

(a) PHYSICAL/CHEMICAL: Fromme (1985a)

(b) BIOLOGICAL/ECOLOGICAL: Baxter & Davies (1994)

(c) SYNTHESES/REVIEWS:

(d) REPORTS/DOCUMENTS: Cooper (1976), Council for Scientific and Industrial Research (2009), Fromme (1985a), Lane (1980), Parkington (1980), Robertson (1980), Sinclair et al. (1986)

GROOT BERG ESTUARY

LOCALITY: 32°46′10"S; 18°08′44"E REGION: Cool temperate

CLASSIFICATION: Permanently open estuary INFORMATION: Good

CONDITION: Fair (Remarks: Human impacts on freshwater supply likely to increase dramatically)

HEALTH (NBA ASSESSMENT): Green (Fair)

- (a) PHYSICAL/CHEMICAL: Schumann (2009), Schumann & Brink (2009), Slinger & Taljaard (1994)
- (b) BIOLOGICAL/ECOLOGICAL: Bennett (1994), Clarke et al. (2009), Harrison (1997a), Kalejta (1991), Kalejta (1992a), Kalejta (1992b), Kalejta (1993a), Kalejta (1993b), Kalejta & Hockey (1991), Kalejta & Hockey (1994), Montoya-Maya & Strydom (2009a), Montoya-Maya & Strydom (2009b), Snow & Bate (2009), Velásquez & Hockey (1992), Velásquez et al. (1990), Velásquez et al. (1991), Wooldridge & Deyzel (2009a), Wooldridge & Deyzel (2009b)
- (c) SYNTHESES/REVIEWS: Day (1981h)
- (d) REPORTS/DOCUMENTS: Clark (2007), Davies & Day (1995), Harrison et al. (1994a), Harrison et al. (1994b), Heydorn & Morant (undated 3), Slinger et al. (1998), van der Merwe (1988b), van Wyk (1983)

LANGEBAAN EMBAYMENT

LOCALITY: 33°5′ 106"S; 18°1′ 42"E REGION: Cool temperate

CLASSIFICATION: Estuarine embayment INFORMATION: Excellent

CONDITION: Good (Remarks: Much of the embayment and associated shoreline is in a protected national park)

HEALTH (NBA ASSESSMENT): Green (Fair)

AVAILABLE LITERATURE

(a) PHYSICAL/CHEMICAL: Atkinson et al. (2006), Birch (1976), Day (1959), Flemming (1977b), Fourie (1976), Tibbles & Rawlings (1994), Tibbles et al. (1994), Watling & Watling (1974), Willis et al. (1977)

- (b) BIOLOGICAL/ECOLOGICAL: Acuna et al. (2004), Allanson & Fearon (2012), Atkinson et al. (2006), Attwood et al. (2007), Boucher & Jarman (1977), Brown (1958), Christie & Moldan (1977), Clark (1997), Compton (2001), Cooper et al. (1976), Day (1959), Fairhurst et al. (2007), Fielding et al. (1988), Flemming (1977b), Fourie (1976), Franceschini et al. (2005), Giffen (2009), Grindley (1977), Hanekom & Nel (2002), Harebottle & Underhill (2006), Harris et al. (1988), Henry (1977), Hey (1977a), Hey (1977b), Hutchings & Lamberth (2002), Kalejta (1994), Kerwath et al. (2009), Liversidge et al. (1958), Mazure & Branch (1979), Pillay et al. (2010), Pringle & Cooper (1975), Puttick (1977), Puttick (1978), Puttick (1980), Robinson & Griffiths (2002), Robertson (1981), Robinson et al. (2007), Rothman et al. (2009), Rotmann (1990), Schils et al. (2001), Schils et al. (2005), Shannon & Stander (1977), Siebert & Branch (2005b), Summers & Kalejta-Summers (1996), Tunley et al. (2009), Underhill (1987a), Underhill (1987b), Wynberg & Branch (1991)
- (c) SYNTHESES/REVIEWS: Fuggle (1977), Whitfield (2005c)
- (d) REPORTS/DOCUMENTS:

RIETVLEI/DIEP ESTUARY

LOCALITY: 33°53'25"S; 18°29'00"E REGION: Cool temperate

CLASSIFICATION: Temporarily open/closed estuary INFORMATION: Moderate

CONDITION: Poor (Remarks: Encroaching urbanization and canalization has altered this system)

HEALTH (NBA ASSESSMENT): Brown (Poor)

- (a) PHYSICAL/CHEMICAL: Hughes et al. (1993)
- (b) BIOLOGICAL/ECOLOGICAL: Harrison (1997b), Montoya-Maya & Strydom (2009a), Montoya-Maya & Strydom (2009b), Scott (1954)
- (c) SYNTHESES/REVIEWS: Day (1981h), Millard & Scott (1954),
- (d) REPORTS/DOCUMENTS: Barwell (1989), Beaumont & Heydenrych (1980), Harrison et al. (1994a), Harrison et al. (1994b), Peak Practice (2008a), Peak Practice (2008b), van der Merwe (1988b), Yeld (1994)

SOUT ESTUARY (WEST)

LOCALITY: 33°54'28"S; 18°28'22"E REGION: Cool temperate

CLASSIFICATION: Canalized estuary INFORMATION: Poor

CONDITION: Poor (Remarks: Urbanization and canalization of the estuary has largely destroyed this system)

HEALTH (NBA ASSESSMENT): Brown (Poor)

AVAILABLE LITERATURE

(a) PHYSICAL/CHEMICAL: Orren et al. (1981)

(b) BIOLOGICAL/ECOLOGICAL: Harrison (1997b)

(c) SYNTHESES/REVIEWS: Day (1981h)

(d) REPORTS/DOCUMENTS: Harrison et al. (1994a), Harrison et al. (1994b)

HOUTBAAI ESTUARY

LOCALITY: 34°02'44"S; 18°21'20"E REGION: Cool temperate

CLASSIFICATION: River mouth INFORMATION: Poor

CONDITION: Poor (Remarks: Intensive urban development in the catchment)

HEALTH (NBA ASSESSMENT): Brown (Poor)

- (a) PHYSICAL/CHEMICAL:
- (b) BIOLOGICAL/ECOLOGICAL:
- (c) SYNTHESES/REVIEWS: Coetzee et al. (1996), Grindley (1988)
- (d) REPORTS/DOCUMENTS: Fromme (1985b), Harrison et al. (1994a), Harrison et al. (1994b)

WILDEVOËLVLEI ESTUARY

LOCALITY: 34°07'40"S; 18°20'43"E REGION: Cool temperate

CLASSIFICATION: Temporarily open/closed estuary INFORMATION: Poor

CONDITION: Poor (Remarks: Discharge of treated effluent and urban developments affecting connectivity)

HEALTH (NBA ASSESSMENT): Green (Fair)

AVAILABLE LITERATURE

(a) PHYSICAL/CHEMICAL:

(b) BIOLOGICAL/ECOLOGICAL: Harrison (1997b)

(c) SYNTHESES/REVIEWS: Coetzee et al. (1996)

(d) REPORTS/DOCUMENTS: Harrison et al. (1994a), Harrison et al. (1994b), Heinecken (1985)

BOKRAMSPRUIT ESTUARY

LOCALITY: 34°08'00"S; 18°20'02"E REGION: Cool temperate

CLASSIFICATION: Temporarily open/closed estuary INFORMATION: Poor

CONDITION: Fair (Remarks: Stormwater input from township development)

HEALTH (NBA ASSESSMENT): Green (Fair)

AVAILABLE LITERATURE

(a) PHYSICAL/CHEMICAL:

(b) BIOLOGICAL/ECOLOGICAL: Harrison (1997b)

(c) SYNTHESES/REVIEWS:

(d) REPORTS/DOCUMENTS: Harrison et al. (1994a), Harrison et al. (1994b)

SCHUSTER ESTUARY

LOCALITY: 34°12'07"S; 18°22'20"E REGION: Cool temperate

CLASSIFICATION: Temporarily open/closed estuary INFORMATION: Poor

CONDITION: Good

HEALTH (NBA ASSESSMENT): Dark blue (Excellent)

AVAILABLE LITERATURE

(a) PHYSICAL/CHEMICAL:

(b) BIOLOGICAL/ECOLOGICAL: Harrison (1997b)

(c) SYNTHESES/REVIEWS:

(d) REPORTS/DOCUMENTS: Harrison et al. (1994a), Harrison et al. (1994b)

KROM ESTUARY

LOCALITY: 34°13'52"S; 18°22'47"E REGION: Cool temperate

CLASSIFICATION: Temporarily open/closed estuary INFORMATION: Poor

CONDITION: Excellent (Remarks: Part of the Cape of Good Hope Nature Reserve)

HEALTH (NBA ASSESSMENT): Dark blue (Excellent)

AVAILABLE LITERATURE

(a) PHYSICAL/CHEMICAL:

(b) BIOLOGICAL/ECOLOGICAL: Harrison (1997b)

(c) SYNTHESES/REVIEWS:

(d) REPORTS/DOCUMENTS: Harrison et al. (1994a), Harrison et al. (1994b)

SILVERMINE/SILWERMYN ESTUARY

LOCALITY: 34°07'58"S; 18°26'20"E REGION: Cool temperate

CLASSIFICATION: Temporarily open/closed estuary INFORMATION: Poor

CONDITION: Fair (Remarks: Could be considered for rehabilitation)

HEALTH (NBA ASSESSMENT: Green (Fair)

AVAILABLE LITERATURE

(a) PHYSICAL/CHEMICAL:

(b) BIOLOGICAL/ECOLOGICAL: Harrison (1998)

(c) SYNTHESES/REVIEWS: Coetzee et al. (1996), Heinecken (1982b)

(d) REPORTS/DOCUMENTS: Harrison et al. (1994a), Harrison et al. (1994b)

ZANDVLEI/SAND ESTUARY

LOCALITY: 34°06'21"S; 18°28'36"E REGION: Cool temperate

CLASSIFICATION: Temporarily open/closed estuary INFORMATION: Good

CONDITION: Fair (Remarks: High intensity residential development and industrial activity in catchment)

HEALTH (NBA ASSESSMENT): Green (Fair)

- (a) PHYSICAL/CHEMICAL: Harding (1993), Harding (1994)
- (b) BIOLOGICAL/ECOLOGICAL: Begg (1976), Byren & Davies (1986), Clark et al. (1994), Davies & Stewart (1984), Davies et al. (1989), Gaigher & Thorne (1979), Harrison (1998), Stewart & Davies (1986)
- (c) SYNTHESES/REVIEWS: Day (1981h), Morant & Grindley (1982), Quick & Harding (1994
- (d) REPORTS/DOCUMENTS: Begg (1981a), Benkenstein (1981), Benkenstein (1982), Davies (1982a), Harrison et al. (1994a), Harrison et al. (1994b)

ZEEKOEI ESTUARY

LOCALITY: 34°5′ 54"S; 18°30′17"E REGION: Cool temperate

CLASSIFICATION: Temporarily open/closed estuary INFORMATION: Good

CONDITION: Poor (Remarks: Sewage works have major influence on the functioning of this system)

HEALTH (NBA ASSESSMENT): Brown (Poor)

AVAILABLE LITERATURE

- (a) PHYSICAL/CHEMICAL: Brown et al. (1991), Das et al. (2007), Das et al. (2008a), Das et al. (2008b), Das et al. (2008c), Das et al. (2009b), Harding (1993), Quick & Johansson (1992)
- (b) BIOLOGICAL/ECOLOGICAL: Combrink (1994), Das et al. (2009a), Harding (1992a), Harding (1997), Harding & Quick (1992), Harding & Wright (1999), Matthews et al. (2010), Matthews et al. (2012), Schoonbee (1962)
- (c) SYNTHESES/REVIEWS: Beynon (1971)
- (d) REPORTS/DOCUMENTS: Bickerton (1982b), Cape Town City Council (1990), Civil Engineering Contractor (1982), Curtin et al. (1975), Davies (1983), Dick (1990), Hamman et al. (1977), Harding (1990a), Harding (1990b), Harding (1990c), Harding (1990d), King (1973), Purves (2010), Rudnick (1986), Sheel (1976), Skibbe (1991), van Wyk (1970)

EERSTE ESTUARY

LOCALITY: 34°04'51"S; 18°45'51"E REGION: Cool temperate

CLASSIFICATION: Temporarily open/closed estuary INFORMATION: Poor

CONDITION: Poor (Remarks: Pollution control by sewage works needs to be improved)

HEALTH (NBA ASSESSMENT): Brown (Poor)

- (a) PHYSICAL/CHEMICAL: Petersen (2002)
- (b) BIOLOGICAL/ECOLOGICAL: Clark et al. (1994), Harrison (1998)
- (c) SYNTHESES/REVIEWS: Grindley (1982), Wiseman & Sowman (1992)
- (d) REPORTS/DOCUMENTS: Bartlett & Henning (1982), Harrison et al. (1994a), Harrison et al. (1994b)

LOURENS ESTUARY

LOCALITY: 34°05'58"S; 18°48'40"E REGION: Cool temperate

CLASSIFICATION: Temporarily open/closed estuary INFORMATION: Poor

CONDITION: Poor (Remarks: System could be considered for rehabilitation)

HEALTH (NBA ASSESSMENT): Green (Fair)

AVAILABLE LITERATURE

- (a) PHYSICAL/CHEMICAL:
- (b) BIOLOGICAL/ECOLOGICAL: Harrison (1998)
- (c) SYNTHESES/REVIEWS: Cliff & Grindley (1982), Coetzee et al. (1996), Montoya-Maya & Strydom (2009a), Montoya-Maya & Strydom (2009b)
- (d) REPORTS/DOCUMENTS: Cliff (1983), Harrison et al. (1994a), Harrison et al. (1994b)

SIR LOWRY'S PASS ESTUARY

LOCALITY: 34°09'20"S; 18°51'57"E REGION: Cool temperate

CLASSIFICATION: Temporarily open/closed estuary INFORMATION: Poor

CONDITION: Poor (Remarks: Water quality needs to be improved to facilitate recreational use)

HEALTH (NBA ASSESSMENT): Brown (Poor)

- (a) PHYSICAL/CHEMICAL:
- (b) BIOLOGICAL/ECOLOGICAL: Harrison (1998)
- (c) SYNTHESES/REVIEWS: Coetzee et al. (1996), Heinecken et al. (1982)
- (d) REPORTS/DOCUMENTS: Harrison et al. (1994a), Harrison et al. (1994b)

STEENBRAS ESTUARY

LOCALITY: 34°11'41"S; 18°49'11"E REGION: Cool temperate

CLASSIFICATION: Permanently open estuary INFORMATION: Poor

CONDITION: Good (Remarks: Has the characteristics of a small fjord rather than a typical estuary)

HEALTH (NBA ASSESSMENT): Blue (Good)

AVAILABLE LITERATURE

(a) PHYSICAL/CHEMICAL:

(b) BIOLOGICAL/ECOLOGICAL: Harrison (1998)

(c) SYNTHESES/REVIEWS: Heinecken et al. (1982)

(d) REPORTS/DOCUMENTS: Harrison et al. (1994a), Harrison et al. (1994b)

ROOIELS ESTUARY

LOCALITY: 34°17'50"S; 18°49'12"E REGION: Cool temperate

CLASSIFICATION: Temporarily open/closed estuary INFORMATION: Poor

CONDITION: Good (Remarks: Within the proposed Rooiels/Betty's Bay nature area)

HEALTH (NBA ASSESSMENT): Blue (Good)

- (a) PHYSICAL/CHEMICAL:
- (b) BIOLOGICAL/ECOLOGICAL: Harrison (1998)
- (c) SYNTHESES/REVIEWS: Coetzee et al. (1996), Heinecken (1982a)
- (d) REPORTS/DOCUMENTS: Harrison et al. (1994a), Harrison et al. (1994b)

BUFFELS ESTUARY (EAST)

LOCALITY: 34°20'21"S; 18°49'52"E REGION: Cool temperate

CLASSIFICATION: Temporarily open/closed estuary INFORMATION: Poor

CONDITION: Good (Remarks: Within the proposed Rooiels/Betty's Bay nature area)

HEALTH (NBA ASSESSMENT): Blue (Good)

AVAILABLE LITERATURE

(a) PHYSICAL/CHEMICAL:

(b) BIOLOGICAL/ECOLOGICAL: Harrison (1998)

(c) SYNTHESES/REVIEWS: Coetzee et al. (1996), Heinecken et al. (1982)

(d) REPORTS/DOCUMENTS: Harrison et al. (1994a), Harrison et al. (1994b), Heinecken (1981b)

PALMIET ESTUARY

LOCALITY: 34°20'37"S; 18°59'45"E REGION: Cool temperate

CLASSIFICATION: Permanently open estuary INFORMATION: Good

CONDITION: Good (Remarks: Estuary mouth closure more likely due to increase in catchment dams)

HEALTH (NBA ASSESSMENT): Green (Fair)

- (a) PHYSICAL/CHEMICAL: Byren & Davies (1989), Largier (1986), Largier & Taljaard (1991), Largier et al. (1991), Slinger & Largier (1990), Taljaard (1987), Taljaard et al. (1986), Taljaard & Largier (1989)
- (b) BIOLOGICAL/ECOLOGICAL: Bennett (1989a), Bennett (1989b), Branch & Day (1984), Coetzee (1991), Harrison (1999a)
- (c) SYNTHESES/REVIEWS: Clarke (1989)
- (d) REPORTS/DOCUMENTS: Barwell (1988a), Byren (1984), Council for Scientific and Industrial Research (1980), Harrison et al. (1995a), Harrison et al. (1995b), Nel (1980), Rothmann (1992), Taljaard (1987), van der Merwe (1988b)

BOT/KLEINMOND ESTUARINE SYSTEM

LOCALITY: 34°22'06"S; 19°05'56"E REGION: Cool temperate

CLASSIFICATION: Estuarine lake system INFORMATION: Excellent

CONDITION: Fair (Remarks: Mouth manipulation a major issue in the management of this system)

HEALTH (NBA ASSESSMENT): Green (Fair)

AVAILABLE LITERATURE

(a) PHYSICAL/CHEMICAL: Bally & McQuaid (1985), Fromme (1985c), Rogers (1985), van Foreest (1985), van Heerden (1985), Willis (1985)

- (b) BIOLOGICAL/ECOLOGICAL: Bally et al. (1985), Bennett (1985), Bennett (1989a), Bennett (1989b), Bennett & Branch (1990), Bennett et al. (1985), De Decker (1987), De Decker & Bally (1985), De Decker & Bennett (1985), Harrison (1999a), Heÿl & Currie (1985), Montoya-Maya & Strydom (2009a), Montoya-Maya & Strydom (2009b), O'Callaghan (1994b), Roberts (1985), Roberts et al. (1985a), Roberts et al. (1985b), Stewart & Bally (1985)
- (c) SYNTHESES/REVIEWS: Bally (1985), Bally (1987), Branch et al. (1985), Claassen (1985), Coetzee (1985), Koop (1982), Koop et al. (1983)
- (d) REPORTS/DOCUMENTS: Bally & Branch (1986), Barwell (1988b), De Decker (1986), Fromme (1986c), Harrison et al. (1995a), Harrison et al. (1995b), iRAP Consulting (2009a), iRAP Consulting (2009b)

ONRUS ESTUARY

LOCALITY: 34°25'07"S; 19°10'47"E REGION: Cool temperate

CLASSIFICATION: Temporarily open/closed estuary INFORMATION: Poor

CONDITION: Fair (Remarks: Siltation and reed encroachment but suitable for rehabilitation)

HEALTH (NBA ASSESSMENT): Brown (Poor)

- (a) PHYSICAL/CHEMICAL:
- (b) BIOLOGICAL/ECOLOGICAL: Harrison (1999a)
- (c) SYNTHESES/REVIEWS: Coetzee et al. (1996), Heinecken & Damstra (1983)
- (d) REPORTS/DOCUMENTS: Damstra (1980), Harrison et al. (1995a), Harrison et al. (1995b)

KLEIN ESTUARY

LOCALITY: 34°25'24"S; 19°18'13"E REGION: Cool temperate

CLASSIFICATION: Estuarine lake system INFORMATION: Moderate

CONDITION: Fair (Remarks: Farming in catchment and on the floodplain)

HEALTH (NBA ASSESSMENT): Green (Fair)

AVAILABLE LITERATURE

- (a) PHYSICAL/CHEMICAL: Barwell (1987), Coetzee & Pool (1986), du Preez & Hosking (2010), Waldron (1986)
- (b) BIOLOGICAL/ECOLOGICAL: Harrison (1999a), Montoya-Maya & Strydom (2009a), Montoya-Maya & Strydom (2009b), Scott et al. (1952), Talbot (1955)
- (c) SYNTHESES/REVIEWS: De Decker (1989), Day (1981h)
- (d) REPORTS/DOCUMENTS: Council for Scientific and Industrial Research (1988a), Harrison et al. (1995a), Harrison et al. (1995b), iRAP Consulting (2008), King et al. (1989), van der Merwe (1988b)

UILKRAALS ESTUARY

LOCALITY: 34°36'23"S; 19°24'33"E REGION: Cool temperate

CLASSIFICATION: Permanently open estuary INFORMATION: Poor

CONDITION: Good (Remarks: Catchment natural but bridge and embankment constrict river and tidal flow)

HEALTH (NBA ASSESSMENT): Green (Fair)

- (a) PHYSICAL/CHEMICAL:
- (b) BIOLOGICAL/ECOLOGICAL: Gaigher (1984), Morant (1987), Harrison (1999a)
- (c) SYNTHESES/REVIEWS: Coetzee et al. (1996), Heydorn & Bickerton (1982)
- (d) REPORTS/DOCUMENTS: Crowther (1988a), Harrison et al. (1995a), Harrison et al. (1995b)

WARM TEMPERATE ESTUARIES

RATEL ESTUARY

LOCALITY: 34°46'13"S; 19°44'47"E REGION: Warm temperate

CLASSIFICATION: Temporarily open/closed estuary INFORMATION: Poor

CONDITION: Good (Remarks: Within a private coastal nature reserve but mouth has been diverted)

HEALTH (NBA ASSESSMENT): Green (Fair)

AVAILABLE LITERATURE

(a) PHYSICAL/CHEMICAL:

(b) BIOLOGICAL/ECOLOGICAL: Harrison (1999a)

(c) SYNTHESES/REVIEWS:

(d) REPORTS/DOCUMENTS: Harrison et al. (1995a), Harrison et al. (1995b)

HEUNINGNES ESTUARY

LOCALITY: 34°42'50"S; 20°07'13"E REGION: Warm temperate

CLASSIFICATION: Permanently open estuary INFORMATION: Moderate

CONDITION: Fair (Remarks: Under natural conditions the mouth of this estuary used to close)

HEALTH (NBA ASSESSMENT): Green (Fair)

- (a) PHYSICAL/CHEMICAL:
- (b) BIOLOGICAL/ECOLOGICAL: Barham (1979), Harrison (1999b)
- (c) SYNTHESES/REVIEWS: Bickerton (1984), Coetzee et al. (1996), Day (1981h), Montoya-Maya & Strydom (2009a), Montoya-Maya & Strydom (2009b)
- (d) REPORTS/DOCUMENTS: Cowan (1995), Harrison et al. (1995a), Harrison et al. (1995b), Hill and Associates Environmental Management Consultants (2008)

KLIPDRIFSFONTEIN ESTUARY

LOCALITY: 34°27'05"S; 20°43'53"E REGION: Warm temperate

CLASSIFICATION: Temporarily open/closed estuary INFORMATION: Poor

CONDITION: Excellent (Remarks: State owned property)

HEALTH (NBA ASSESSMENT): Dark blue (Excellent)

AVAILABLE LITERATURE

(a) PHYSICAL/CHEMICAL:

(b) BIOLOGICAL/ECOLOGICAL: Harrison (1999b)

(c) SYNTHESES/REVIEWS:

(d) REPORTS/DOCUMENTS: Harrison et al. (1995a), Harrison et al. (1995b)

BREË/BREEDE ESTUARY

LOCALITY: 34°24'26"S; 20°50'53"E REGION: Warm temperate

CLASSIFICATION: Permanently open estuary INFORMATION: Moderate

CONDITION: Fair (Remarks: Riverine input declining due to irrigation demands in the catchment)

HEALTH (NBA ASSESSMENT): Blue (Good)

- (a) PHYSICAL/CHEMICAL:
- (b) BIOLOGICAL/ECOLOGICAL: Coetzee & Pool (1991), Harrison (1999b), McCord & Lamberth (2009), Montoya-Maya & Strydom (2009a), Montoya-Maya & Strydom (2009b), Ratte (1982),
- (c) SYNTHESES/REVIEWS: Carter (1983), Coetzee et al. (1997), Day (1981h)
- (d) REPORTS/DOCUMENTS: Bohlweki SSI Environmental (2008a), Bohlweki SSI Environmental (2008b), de Villiers (1988), Department of Water Affairs and Forestry (2003b), Department of Water Affairs and Forestry (2003c), Harrison et al. (1995a), Harrison et al. (1995b)

DUIWENHOKS ESTUARY

LOCALITY: 34°21'53"S; 21°00'05"S REGION: Warm temperate

CLASSIFICATION: Permanently open estuary INFORMATION: Poor

CONDITION: Good (Remarks: Freshwater supply to the estuary is being progressively curtailed)

HEALTH (NBA ASSESSMENT): Blue (Good)

AVAILABLE LITERATURE

(a) PHYSICAL/CHEMICAL:

(b) BIOLOGICAL/ECOLOGICAL: Harrison (1999b)

(c) SYNTHESES/REVIEWS: Carter & Brownlie (1990), Coetzee et al. (1997)

(d) REPORTS/DOCUMENTS: Fromme (1989), Harrison et al. (1995a), Harrison et al. (1995b)

GOUKOU/KAFFERKUILS ESTUARY

LOCALITY: 34°22'38"S; 21°25'22"E REGION: Warm temperate

CLASSIFICATION: Permanently open estuary INFORMATION: Moderate

CONDITION: Fair (Remarks: Freshwater supply to the estuary is being progressively curtailed)

HEALTH (NBA ASSESSMENT): Green (Fair)

- (a) PHYSICAL/CHEMICAL:
- (b) BIOLOGICAL/ECOLOGICAL: Harrison (1999b), Montoya-Maya & Strydom (2009a), Montoya-Maya & Strydom (2009b)
- (c) SYNTHESES/REVIEWS: Carter & Brownlie (1990), Coetzee et al. (1997)
- (d) REPORTS/DOCUMENTS: Fromme (1989), Harrison et al. (1995a), Harrison et al. (1995b), Sowman (1988)

GOURITS ESTUARY

LOCALITY: 34°20'37"S; 21°53'16"E REGION: Warm temperate

CLASSIFICATION: Permanently open estuary INFORMATION: Poor

CONDITION: Fair (Remarks: Freshwater supply to the estuary is being progressively curtailed)

HEALTH (NBA ASSESSMENT): Green (Fair)

AVAILABLE LITERATURE

(a) PHYSICAL/CHEMICAL:

(b) BIOLOGICAL/ECOLOGICAL: Harrison (1999b)

(c) SYNTHESES/REVIEWS: Coetzee et al. (1997), Day (1981h), Heydorn (1989)

 $(d)\ REPORTS/DOCUMENTS:\ Enviro-Fish\ Africa\ (Pty)\ Ltd\ (2008a),\ Harrison\ et\ al.\ (1995a),\ Harrison\ et\ al.$

(1995b)

BLINDE ESTUARY

LOCALITY: 34°12'34"S; 22°00'47"E REGION: Warm temperate

CLASSIFICATION: Temporarily open/closed estuary INFORMATION: Poor

CONDITION: Good (Remarks: Dense stands of exotic vegetation surround the estuary)

HEALTH (NBA ASSESSMENT): Blue (Good)

- (a) PHYSICAL/CHEMICAL:
- (b) BIOLOGICAL/ECOLOGICAL: Harrison (1999b)
- (c) SYNTHESES/REVIEWS:
- (d) REPORTS/DOCUMENTS: Harrison et al. (1995a), Harrison et al. (1995b)

TWEEKUILEN ESTUARY

LOCALITY: 34°9'5"S; 22°6'42"E REGION: Warm temperate

CLASSIFICATION: Temporarily open/closed estuary INFORMATION: Nil

CONDITION: Poor (Remarks: Surrounded by industrial and residential developments)

HEALTH (NBA ASSESSMENT): None

AVAILABLE LITERATURE

- (a) PHYSICAL/CHEMICAL:
- (b) BIOLOGICAL/ECOLOGICAL:
- (c) SYNTHESES/REVIEWS:
- (d) REPORTS/DOCUMENTS:

GERICKE ESTUARY

LOCALITY: 34°8'38"S; 22°6'37"E REGION: Warm temperate

CLASSIFICATION: Temporarily open/closed estuary INFORMATION: Nil

CONDITION: Poor (Remarks: River catchment suffers from major urban developments)

HEALTH (NBA ASSESSMENT): None

- (a) PHYSICAL/CHEMICAL:
- (b) BIOLOGICAL/ECOLOGICAL:
- (c) SYNTHESES/REVIEWS:
- (d) REPORTS/DOCUMENTS:

HARTENBOS ESTUARY

LOCALITY: 34°07'07"S; 22°07'27"E REGION: Warm temperate

CLASSIFICATION: Temporarily open/closed estuary INFORMATION: Moderate

CONDITION: Fair (Remarks: Water quality important for recreation)

HEALTH (NBA ASSESSMENT): Green (Fair)

AVAILABLE LITERATURE

(a) PHYSICAL/CHEMICAL: Watling & Watling (1982c)

(b) BIOLOGICAL/ECOLOGICAL: James & Harrison (2008)

(c) SYNTHESES/REVIEWS: Bickerton (1982), Coetzee et al. (1997), Day (1981h)

(d) REPORTS/DOCUMENTS: Bruwer (1989a), Bruwer (1989b), Harrison et al. (1995a), Harrison et al. (1995b)

KLEIN BRAK ESTUARY

LOCALITY: 34°05'31"S; 22°08'59"E REGION: Warm temperate

CLASSIFICATION: Temporarily open/closed estuary INFORMATION: Poor

CONDITION: Fair (Remarks: Water quality important for recreation)

HEALTH (NBA ASSESSMENT): Green (Fair)

AVAILABLE LITERATURE

(a) PHYSICAL/CHEMICAL: Watling & Watling (1982c)

(b) BIOLOGICAL/ECOLOGICAL: James & Harrison (2008)

(c) SYNTHESES/REVIEWS: Day (1981h),

(d) REPORTS/DOCUMENTS: Harrison et al. (1995a), Harrison et al. (1995b)

GROOT BRAK ESTUARY

LOCALITY: 34°03'23"S; 22°14'25"E REGION: Warm temperate

CLASSIFICATION: Temporarily open/closed estuary INFORMATION: Moderate

CONDITION: Fair (Remarks: Management of the mouth necessary following major dam construction)

HEALTH (NBA ASSESSMENT): Green (Fair)

AVAILABLE LITERATURE

(a) PHYSICAL/CHEMICAL: Slinger et al. (1994), Watling & Watling (1982c)

- (b) BIOLOGICAL/ECOLOGICAL: Adams et al. (2012), James & Harrison (2008)
- (c) SYNTHESES/REVIEWS: Coetzee et al. (1997), Day (1981h), Morant (1983a), Slinger & Breen (1995)
- (d) REPORTS/DOCUMENTS: Department of Water Affairs and Forestry (2009b), Dimopoulos (2005), EMATEK (1990), EMATEK (1992), Harrison et al. (1995a), Harrison et al. (1995b)

MAALGATE ESTUARY

LOCALITY: 34°03'14"S; 22°21'18"E REGION: Warm temperate

CLASSIFICATION: Temporarily open/closed estuary INFORMATION: Poor

CONDITION: Fair (Remarks: Dense stands of exotic vegetation in the catchment)

HEALTH (NBA ASSESSMENT): Blue (Good)

- (a) PHYSICAL/CHEMICAL:
- (b) BIOLOGICAL/ECOLOGICAL: James & Harrison (2008)
- (c) SYNTHESES/REVIEWS:
- (d) REPORTS/DOCUMENTS: Department of Water Affairs and Forestry (2008a), Harrison et al. (1995a), Harrison et al. (1995b)

GWAING ESTUARY

LOCALITY: 34°03'21"S; 22°26'07"E REGION: Warm temperate

CLASSIFICATION: Temporarily open/closed estuary INFORMATION: Poor

CONDITION: Good (Remarks: Dense stands of exotic vegetation in the catchment)

HEALTH (NBA ASSESSMENT): Blue (Good)

AVAILABLE LITERATURE

- (a) PHYSICAL/CHEMICAL:
- (b) BIOLOGICAL/ECOLOGICAL: James & Harrison (2008)
- (c) SYNTHESES/REVIEWS:
- (d) REPORTS/DOCUMENTS: Department of Water Affairs and Forestry (2008a), Harrison et al. (1995a), Harrison et al. (1995b)

KAAIMANS ESTUARY

LOCALITY: 34°59'50"S; 22°33'26"E REGION: Warm temperate

CLASSIFICATION: Permanently open estuary INFORMATION: Poor

CONDITION: Good (Remarks: Estuary has been subjected to narrowing through road construction)

HEALTH (NBA ASSESSMENT): Blue (Good)

- (a) PHYSICAL/CHEMICAL:
- (b) BIOLOGICAL/ECOLOGICAL: James & Harrison (2008)
- (c) SYNTHESES/REVIEWS:
- (d) REPORTS/DOCUMENTS: Council for Scientific and Industrial Research (1984a), Department of Water Affairs and Forestry (2008a), Harrison et al. (1995a), Harrison et al. (1995b)

WILDERNESS ESTUARINE SYSTEM

LOCALITY: 34°59'51"S; 22°34'51"E REGION: Warm temperate

CLASSIFICATION: Estuarine lake system INFORMATION: Excellent

CONDITION: Good (Remarks: Located within the Wilderness Lakes National Park)

HEALTH (NBA ASSESSMENT): Blue (Good)

AVAILABLE LITERATURE

(a) PHYSICAL/CHEMICAL: Birch et al. (1978), Coetzee & Palmer (1982), Görgens & Hughes (1982), Hughes (1982a), Martin (1962)

- (b) BIOLOGICAL/ECOLOGICAL: Boshoff & Palmer (1983), Boshoff & Palmer (1988), Boshoff & Palmer (1991), Boshoff et al. (1991a), Boshoff et al. (1991b), Boshoff et al. (1991c), Boshoff & Piper (1992), Boshoff & Piper (1993), Coetzee (1981a), Coetzee (1983), Davies (1984), Hall et al. (1987), Howard-Williams (1980), Jacot Guillarmod (1982), James & Harrison (2008), Olds et al. (2011), Russell (1994), Russell (1996a), Russell (2003), Weisser & Howard-Williams (1982), Weisser et al. (1992)
- (c) SYNTHESES/REVIEWS: Allanson & Whitfield (1983)
- (d) REPORTS/DOCUMENTS: Chunnet (1972), Council for Scientific and Industrial Research (1981a), Council for Scientific and Industrial Research (1982a), Cowan (1995), Department of Planning (1970), Fijen (1995a), Fijen (1995b), Fijn & Kapp (1995b), Fijn & Kapp (1995d), Fijn & van Zyl (1995a), Hall (1985), Hughes (1982b), Harrison et al. (1995a), Harrison et al. (1995b), Hughes (1983a), Hughes (1983b), Hughes (1983c), Hughes & Görgens (1983), Jacot Guillarmod & Allanson (1981a), Jacot Guillarmod & Allanson (1981b), Jacot Guillarmod & Allanson (1981c), Manley (1976)

SWARTVLEI ESTUARINE SYSTEM

LOCALITY: 34°01'51"S; 22°47'49"E REGION: Warm temperate

CLASSIFICATION: Estuarine lake system INFORMATION: Excellent

CONDITION: Good (Remarks: Controlled by South African National Parks)

HEALTH (NBA ASSESSMENT): Blue (Good)

- (a) PHYSICAL/CHEMICAL: Allanson & Howard-Williams (1984), Howard-Williams (1977), Huizinga (1987), Robarts & Allanson (1977), Silberbauer (1981), Silberbauer (1982)
- (b) BIOLOGICAL/ECOLOGICAL: Boshoff & Palmer (1988), Boshoff & Palmer (1991), Boshoff et al. (1991a), Boshoff et al. (1991b), Boshoff et al. (1991c), Boshoff & Piper (1992), Boshoff & Piper (1993), Coetzee (1981b), Coetzee (1982a), Coetzee (1982b), Coetzee & Pool (1985), Davies (1982b), Fairall (1981), Forbes (1978), Howard-Williams (1978), Howard-Williams & Allanson (1981a), Howard-Williams & Allanson (1981b), Howard-Williams & Davies (1979), Howard-Williams & Liptrot (1980), James & Harrison (2008), Kok & Whitfield (1986), Lockyear et al. (2006), Ratte (1989), Robarts (1976a), Robarts

- (1976b), Robarts (1979), Robb et al. (1979), Russell (1994), Russell (1996a), Smale & Kok (1983), Taylor (1983), Whitfield (1984), Whitfield (1986a), Whitfield (1986b), Whitfield (1988a), Whitfield (1989b), Whitfield (1989d), Whitfield (1993a), Whitfield & Kok (1992), Wooldridge (1991)
- (c) SYNTHESES/REVIEWS: Howard-Williams & Allanson (1979), Whitfield et al. (1983)
- (d) REPORTS/DOCUMENTS: Allanson & Whitfield (1982), Barker (1985), Council for Scientific and Industrial Research (1975), Fijen (1995c), Fijen (1995d), Fijn & Kapp (1995c), Fijn & Kapp (1995d), Fijn & van Zyl (1995d), Harrison et al. (1995a), Harrison et al. (1995b), Liptrot (1978), Liptrot & Allanson (1978), Taylor (1981), Whitfield (1982)

GOUKAMMA ESTUARY

LOCALITY: 34°04'35"S; 22°57'01"E REGION: Warm temperate

CLASSIFICATION: Temporarily open/closed estuary INFORMATION: Poor

CONDITION: Good (Remarks: Within the Goukamma Provincial Nature Reserve)

HEALTH (NBA ASSESSMENT): Blue (Good)

- (a) PHYSICAL/CHEMICAL:
- (b) BIOLOGICAL/ECOLOGICAL: James & Harrison (2008)
- (c) SYNTHESES/REVIEWS:
- (d) REPORTS/DOCUMENTS: Department of Water Affairs and Forestry (2009a), Harrison et al. (1995a), Harrison et al. (1995b)

KNYSNA ESTUARY

LOCALITY: 34°04'38"S; 23°03'33"E REGION: Warm temperate

CLASSIFICATION: Estuarine bay INFORMATION: Excellent

CONDITION: Good (Remarks: The only estuarine bay in the warm temperate region)

HEALTH (NBA ASSESSMENT): Blue (Good)

AVAILABLE LITERATURE

- (a) PHYSICAL/CHEMICAL: Allanson et al. (2000a), Huizinga (1985b), Huizinga & Haw (1986), Largier et al. (2000), Marker (2000), Marker & Miller (1993), Reddering & Esterhuysen (1984c), Reddering & Esterhuysen (1987a), Russell (1996b), Schumann (2000), Watling & Watling (1975), Watling & Watling (1976), Watling & Watling (1977), Watling & Watling (1982b), Watling et al. (1980)
- (b) BIOLOGICAL/ECOLOGICAL: Allanson et al. (2000b), Allanson & Herbert (2005), Allanson & Fearon (2012), Allanson & Msizi (2010), Angelino & della Croce (1975), Barnes (2002), Barnes (2004), Barnes (2010), Barnes (2013), Barnes & Barnes (2012), Barnes & Ellwood (2011a), Barnes & Ellwood (2011b), Barnes & Ellwood (2012), Bell et al. (2003), Cretchley (1996), Davies (1987), Day (1967), Day et al. (1952), Genade & Hirst (1986), Hill (1977), Hodgson et al. (2000a), Hodgson et al. (2000b), James & Harrison (2008), Le Quesne (2000), Lockyear et al. (2006), Maree (2000), Martin et al. (2000), Millard (1950), Smale & Kok (1983), Smith (1981), Switzer (2004), Teske et al. (2003), Teske et al. (2007b), Toeffie (2001), Veldhuis (1987)
- (c) SYNTHESES/REVIEWS: Allanson (2000a), Allanson (2000b), Day (1981h), Grindley (1985), Yssel (1986)
- (d) REPORTS/DOCUMENTS: Allanson (1991), Allanson & Grange (1996), Benson & Maddocks (1961), Burns & Heydorn (1988), Chunnet (1965), Coastal & Environmental Services (2007), Council for Scientific and Industrial Research (1974), Council for Scientific and Industrial Research (1976), Council for Scientific and Industrial Research (1989), Crowther & Grange (1994), CSIR Environmental Services (1994), Department of Planning (1970), Dimopoulos (2005), Geldenhuys (1979), Grange & Allanson (1994), Grindley (1976), Grindley (1986), Grindley & Eagle (1978), Grindley & Snow (1983), Hanekom & Russell (1991), Harrison et al. (1995a), Harrison et al. (1995b), Haw (1984), Huizinga & Barwell (1989), Koringa (1956), Manley (1976), National Research Institute for Oceanology & VISKOR (1980), Reddering (1993), Reddering (1994), Watling & Watling (1980)

NOETSIE ESTUARY

LOCALITY: 34°04'43"S; 23°07'46"E REGION: Warm temperate

CLASSIFICATION: Temporarily open/closed estuary INFORMATION: Poor

CONDITION: Good (Remarks: Situated within a State forestry area)

HEALTH (NBA ASSESSMENT): Blue (Good)

- (a) PHYSICAL/CHEMICAL:
- (b) BIOLOGICAL/ECOLOGICAL: James & Harrison (2008)
- (c) SYNTHESES/REVIEWS:
- (d) REPORTS/DOCUMENTS: Department of Water Affairs and Forestry (2008a), Harrison et al. (1995a), Harrison et al. (1995b)

PIESANG ESTUARY

LOCALITY: 34°03'37"S; 23°22'46"E REGION: Warm temperate

CLASSIFICATION: Temporarily open/closed estuary INFORMATION: Poor

CONDITION: Fair (Remarks: Estuary important from an aesthetics and recreational viewpoint)

HEALTH (NBA ASSESSMENT): Green (Fair)

AVAILABLE LITERATURE

(a) PHYSICAL/CHEMICAL:

- (b) BIOLOGICAL/ECOLOGICAL: James & Harrison (2009)
- (c) SYNTHESES/REVIEWS: Coetzee et al. (1997), Duvenage & Morant (1984)
- (d) REPORTS/DOCUMENTS: Davies (1987), Department of Water Affairs & Forestry (1994a), Fromme (1985d), Harrison et al. (1995a), Harrison et al. (1995b)

KEURBOOMS ESTUARY

LOCALITY: 34°02'17"S; 23°23'12"E REGION: Warm temperate

CLASSIFICATION: Permanently open estuary INFORMATION: Moderate

CONDITION: Good (Remarks: Threat of increased freshwater offtake from the Keurbooms River)

HEALTH (NBA ASSESSMENT): Dark Blue (Excellent)

- (a) PHYSICAL/CHEMICAL: Reddering (1981), Reddering (1983), Reddering (1988c), Reddering & Esterhuysen (1983a), Rossouw (1932), Rust & Reddering (1983), Watling & Watling (1982d)
- (b) BIOLOGICAL/ECOLOGICAL: James & Harrison (2009), Lockyear et al. (2006)
- (c) SYNTHESES/REVIEWS: Coetzee et al. (1997), Day (1981h), Duvenage & Morant (1984)
- (d) REPORTS/DOCUMENTS: Bitou Municipality (2008), Department of Water Affairs & Forestry (1994a), Fromme (1985e), Harrison et al. (1995a), Harrison et al. (1995b), Huizinga & Gaillard (1987)

MATJIES ESTUARY

LOCALITY: 34°00'06"S; 23°28'14"E **REGION:** Warm temperate

CLASSIFICATION: Temporarily open/closed estuary INFORMATION: Poor

CONDITION: Good (Remarks: Small system which supplies freshwater to Keurboomstrand development)

HEALTH (NBA ASSESSMENT): Blue (Good)

AVAILABLE LITERATURE

(a) PHYSICAL/CHEMICAL:

(b) BIOLOGICAL/ECOLOGICAL: James & Harrison (2009)

(c) SYNTHESES/REVIEWS:

(d) REPORTS/DOCUMENTS: Department of Water Affairs and Forestry (2007a), Harrison et al. (1995a),

Harrison et al. (1995b)

SOUT ESTUARY (EAST)

LOCALITY: 33°59'20"S; 23°32'12"E **REGION:** Warm temperate

CLASSIFICATION: Permanently open estuary **INFORMATION: Poor**

CONDITION: Excellent (Remarks: Within the De Vasselot State Forestry Reserve)

HEALTH (NBA ASSESSMENT): Dark blue (Excellent)

AVAILABLE LITERATURE

- (a) PHYSICAL/CHEMICAL:
- (b) BIOLOGICAL/ECOLOGICAL: James & Harrison (2009)
- (c) SYNTHESES/REVIEWS: Coetzee et al. (1997), Morant & Bickerton (1983)
- (d) REPORTS/DOCUMENTS: Department of Water Affairs and Forestry (2007b), Harrison et al. (1995a),

Harrison et al. (1995b)

GROOT ESTUARY (WEST)

LOCALITY: 33°58'52"S; 23°34'17"E REGION: Warm temperate

CLASSIFICATION: Temporarily open/closed estuary INFORMATION: Poor

CONDITION: Good (Remarks: Forms western boundary of the Tsitsikamma National Park)

HEALTH (NBA ASSESSMENT): Blue (Good)

AVAILABLE LITERATURE

(a) PHYSICAL/CHEMICAL:

(b) BIOLOGICAL/ECOLOGICAL: James & Harrison (2009)

(c) SYNTHESES/REVIEWS: Coetzee et al. (1997), Morant & Bickerton (1983)

(d) REPORTS/DOCUMENTS: Harrison et al. (1996a), Harrison et al. (1996b)

BLOUKRANS ESTUARY

LOCALITY: 33°58'45"S; 23°38'52"E REGION: Warm temperate

CLASSIFICATION: River mouth INFORMATION: Poor

CONDITION: Good (Remarks: Located within the Tsitsikamma National Park)

HEALTH (NBA ASSESSMENT): Dark blue (Excellent)

- (a) PHYSICAL/CHEMICAL:
- (b) BIOLOGICAL/ECOLOGICAL: James & Harrison (2009)
- (c) SYNTHESES/REVIEWS:
- (d) REPORTS/DOCUMENTS: Harrison et al. (1996a), Harrison et al. (1996b)

LOTTERING ESTUARY

LOCALITY: 33°59'41"S; 23°44'10"E REGION: Warm temperate

CLASSIFICATION: River mouth INFORMATION: Poor

CONDITION: Good (Remarks: Located within the Tsitsikamma National Park)

HEALTH (NBA ASSESSMENT): Dark blue (Excellent)

AVAILABLE LITERATURE

(a) PHYSICAL/CHEMICAL:

(b) BIOLOGICAL/ECOLOGICAL: James & Harrison (2009)

(c) SYNTHESES/REVIEWS:

(d) REPORTS/DOCUMENTS: Harrison et al. (1996a), Harrison et al. (1996b)

ELANDSBOS ESTUARY

LOCALITY: 34°00'04"S; 23°46'04"E REGION: Warm temperate

CLASSIFICATION: River mouth INFORMATION: Poor

CONDITION: Good (Remarks: Located within the Tsitsikamma National Park)

HEALTH (NBA ASSESSMENT): Dark blue (Excellent)

AVAILABLE LITERATURE

(a) PHYSICAL/CHEMICAL:

(b) BIOLOGICAL/ECOLOGICAL: James & Harrison (2009)

(c) SYNTHESES/REVIEWS:

(d) REPORTS/DOCUMENTS: Harrison et al. (1996a), Harrison et al. (1996b)

STORMS ESTUARY

LOCALITY: 34°01'08"S; 23°54'15"E REGION: Warm temperate

CLASSIFICATION: River mouth INFORMATION: Poor

CONDITION: Good (Remarks: Located within the Tsitsikamma National Park)

HEALTH (NBA ASSESSMENT): Blue (Good)

AVAILABLE LITERATURE

(a) PHYSICAL/CHEMICAL:

(b) BIOLOGICAL/ECOLOGICAL: James & Harrison (2009)

(c) SYNTHESES/REVIEWS:

(d) REPORTS/DOCUMENTS: Harrison et al. (1996a), Harrison et al. (1996b)

ELANDS ESTUARY

LOCALITY: 34°02'38"S; 24°04'43"E REGION: Warm temperate

CLASSIFICATION: River mouth INFORMATION: Poor

CONDITION: Good (Remarks: Located within the Tsitsikamma National Park)

HEALTH (NBA ASSESSMENT): Dark blue (Excellent)

- (a) PHYSICAL/CHEMICAL:
- (b) BIOLOGICAL/ECOLOGICAL: James & Harrison (2009)
- (c) SYNTHESES/REVIEWS:
- (d) REPORTS/DOCUMENTS: Department of Water Affairs & Forestry (1994b), Harrison et al. (1996a), Harrison et al. (1996b)

GROOT ESTUARY (EAST)

LOCALITY: 34°03'34"S; 24°11'42"E REGION: Warm temperate

CLASSIFICATION: River mouth INFORMATION: Poor

CONDITION: Fair (Remarks: Extensive agriculture in the catchment)

HEALTH (NBA ASSESSMENT): Blue (Good)

AVAILABLE LITERATURE

- (a) PHYSICAL/CHEMICAL:
- (b) BIOLOGICAL/ECOLOGICAL: James & Harrison (2009)
- (c) SYNTHESES/REVIEWS:
- (d) REPORTS/DOCUMENTS: Department of Water Affairs & Forestry (1994b), Harrison et al. (1996a), Harrison et al. (1996b)

TSITSIKAMMA ESTUARY

LOCALITY: 34°08'06"S; 24°26'18"E REGION: Warm temperate

CLASSIFICATION: Temporarily open/closed estuary INFORMATION: Poor

CONDITION: Fair (Remarks: Extensive agriculture in the catchment)

HEALTH (NBA ASSESSMENT): Blue (Good)

- (a) PHYSICAL/CHEMICAL:
- (b) BIOLOGICAL/ECOLOGICAL: James & Harrison (2009)
- (c) SYNTHESES/REVIEWS: Turpie et al. (2002)
- (d) REPORTS/DOCUMENTS: Bate et al. (1994), Department of Water Affairs & Forestry (1994b), Department of Water Affairs and Forestry (2003d), Harrison et al. (1996a), Harrison et al. (1996b), Lee (1993), Nel et al. (2006)

KLIPDRIF ESTUARY

LOCALITY: 34°10'13"S; 24°38'01"E REGION: Warm temperate

CLASSIFICATION: Temporarily open/closed estuary INFORMATION: Poor

CONDITION: Fair (Remarks: Dense stands of exotic vegetation and agriculture in the catchment)

HEALTH (NBA ASSESSMENT): Green (Fair)

AVAILABLE LITERATURE

(a) PHYSICAL/CHEMICAL:

(b) BIOLOGICAL/ECOLOGICAL: James & Harrison (2009)

(c) SYNTHESES/REVIEWS:

(d) REPORTS/DOCUMENTS: Harrison et al. (1996a), Harrison et al. (1996b)

SLANG ESTUARY

LOCALITY: 34°10'23"S; 24°39'01"E REGION: Warm temperate

CLASSIFICATION: Temporarily open/closed estuary INFORMATION: Poor

CONDITION: Fair (Remarks: Coastal resort of Oyster Bay situated on the west bank)

HEALTH (NBA ASSESSMENT): Green (Fair)

- (a) PHYSICAL/CHEMICAL:
- (b) BIOLOGICAL/ECOLOGICAL: James & Harrison (2009)
- (c) SYNTHESES/REVIEWS:
- (d) REPORTS/DOCUMENTS: Harrison et al. (1996a), Harrison et al. (1996b)

KROMME ESTUARY

LOCALITY: 34°08'27"S; 24°50'36"E REGION: Warm temperate

CLASSIFICATION: Permanently open estuary INFORMATION: Excellent

CONDITION: Fair (Remarks: This system has a catchment which is severely impounded)

HEALTH (NBA ASSESSMENT): Green (Fair)

- (a) PHYSICAL/CHEMICAL: Crosby (1993), Emmerson & Erasmus (1987), Schumann & de Meillon (1993), Watling & Watling (1982e)
- (b) BIOLOGICAL/ECOLOGICAL: Adams (1991), Adams et al. (1992), Adams & Talbot (1992), Allesina et al. (2005), Baird (1979), Baird et al. (1981), Cloete (1993), Cloete (1994), Hanekom & Baird (1984), Hanekom (1982), Hanekom & Baird (1988), Hecht (1973), Heymans & Baird (1995), James & Harrison (2010a), Jerling & Wooldridge (1994a), Marais (1983a), Melville-Smith (1981), Newman (1993), Quinn et al. (1998), Scharler & Baird (2000), Scharler & Baird (2003b), Scharler & Baird (2005a), Scharler & Baird (2005b), Scharler & Fath. (2012), Seagrief (1976), Snow et al. (2000b), Snow & Adams (2006), Strydom (2002), Strydom & Whitfield (2000), Strydom et al. (2003), Teske & Wooldridge (2001), Teske & Wooldridge (2003), Wooldridge (2007), Wooldridge & Callahan (2000)
- (c) SYNTHESES/REVIEWS: Baird & Heymans (1996), Bate & Adams (2000), Bickerton & Pierce (1988), Coetzee et al. (1997), Day (1981h), Scharler et al. (1997)
- (d) REPORTS/DOCUMENTS: Baird et al. (1992), Bickerton (1986), Council for Scientific and Industrial Research (1984b), Council for Scientific and Industrial Research (1992), Department of Water Affairs and Forestry (2006a), Department of Water Affairs and Forestry (2006c), Emmerson et al. (1982), Fromme & Badenhorst (1987), Harrison et al. (1996a), Harrison et al. (1996b), Heymans (1992), Huizinga (1991), Lee (1993), Reddering & Esterhuysen (1983b), Sale (2007), Sowman (1990a), Sowman & Fuggle (1985), Sowman & Fuggle (1989)

SEEKOEI ESTUARY

LOCALITY: 34°05'11"S; 24°54'30"E REGION: Warm temperate

CLASSIFICATION: Temporarily open/closed estuary INFORMATION: Good

CONDITION: Fair (Remarks: Large number of small farm dams in the catchment)

HEALTH (NBA ASSESSMENT): Green (Fair)

AVAILABLE LITERATURE

- (a) PHYSICAL/CHEMICAL: Esterhuysen (1983)
- (b) BIOLOGICAL/ECOLOGICAL: Adams (1991), Adams et al. (1992), Dundas (1994), James & Harrison (2010a), Whitfield (1989e)
- (c) SYNTHESES/REVIEWS: Bickerton & Pierce (1988), Coetzee et al. (1997), Whitfield (1989f)
- (d) REPORTS/DOCUMENTS: Bickerton & Badenhorst (1987), Bickerton & Zoutendyk (1990), Department of Water Affairs and Forestry (2006a), Department of Water Affairs and Forestry (2006b), Department of Water Affairs and Forestry (2006c), Esterhuysen (1982), Fromme & Badenhorst (1987), Harrison et al. (1996a), Harrison et al. (1996b), Wooldridge & Wallace (1977)

KABELJOUS ESTUARY

LOCALITY: 34°00'17"S; 24°56'13"E REGION: Warm temperate

CLASSIFICATION: Temporarily open/closed estuary INFORMATION: Moderate

CONDITION: Good (Remarks: Threatened with increased freshwater demand for catchment irrigation)

HEALTH (NBA ASSESSMENT): Green (Fair)

- (a) PHYSICAL/CHEMICAL:
- (b) BIOLOGICAL/ECOLOGICAL: Adams (1991), Adams et al. (1992), Dundas (1994), James & Harrison (2010a), Strydom (2002), Strydom (2003a), Strydom et al. (2003), Teske & Wooldridge (2001), Teske & Wooldridge (2003)
- (c) SYNTHESES/REVIEWS: Bickerton & Pierce (1988), Coetzee et al. (1997)
- (d) REPORTS/DOCUMENTS: Fromme & Badenhorst (1987), Harrison et al. (1996a), Harrison et al. (1996b), Reddering & Esterhuysen (1984b)

GAMTOOS ESTUARY

LOCALITY: 33°58'10"S; 25°01'55"E REGION: Warm temperate

CLASSIFICATION: Permanently open estuary INFORMATION: Good

CONDITION: Fair (Remarks: Quantity and quality of river water declining)

HEALTH (NBA ASSESSMENT): Green (Fair)

AVAILABLE LITERATURE

- (a) PHYSICAL/CHEMICAL: Pearce (1997), Pearce & Schumann (1997), Schumann & Pearce (1997), Watling & Watling (1982e), Zhang et al. (1995)
- (b) BIOLOGICAL/ECOLOGICAL: Adams (1991), Adams et al. (1992), Bate et al. (2002), Callaghan (2001), Gyedu-Ababio (2011), James & Harrison (2010a), Loubser (1992), Marais (1983b), Newman (1993), Newman et al. (2007), Scharler & Baird (2003a), Scharler & Baird (2005b), Schlacher & Wooldridge (1994), Schlacher & Wooldridge (1995), Schlacher & Wooldridge (1996b), Schlacher & Wooldridge (1996c), Shewell (1950), Skelton (1993), Snow (1999), Snow et al. (2000a), Strydom (1998), Strydom (2002), Strydom et al. (2003), Teske & Wooldridge (2001), Strydom & Wooldridge (2005), Whitfield & Wood (2003)
- (c) SYNTHESES/REVIEWS: Coetzee et al. (1997), Day (1981h), Heinecken (1981c)
- (d) REPORTS/DOCUMENTS: Enviro-Fish Africa (Pty) Ltd (2007), Enviro-Fish Africa (Pty) Ltd (2008b), Harrison et al. (1996a), Harrison et al. (1996b), Lee (1993), Reddering & Esterhuysen (1984a), Reddering & Scarr (1990a)

VAN STADENS ESTUARY

LOCALITY: 33°58'10"S; 25°13'17"E REGION: Warm temperate

CLASSIFICATION: Temporarily open/closed estuary INFORMATION: Moderate

CONDITION: Fair (Remarks: Water quality important for recreational purposes)

HEALTH (NBA ASSESSMENT): Blue (Good)

- (a) PHYSICAL/CHEMICAL:
- (b) BIOLOGICAL/ECOLOGICAL: Dundas (1994), Gama (2008), James & Harrison (2010a), Skinner (2005), Skinner et al. (2006), Strydom (2002), Strydom (2003a), Strydom et al. (2003), Teske & Wooldridge (2001), Teske & Wooldridge (2003)
- (c) SYNTHESES/REVIEWS:
- (d) REPORTS/DOCUMENTS: Gama et al. (2005), Harrison et al. (1996a), Harrison et al. (1996b)

MAITLAND ESTUARY

LOCALITY: 33°59'17"S; 25°17'27"E REGION: Warm temperate

CLASSIFICATION: Temporarily open/closed estuary INFORMATION: Poor

CONDITION: Fair (Remarks: Important recreational area on the outskirts of Port Elizabeth)

HEALTH (NBA ASSESSMENT): Green (Fair)

AVAILABLE LITERATURE

- (a) PHYSICAL/CHEMICAL:
- (b) BIOLOGICAL/ECOLOGICAL: Gama (2008), James & Harrison (2010a)
- (c) SYNTHESES/REVIEWS:
- (d) REPORTS/DOCUMENTS: Gama et al. (2005), Harrison et al. (1996a), Harrison et al. (1996b)

BAAKENS/BAKENS ESTUARY

LOCALITY: 33°57'50"S; 25°37'46"E REGION: Warm temperate

CLASSIFICATION: Canalized estuary INFORMATION: Poor

CONDITION: Poor (Remarks: Completely transformed due to harbour and urban developments)

HEALTH (NBA ASSESSMENT): Brown (Poor)

- (a) PHYSICAL/CHEMICAL:
- (b) BIOLOGICAL/ECOLOGICAL: James & Harrison (2010a)
- (c) SYNTHESES/REVIEWS:
- (d) REPORTS/DOCUMENTS: Harrison et al. (1996a), Harrison et al. (1996b), Hops (1990)

SWARTKOPS ESTUARY

LOCALITY: 33°51'54"S; 25°38'00"E REGION: Warm temperate

CLASSIFICATION: Permanently open estuary INFORMATION: Excellent

CONDITION: Fair (Remarks: Ecologically viable despite urban developments and floodplain modification)

HEALTH (NBA ASSESSMENT): Green (Fair)

- (a) PHYSICAL/CHEMICAL: Baird & Winter (1990a), Baird & Winter (1990b), Baird & Winter (1992), Baird et al. (1987), Binning & Baird (2001), Branch (1986), Dye (1978a), Emmerson (1985a), Esterhuysen & Rust (1987), Hilmer & Bate (1987), Huizinga (1984), Lord & MacKay (1993), MacKay (1994), Mlangeni (2007), Talbot (1982a), Watling & Watling (1982a), Winter (1990), Winter & Baird (1991), Winter et al. (1996)
- (b) BIOLOGICAL/ECOLOGICAL: Addo-Bediako (1998), Allesina et al. (2005), Baird (1978), Beckley (1983), Beckley (1984a), Beckley (1985a), Bok (1979), Bok (1983), Daniel (1992), Daniel (1994a), Daniel (1994b), de Keyser (1987), de Wet (1988), de Wet & Marais (1990), Dye (1977), Dye (1978b), Dye (1978c), Dye et al. (1978), Dye & Furstenberg (1981), Els (1982), Emmerson (1983), Emmerson (1986), Emmerson (1987), Every (1973), Forbes (1977), Gilchrist (1918), Gyedu-Ababio (2002), Gyedu-Ababio (2011), Gyedu-Ababio et al. (1999), Hanekom (1980), Hanekom (1986), Hanekom (1989), Hanekom & Baird (1992), Hanekom et al. (1988), Hanekom & Erasmus (1988), Hanekom & Erasmus (1989), Hilmer (1984), James & Harrison (2010a), Kitson (1994), Macnae (1956a), Macnae (1957a), Macnae (1957b), Malan (1982), Marais (1976), Marais (1977-79), Marais & Baird (1980a), Marais & Baird (1980b), Marais & Erasmus (1977a), Marais & Erasmus (1977b), Martin (1984), Martin (1991a), Martin (1991b), Martin & Baird (1987), Masson & Marais (1975), McLachlan (1972), McLachlan & Grindley (1974), Melville-Smith (1978), Melville-Smith & Baird (1980), Nixon (1975), Painter (1966), Perissinotto & Wooldridge (1989), Pereyra Lago (1986), Pereyra Lago (1993a), Pierce (1979), Pierce (1983), Pocock (1955), Scharler & Baird (2003b), Scharler & Baird (2005a), Scharler & Baird (2005b), Scharler & Fath. (2012), Strydom (2002), Strydom (2003a), Strydom et al. (2003), Talbot & Bate (1987), Talbot (1982b), Talbot et al. (1988), Teske & Wooldridge (2001), Teske & Wooldridge (2003), van der Horst & Erasmus (1978), van der Westhuizen & Marais (1977), van Staden (2001), Whitfield (1978a), Winter (1979), Wooldridge (1979), Wooldridge & Melville-Smith (1979)
- (c) SYNTHESES/REVIEWS: Baird (1992), Baird et al. (1986), Baird et al. (1988), Baird et al. (1991), Baird et al. (1996), Coetzee et al. (1997), Day (1981h), Edwards (1969), McLachlan (1975), Tyson (1988), van der Merwe (1975), Scharler et al. (1997)
- (d) REPORTS/DOCUMENTS: Anon (1974a), Badenhorst (1985), Colloty et al. (2000), Connell et al. (1976a), Connell et al. (1976d), Emmerson et al. (1982), Enviro-Fish Africa (Pty) Ltd (2009), Fromme (1988), Glen (1980), Harrison et al. (1996a), Harrison et al. (1996b), Hill et al. (1984), Lee (1993), MacKay (1993), Martin & Baird (1988), Reddering & Esterhuysen (1981a), Slinger et al. (1998), van der Merwe (1974), Wooldridge (1992)

COEGA/NGQURA/NGQURHA ESTUARY

LOCALITY: 33°47'49"S; 25°41'43"E REGION: Warm temperate

CLASSIFICATION: Temporarily open/closed estuary INFORMATION: Poor

CONDITION: Poor (Remarks: Estuary has been converted into a salt works)

HEALTH (NBA ASSESSMENT): Brown (Poor)

AVAILABLE LITERATURE

(a) PHYSICAL/CHEMICAL:

(b) BIOLOGICAL/ECOLOGICAL: Dicken (2010), Every (1970), James & Harrison (2010a)

(c) SYNTHESES/REVIEWS:

(d) REPORTS/DOCUMENTS: Harrison et al. (1996a), Harrison et al. (1996b)

SUNDAYS ESTUARY

LOCALITY: 33°43'19"S; 25°50'57"E REGION: Warm temperate

CLASSIFICATION: Permanently open estuary INFORMATION: Excellent

CONDITION: Fair (Remarks: Important recreational area, especially for anglers)

HEALTH (NBA ASSESSMENT): Green (Fair)

- (a) PHYSICAL/CHEMICAL: Emmerson (1989), Forbes & Allanson (1970), Illenberger (1988), Illenberger (1991), MacKay & Schumann (1990), MacKay (1988), MacKay & Schumann (1991), Watling & Watling (1982f)
- (b) BIOLOGICAL/ECOLOGICAL: Allesina et al. (2005), Beckley (1984b), Harrison & Whitfield (1990), Hilmer (1990), Hilmer & Bate (1990), Daniel (1994b), Hilmer & Bate (1991), Illenberger (1992), James & Harrison (2010a), Jerling (1988), Jerling (1994), Jerling & Wooldridge (1991), Jerling & Wooldridge (1992), Jerling & Wooldridge (1995b), Jerling & Wooldridge (1995b), Jerling & Wooldridge (1995c), Kotsedi et al. (2012), MacKay (1989), Marais (1981), Scharler & Baird (2003b), Scharler & Baird (2005a), Scharler & Fath (2012), Strydom (2002), Strydom et al. (2003), Sutherland et al. (2012), Teske & Wooldridge (2001), Teske & Wooldridge (2003), Wasserman & Strydom (2011), Wasserman et al. (2011b), Wasserman et al. (2012), Whitfield (1994a), Whitfield & Harrison (1996), Whitfield & Paterson (1995), Wooldridge (1979), Wooldridge (1986a), Wooldridge & Bailey (1982), Wooldridge & Erasmus (1980), Wooldridge & Melville-Smith (1979), Wooldridge & Webb (1988)
- (c) SYNTHESES/REVIEWS: Baird et al. (1996), Beckley & Wooldridge (1988), Day (1981h), Scharler et al. (1997)
- (d) REPORTS/DOCUMENTS: Council for Scientific and Industrial Research (1983a), Department of Water Affairs and Forestry (2008b), Harrison et al. (1996a), Harrison et al. (1996b), Heydorn & Morant (undated 4), Reddering & Esterhuysen (1981c), National Research Institute for Oceanology (1983a), Swart (1986)

BOKNES ESTUARY

LOCALITY: 33°43'36"S; 26°35'13"E REGION: Warm temperate

CLASSIFICATION: Temporarily open/closed estuary INFORMATION: Poor

CONDITION: Fair (Remarks: Extensive aquatic plant beds a feature of this system)

HEALTH (NBA ASSESSMENT): Green (Fair)

AVAILABLE LITERATURE

- (a) PHYSICAL/CHEMICAL:
- (b) BIOLOGICAL/ECOLOGICAL: James & Harrison (2010b)
- (c) SYNTHESES/REVIEWS:
- (d) REPORTS/DOCUMENTS: Fromme (1986b), Harrison et al. (1996a), Harrison et al. (1996b), Heydorn & Morant (undated 1)

BUSHMANS/BOESMANS ESTUARY

LOCALITY: 33°41'41"S; 26°39'48"E REGION: Warm temperate

CLASSIFICATION: Permanently open estuary INFORMATION: Good

CONDITION: Fair (Remarks: Reduced riverine input due to high agricultural demands)

HEALTH (NBA ASSESSMENT): Green (Fair)

- (a) PHYSICAL/CHEMICAL: Baird et al. (1983), Watling & Watling (1983), Uncles et al. (1990)
- (b) BIOLOGICAL/ECOLOGICAL: Becker et al. (2012), Gerber (1992), James & Harrison (2010b), Jubb (1972), Palmer (1980a), Robertson (1984), Robertson (1996)
- (c) SYNTHESES/REVIEWS: Day (1981h)
- (d) REPORTS/DOCUMENTS: Baird et al. (1981), Bornman & Klages (2004), Fromme (1986b), Harrison et al. (1996a), Harrison et al. (1996b), Heydorn & Morant (undated 1), Reddering & Esterhuysen (1981b), Whitfield & Ter Morshuizen (1992)

KARIEGA ESTUARY

LOCALITY: 33°40'55"S; 26°41'15"E REGION: Warm temperate

CLASSIFICATION: Permanently open estuary INFORMATION: Excellent

CONDITION: Fair (Remarks: Reduced freshwater input due to urban and agricultural demands)

HEALTH (NBA ASSESSMENT): Green (Fair)

AVAILABLE LITERATURE

(a) PHYSICAL/CHEMICAL: Allanson & Read (1987), Mlangeni (2007), Orr et al. (2008), Taylor (1992), Ter Morshuizen (1995), Watling & Watling (1983)

- (b) BIOLOGICAL/ECOLOGICAL: Bate et al. (2002), de Villiers (1990), Froneman (2000), Froneman (2001a), Froneman (2001b), Froneman (2001c), Froneman (2002a), Froneman & McQuaid (1997), Froneman (2002d), (Froneman & Vorwerk (2003), Grange (1992), Grange & Allanson (1995), Hodgson (1987), James & Harrison (2010b), Neethling & Jubb (1973), Paterson (1995a), Paterson (1998), Paterson & Whitfield (1996), Paterson & Whitfield (1997), Paterson & Whitfield (2000a), Richardson et al. (2006), Richoux & Froneman (2007), Richoux & Froneman (2008), Robertson (1996), Strydom (2002), Strydom et al. (2002), Strydom et al. (2003), Taylor & Allanson (1993), Taylor & Allanson (1995), Ter Morshuizen & Whitfield (1994), Teske & Wooldridge (2001), Teske & Wooldridge (2003), Vorwerk et al. (2007), Vorwerk et al. (2008a), Vorwerk et al. (2008b), Vorwerk et al. (2009), Wasserman & Strydom (2011), Whitfield (1994a), Whitfield (1994b), Whitfield & Paterson (2003), Whitfield & Wood (2003)
- (c) SYNTHESES/REVIEWS: Allanson & Read (1995), Grange et al. (2000)
- (d) REPORTS/DOCUMENTS: Fromme (1986b), Gaillard & Huizinga (1988), Harrison et al. (1996a), Harrison et al. (1996b), Heydorn & Morant (undated 1), Taylor (1987), Whitfield & Ter Morshuizen (1992)

GRANT'S ESTUARY

LOCALITY: 33°40'12"S; 26°42'10"E REGION: Warm temperate

CLASSIFICATION: Temporarily open/closed estuary INFORMATION: Poor

CONDITION: Fair (Remarks: Threatened by impoundment in the small catchment.

HEALTH (NBA ASSESSMENT): None

- (a) PHYSICAL/CHEMICAL:
- (b) BIOLOGICAL/ECOLOGICAL: Froneman (2006a), Lukey (2005), Lukey et al (2006)
- (c) SYNTHESES/REVIEWS:
- (d) REPORTS/DOCUMENTS:

KASUKA/KASOUGA ESTUARY

LOCALITY: 33°39'17"S; 26°44'08"E REGION: Warm temperate

CLASSIFICATION: Temporarily open/closed estuary INFORMATION: Moderate

CONDITION: Good (Remarks: A well conserved, recreationally important Eastern Cape estuary)

HEALTH (NBA ASSESSMENT): Blue (Good)

AVAILABLE LITERATURE

(a) PHYSICAL/CHEMICAL:

- (b) BIOLOGICAL/ECOLOGICAL: Froneman (2002a), Froneman (2002b), Froneman (2002c), Froneman (2004a), Froneman (2004b), Froneman (2004c), Henninger et al. (2008), James & Harrison (2010b), Jubb (1979), Tweddle (2005), Wasserman, & Froneman (2013), Wasserman et al. (2013)
- (c) SYNTHESES/REVIEWS:
- (d) REPORTS/DOCUMENTS: Fromme (1986b), Harrison et al. (1996a), Harrison et al. (1996b), Heydorn & Morant (undated 1), Whitfield & Ter Morshuizen (1992)

KOWIE ESTUARY

LOCALITY: 33°36'11"S; 26°54'10"E REGION: Warm temperate

CLASSIFICATION: Permanently open estuary INFORMATION: Good

CONDITION: Fair (Remarks: Lower reaches highly impacted by human activities)

HEALTH (NBA ASSESSMENT): Green (Fair)

- (a) PHYSICAL/CHEMICAL: Crosby (1993), Gray (2001), Kokkinn & Allanson (1985), Schumann et al. (2001), Watling & Watling (1983)
- (b) BIOLOGICAL/ECOLOGICAL: Bok (1979), Bok (1983), Davies (1980), Hill (1975b), Hill (1978), James & Harrison (2010b), Kruger & Strydom (2010), Nsubuga (2004), Robertson (1996), Vromans (2011), Wasserman (2011a), Wasserman & Strydom (2011), Whitfield et al. (1994)
- (c) SYNTHESES/REVIEWS: Coetzee et al. (1997), Day (1981h), Heinecken & Grindley (1982)
- (d) REPORTS/DOCUMENTS: Grange et al. (1992), Harrison et al. (1996a), Harrison et al. (1996b), PLAN Associates (1986), Sale (2007)

RUFANE ESTUARY

LOCALITY: 33°34'51"S; 26°56'15"E REGION: Warm temperate

CLASSIFICATION: Temporarily open/closed estuary INFORMATION: Poor

CONDITION: Poor (Remarks: Water supply compromised by large farm dams in the tributaries)

HEALTH (NBA ASSESSMENT): Green (Fair)

AVAILABLE LITERATURE

- (a) PHYSICAL/CHEMICAL:
- (b) BIOLOGICAL/ECOLOGICAL: James & Harrison (2010b)
- (c) SYNTHESES/REVIEWS:
- (d) REPORTS/DOCUMENTS: Harrison et al. (1996a), Harrison et al. (1996b), Heydorn & Morant (undated 2)

RIET ESTUARY

LOCALITY: 33°33'40"S; 27°00'53"E REGION: Warm temperate

CLASSIFICATION: Temporarily open/closed estuary INFORMATION: Poor

CONDITION: Good (Remarks: Important from an aesthetic and recreational viewpoint)

HEALTH (NBA ASSESSMENT): Blue (Good)

- (a) PHYSICAL/CHEMICAL: Orr et al. (2008)
- (b) BIOLOGICAL/ECOLOGICAL: Froneman et al. (2011), James & Harrison (2010b), Terörde (2008)
- (c) SYNTHESES/REVIEWS:
- (d) REPORTS/DOCUMENTS: Harrison et al. (1996a), Harrison et al. (1996b), Heydorn & Morant (undated 2)

KLEINEMONDE ESTUARY (WEST)

LOCALITY: 33°32'28"S; 27°02'51"E REGION: Warm temperate

CLASSIFICATION: Temporarily open/closed estuary INFORMATION: Moderate

CONDITION: Good (Remarks: Holiday resort development in mouth region)

HEALTH (NBA ASSESSMENT): Blue (Good)

AVAILABLE LITERATURE

(a) PHYSICAL/CHEMICAL:

- (b) BIOLOGICAL/ECOLOGICAL: Brown (1953), Blaber (1973a), Blaber (1973c), Blaber (1974a), Henninger et al. (2008), James & Harrison (2010b), Reddy et al. (2011), Riddin & Adams (2009), Terörde (2008)
- (c) SYNTHESES/REVIEWS: Day (1981h)
- (d) REPORTS/DOCUMENTS: Badenhorst (1988a), Harrison et al. (1996a), Harrison et al. (1996b), Heydorn & Morant (undated 2)

KLEINEMONDE ESTUARY (EAST)

LOCALITY: 33°32'21"S; 27°02'55"E REGION: Warm temperate

CLASSIFICATION: Temporarily open/closed estuary INFORMATION: Excellent

CONDITION: Good (Remarks: Holiday resort development in mouth region)

HEALTH (NBA ASSESSMENT): Blue (Good)

- (a) PHYSICAL/CHEMICAL: Kruger (2007), Orr et al. (2008), Smakhtin (2004)
- (b) BIOLOGICAL/ECOLOGICAL: Allan & Froneman (2008a), Allan & Froneman (2008b), Becker et al. (2010), Becker et al. (2011a), Becker et al. (2011b), Bell et al. (2001), Bernard et al. (2005), Bennett et al. (2012), Cowley (1998), Cowley & Whitfield (2001a), Cowley & Whitfield (2001b), Cowley & Whitfield (2002), Cowley et al. (2001), Ellender et al. (2008), Froneman (2006a), Froneman (2006b), Henninger et al. (2008), James (2006), James et al. (2007b), James et al. (2008c), James et al. (2008d), James & Harrison (2010b), Kemp & Froneman (2004), Kerwath et al. (2005), Reddy et al. (2011), Richardson et al. (2010), Riddin & Adams (2008), Riddin & Adams (2009), Riddin & Adams (2010), Riddin & Adams (2012), Sheppard et al. (2011), Sheppard et al. (2012), Strydom (2002), Strydom et al. (2003), Terörde (2008), Terörde & Turpie (2012), Teske & Wooldridge (2001), Teske & Wooldridge (2003), Van Niekerk et al. (2008), Vorwerk et al. (2001), Vorwerk et al. (2003), Vromans (2011)
- (c) SYNTHESES/REVIEWS: Richardson et al. (2011), Whitfield et al. (2008)
- (d) REPORTS/DOCUMENTS: Badenhorst (1988a), Harrison et al. (1996a), Harrison et al. (1996b), Heydorn & Morant (undated 2), Turpie et al. (2008), Turpie et al. (2009a), Turpie et al. (2009b), Turpie et al. (2009c)

KLEIN PALMIET ESTUARY

LOCALITY: 33°30'29"S; 27°07'32"E REGION: Warm temperate

CLASSIFICATION: Temporarily open/closed estuary INFORMATION: Poor

CONDITION: Fair (Remarks: Beach access road encroaches onto estuary margins)

HEALTH (NBA ASSESSMENT): Green (Fair)

AVAILABLE LITERATURE

(a) PHYSICAL/CHEMICAL:

(b) BIOLOGICAL/ECOLOGICAL: Vorwerk et al. (2001), Vorwerk et al. (2003)

(c) SYNTHESES/REVIEWS:

(d) REPORTS/DOCUMENTS:

GREAT FISH ESTUARY

LOCALITY: 33°39'37"S; 27°08'10"E REGION: Warm temperate

CLASSIFICATION: Permanently open estuary INFORMATION: Excellent

CONDITION: Good (Remarks: A very important recreational area, especially for anglers)

HEALTH (NBA ASSESSMENT): Green (Fair)

- (a) PHYSICAL/CHEMICAL: Allanson & Read (1987), Hiller & Stavrakis (1982), Watling & Watling (1983)
- (b) BIOLOGICAL/ECOLOGICAL: Bate et al. (2002), Bok (1979), Bok (1983), Childs (2006), Childs et al. (2008a), Childs et al. (2008b), Childs et al. (2008c), Cowley et al. (2008), Froneman (2000), Froneman (2002a), Grange (1992), Grange & Allanson (1995), James & Harrison (2010b), Mesher (2005), Strydom (2002), Strydom et al. (2002), Strydom et al. (2003), Ter Morshuizen (1996), Ter Morshuizen et al. (1997), Teske & Wooldridge (2001), Teske & Wooldridge (2003), Vorwerk et al. (2001), Vorwerk et al. (2003), Wasserman (2012), Wasserman & Strydom (2011), Whitfield (1994a), Whitfield et al. (1994), Whitfield & Wood (2003)
- (c) SYNTHESES/REVIEWS: Allanson & Read (1995), Day (1981h), Grange et al. (2000)
- (d) REPORTS/DOCUMENTS: Colloty et al. (2001), Harrison et al. (1996a), Harrison et al. (1996b), Lucas (1986), Reddering & Esterhuysen (1982)

OLD WOMAN'S ESTUARY

LOCALITY: 33°28'58"S; 27°08'53"E REGION: Warm temperate

CLASSIFICATION: Temporarily open/closed estuary INFORMATION: Moderate

CONDITION: Good (Remarks: Estuary surrounded by a golf course)

HEALTH (NBA ASSESSMENT): Green (Fair)

AVAILABLE LITERATURE

- (a) PHYSICAL/CHEMICAL:
- (b) BIOLOGICAL/ECOLOGICAL: Richardson et al. (2010), Richardson et al. (2011), Strydom (2002), Strydom et al. (2003), Teske & Wooldridge (2001), Teske & Wooldridge (2003)
- (c) SYNTHESES/REVIEWS:
- (d) REPORTS/DOCUMENTS: Colloty et al. (2001), Harrison et al. (1997a), Harrison et al. (1997b)

THATSHANA ESTUARY

LOCALITY: 33°27'47"S; 27°11'11"E REGION: Warm temperate

CLASSIFICATION: Temporarily open/closed estuary INFORMATION: Nil

CONDITION: Fair (Remarks: Large farm impoundment in catchment and escaped alien bass in the estuary)

HEALTH (NBA ASSESSMENT): None

- (a) PHYSICAL/CHEMICAL:
- (b) BIOLOGICAL/ECOLOGICAL:
- (c) SYNTHESES/REVIEWS:
- (d) REPORTS/DOCUMENTS:

MPEKWENI ESTUARY

LOCALITY: 33°26'17"S; 27°13'51"E REGION: Warm temperate

CLASSIFICATION: Temporarily open/closed estuary INFORMATION: Poor

CONDITION: Good (Remarks: Estuary mouth is artificially manipulated by the Mpekweni Sun Hotel)

HEALTH (NBA ASSESSMENT): Blue (Good)

AVAILABLE LITERATURE

- (a) PHYSICAL/CHEMICAL:
- (b) BIOLOGICAL/ECOLOGICAL: Teske & Wooldridge (2001), Teske & Wooldridge (2003), Vorwerk et al. (2001), Vorwerk et al. (2003)
- (c) SYNTHESES/REVIEWS:
- (d) REPORTS/DOCUMENTS: Colloty et al. (2001), Harrison et al. (1997a), Harrison et al. (1997b)

MTHATHI/MTATI ESTUARY

LOCALITY: 33°25'20"S; 27°15'36"E REGION: Warm temperate

CLASSIFICATION: Temporarily open/closed estuary INFORMATION: Poor

CONDITION: Good (Remarks: New resort development near mouth)

HEALTH (NBA ASSESSMENT): Blue (Good)

- (a) PHYSICAL/CHEMICAL:
- (b) BIOLOGICAL/ECOLOGICAL: Teske & Wooldridge (2001), Teske & Wooldridge (2003), Vorwerk et al. (2001), Vorwerk et al. (2003)
- (c) SYNTHESES/REVIEWS:
- (d) REPORTS/DOCUMENTS: Colloty et al. (2001), Grobbler et al. (1987), Harrison et al. (1997a), Harrison et al. (1997b)

MGWALANA ESTUARY

LOCALITY: 33°24'47"S; 27°16'28"E REGION: Warm temperate

CLASSIFICATION: Temporarily open/closed estuary INFORMATION: Poor

CONDITION: Good (Remarks: Small holiday resort at the mouth)

HEALTH (NBA ASSESSMENT): Blue (Good)

AVAILABLE LITERATURE

(a) PHYSICAL/CHEMICAL:

- (b) BIOLOGICAL/ECOLOGICAL: Vorwerk et al. (2001), Vorwerk et al. (2003)
- (c) SYNTHESES/REVIEWS:
- (d) REPORTS/DOCUMENTS: Colloty et al. (2001), Harrison et al. (1997a), Harrison et al. (1997b)

BHIRHA/BIRA/BEGHA ESTUARY

LOCALITY: 33°22'57"S; 27°19'34"E REGION: Warm temperate

CLASSIFICATION: Temporarily open/closed estuary INFORMATION: Poor

CONDITION: Good (Remarks: Northern bank artificially stabilized near the mouth)

HEALTH (NBA ASSESSMENT): Blue (Good)

- (a) PHYSICAL/CHEMICAL:
- (b) BIOLOGICAL/ECOLOGICAL: Vorwerk et al. (2001), Vorwerk et al. (2003), Terörde (2008)
- (c) SYNTHESES/REVIEWS: Turpie et al. (2002)
- (d) REPORTS/DOCUMENTS: Colloty et al. (2001), Harrison et al. (1997a), Harrison et al. (1997b)

GQUTYWA ESTUARY

LOCALITY: 33°21'45"S; 27°21'31"E REGION: Warm temperate

CLASSIFICATION: Temporarily open/closed estuary INFORMATION: Moderate

CONDITION: Good (Remarks: This estuary falls within a declared conservation area)

HEALTH (NBA ASSESSMENT): Blue (Good)

AVAILABLE LITERATURE

- (a) PHYSICAL/CHEMICAL:
- (b) BIOLOGICAL/ECOLOGICAL: Strydom (2002), Strydom et al. (2003), Teske & Wooldridge (2001), Teske & Wooldridge (2003), Vorwerk et al. (2001), Vorwerk et al. (2003)
- (c) SYNTHESES/REVIEWS:
- (d) REPORTS/DOCUMENTS: Colloty et al. (2001), Harrison et al. (1997a), Harrison et al. (1997b)

NGCULURA/NGCULURHA ESTUARY

LOCALITY: 33°21'29"S; 27°22'10"E REGION: Warm temperate

CLASSIFICATION: Temporarily open/closed estuary INFORMATION: Poor

CONDITION: Good (Remarks: Catchment degradation has occurred)

HEALTH (NBA ASSESSMENT): Blue (Good)

- (a) PHYSICAL/CHEMICAL:
- (b) BIOLOGICAL/ECOLOGICAL: Vorwerk et al. (2001), Vorwerk et al. (2003)
- (c) SYNTHESES/REVIEWS:
- (d) REPORTS/DOCUMENTS: Colloty et al. (2001), Harrison et al. (1997a), Harrison et al. (1997b)

MTANA ESTUARY

LOCALITY: 33°19'06"S; 27°25'58"E REGION: Warm temperate

CLASSIFICATION: Temporarily open/closed estuary INFORMATION: Poor

CONDITION: Good (Remarks: Vehicle access route to the beach encroaches onto the estuary bank)

HEALTH (NBA ASSESSMENT): Blue (Good)

AVAILABLE LITERATURE

(a) PHYSICAL/CHEMICAL:

- (b) BIOLOGICAL/ECOLOGICAL: Richardson et al. (2010), Richardson et al. (2011)
- (c) SYNTHESES/REVIEWS:
- (d) REPORTS/DOCUMENTS: Colloty et al. (2001), Harrison et al. (1997a), Harrison et al. (1997b)

KEISKAMMA ESTUARY

LOCALITY: 33°16'56"S; 27°29'33"E REGION: Warm temperate

CLASSIFICATION: Permanently open estuary INFORMATION: Moderate

CONDITION: Fair (Remarks: Increasing freshwater abstraction and human impacts in the catchment)

HEALTH (NBA ASSESSMENT): Green (Fair)

- (a) PHYSICAL/CHEMICAL: Read (1983a)
- (b) BIOLOGICAL/ECOLOGICAL: Colloty (1997), Read (1982), Read (1985a), Read (1985b), Robertson (1996), Strydom (2002), Strydom et al. (2003), Vorwerk et al. (2001), Vorwerk et al. (2003)
- (c) SYNTHESES/REVIEWS: Allanson & Read (1995), Cowling & McKenzie (1979), Day (1981h), Teske & Wooldridge (2001), Teske & Wooldridge (2003)
- (d) REPORTS/DOCUMENTS: Colloty et al. (2001), Harrison et al. (1997a), Harrison et al. (1997b)

NGQINISA ESTUARY

LOCALITY: 33°15'12"S; 27°31'47"E REGION: Warm temperate

CLASSIFICATION: Temporarily open/closed estuary INFORMATION: Poor

CONDITION: Good (Remarks: Catchment shows rural development and estuary undeveloped)

HEALTH (NBA ASSESSMENT): Blue (Good)

AVAILABLE LITERATURE

- (a) PHYSICAL/CHEMICAL:
- (b) BIOLOGICAL/ECOLOGICAL:
- (c) SYNTHESES/REVIEWS:
- (d) REPORTS/DOCUMENTS: Colloty et al. (2001), Harrison et al. (1997a), Harrison et al. (1997b)

KHIWANE/KIWANE ESTUARY

LOCALITY: 33°14'57"S; 27°32'38"E REGION: Warm temperate

CLASSIFICATION: Temporarily open/closed estuary INFORMATION: Poor

CONDITION: Good (Remarks: Catchment shows rural development and estuary undeveloped)

HEALTH (NBA ASSESSMENT): Blue (Good)

- (a) PHYSICAL/CHEMICAL:
- (b) BIOLOGICAL/ECOLOGICAL:
- (c) SYNTHESES/REVIEWS:
- (d) REPORTS/DOCUMENTS: Colloty et al. (2001), Harrison et al. (1997a), Harrison et al. (1997b)

TYOLOMNQA ESTUARY

LOCALITY: 33°13'32"S; 27°35'01"E REGION: Warm temperate

CLASSIFICATION: Permanently open estuary INFORMATION: Poor

CONDITION: Good (Remarks: State forestry reserve on the western side)

HEALTH (NBA ASSESSMENT): Blue (Good)

AVAILABLE LITERATURE

- (a) PHYSICAL/CHEMICAL:
- (b) BIOLOGICAL/ECOLOGICAL: Bowd et al. (2012), Maponya (2004), Maponya & Ngulube (2007), Mosia & Ngulube (2005), Robertson (1996)
- (c) SYNTHESES/REVIEWS:
- (d) REPORTS/DOCUMENTS: Colloty et al. (2001), Harrison et al. (1997a), Harrison et al. (1997b), Mosia (2003)

SHELBERTSSTROOM ESTUARY

LOCALITY: 33°12'22"S; 27°36'58"E REGION: Warm temperate

CLASSIFICATION: Temporarily open/closed estuary INFORMATION: Poor

CONDITION: Fair (Remarks: Floodplain disturbed following construction of car park and ablution facility)

HEALTH (NBA ASSESSMENT): Green (Fair)

- (a) PHYSICAL/CHEMICAL:
- (b) BIOLOGICAL/ECOLOGICAL:
- (c) SYNTHESES/REVIEWS:
- (d) REPORTS/DOCUMENTS: Harrison et al. (1997a), Harrison et al. (1997b)

LILYVALE ESTUARY

LOCALITY: 33°11'36"S; 27°38'15"E REGION: Warm temperate

CLASSIFICATION: Temporarily open/closed estuary INFORMATION: Poor

CONDITION: Fair (Remarks: Resort development of Christmas Rock situated to the east of the estuary)

HEALTH (NBA ASSESSMENT): Green (Fair)

AVAILABLE LITERATURE

- (a) PHYSICAL/CHEMICAL:
- (b) BIOLOGICAL/ECOLOGICAL:
- (c) SYNTHESES/REVIEWS:
- (d) REPORTS/DOCUMENTS: Harrison et al. (1997a), Harrison et al. (1997b)

ROSS' CREEK ESTUARY

LOCALITY: 33°10'35"S; 27°39'31"E REGION: Warm temperate

CLASSIFICATION: Temporarily open/closed estuary INFORMATION: Poor

CONDITION: Fair (Remarks: Farmlands in the catchment and resort development to the east)

HEALTH (NBA ASSESSMENT): Blue (Good)

- (a) PHYSICAL/CHEMICAL:
- (b) BIOLOGICAL/ECOLOGICAL:
- (c) SYNTHESES/REVIEWS:
- (d) REPORTS/DOCUMENTS: Harrison et al. (1997a), Harrison et al. (1997b)

NCERHA/NCERA ESTUARY

LOCALITY: 33°10'12"S; 27°40'11"E REGION: Warm temperate

CLASSIFICATION: Temporarily open/closed estuary INFORMATION: Poor

CONDITION: Fair (Remarks: Causeway/weir at head of estuary)

HEALTH (NBA ASSESSMENT): Blue (Good)

AVAILABLE LITERATURE

- (a) PHYSICAL/CHEMICAL:
- (b) BIOLOGICAL/ECOLOGICAL:
- (c) SYNTHESES/REVIEWS:
- (d) REPORTS/DOCUMENTS: Harrison et al. (1997a), Harrison et al. (1997b)

MLELE ESTUARY

LOCALITY: 33°09'35"S; 27°40'51"E REGION: Warm temperate

CLASSIFICATION: Temporarily open/closed estuary INFORMATION: Poor

CONDITION: Good (Remarks: Weir at head of estuary and part of shoreline has been stabilized)

HEALTH (NBA ASSESSMENT): Blue (Good)

- (a) PHYSICAL/CHEMICAL:
- (b) BIOLOGICAL/ECOLOGICAL:
- (c) SYNTHESES/REVIEWS:
- (d) REPORTS/DOCUMENTS: Harrison et al. (1997a), Harrison et al. (1997b)

MCANTSI ESTUARY

LOCALITY: 33°08'44"S; 27°42'11"E REGION: Warm temperate

CLASSIFICATION: Temporarily open/closed estuary INFORMATION: Poor

CONDITION: Good (Remarks: Kidd's Beach holiday resort on southern bank of estuary)

HEALTH (NBA ASSESSMENT): Green (Fair)

AVAILABLE LITERATURE

- (a) PHYSICAL/CHEMICAL:
- (b) BIOLOGICAL/ECOLOGICAL:
- (c) SYNTHESES/REVIEWS:
- (d) REPORTS/DOCUMENTS: Harrison et al. (1997a), Harrison et al. (1997b)

GXULU ESTUARY

LOCALITY: 33°07′04″S; 27°43′55″E REGION: Warm temperate

CLASSIFICATION: Temporarily open/closed estuary INFORMATION: Poor

CONDITION: Good (Remarks: Fair proportion of estuarine floodplain comprises holiday resort)

HEALTH (NBA ASSESSMENT): Blue (Good)

- (a) PHYSICAL/CHEMICAL:
- (b) BIOLOGICAL/ECOLOGICAL:
- (c) SYNTHESES/REVIEWS:
- (d) REPORTS/DOCUMENTS: Harrison et al. (1997a), Harrison et al. (1997b)

GODA ESTUARY

LOCALITY: 33°06'00"S; 27°46'30"E REGION: Warm temperate

CLASSIFICATION: Temporarily open/closed estuary INFORMATION: Poor

CONDITION: Good (Remarks: Small holiday resort on northern bank of estuary)

HEALTH (NBA ASSESSMENT): Blue (Good)

AVAILABLE LITERATURE

(a) PHYSICAL/CHEMICAL:

(b) BIOLOGICAL/ECOLOGICAL: Vumazonke et al. (2008)

(c) SYNTHESES/REVIEWS:

(d) REPORTS/DOCUMENTS: Harrison et al. (1997a), Harrison et al. (1997b)

HLOZI ESTUARY

LOCALITY: 33°05'09"S; 27°48'39"E REGION: Warm temperate

CLASSIFICATION: Temporarily open/closed estuary INFORMATION: Poor

CONDITION: Good (Remarks: Farmlands in catchment may impact on estuary)

HEALTH (NBA ASSESSMENT): Blue (Good)

- (a) PHYSICAL/CHEMICAL:
- (b) BIOLOGICAL/ECOLOGICAL:
- (c) SYNTHESES/REVIEWS:
- (d) REPORTS/DOCUMENTS: Harrison et al. (1997a), Harrison et al. (1997b)

HICKMAN'S ESTUARY

LOCALITY: 33°04'11"S; 27°50'22"E REGION: Warm temperate

CLASSIFICATION: Temporarily open/closed estuary INFORMATION: Poor

CONDITION: Good (Remarks: Catchment under agriculture but estuary surrounds in good condition)

HEALTH (NBA ASSESSMENT): Blue (Good)

AVAILABLE LITERATURE

- (a) PHYSICAL/CHEMICAL:
- (b) BIOLOGICAL/ECOLOGICAL:
- (c) SYNTHESES/REVIEWS:
- (d) REPORTS/DOCUMENTS: Harrison et al. (1997a), Harrison et al. (1997b)

BUFFALO ESTUARY

LOCALITY: 33°01'42"S; 27°54'57"E REGION: Warm temperate

CLASSIFICATION: Permanently open estuary INFORMATION: Poor

CONDITION: Fair (Remarks: Urban and rural pollution of freshwater supply to estuary)

HEALTH (NBA ASSESSMENT): Green (Fair)

- (a) PHYSICAL/CHEMICAL: Watling et al. (1985)
- (b) BIOLOGICAL/ECOLOGICAL:
- (c) SYNTHESES/REVIEWS:
- (d) REPORTS/DOCUMENTS: Connell et al. (1978a), Connell et al. (1981a), Harrison et al. (1997a), Harrison et al. (1997b)

BLIND ESTUARY

LOCALITY: 33°00'25"S; 27°55'38"E REGION: Warm temperate

CLASSIFICATION: Temporarily open/closed estuary INFORMATION: Poor

CONDITION: Poor (Remarks: There is an urgent need to improve estuarine water quality)

HEALTH (NBA ASSESSMENT): Green (Fair)

AVAILABLE LITERATURE

(a) PHYSICAL/CHEMICAL: Talbot et al. (1985)

- (b) BIOLOGICAL/ECOLOGICAL:
- (c) SYNTHESES/REVIEWS:
- (d) REPORTS/DOCUMENTS: Harrison et al. (1997a), Harrison et al. (1997b)

HLANZE/IHLANZE ESTUARY

LOCALITY: 32°59'20"S; 27°57'02"E REGION: Warm temperate

CLASSIFICATION: Temporarily open/closed estuary INFORMATION: Poor

CONDITION: Fair (Remarks: There is an urgent need to improve estuarine water quality)

HEALTH (NBA ASSESSMENT): Green (Fair)

- (a) PHYSICAL/CHEMICAL: Talbot et al. (1985)
- (b) BIOLOGICAL/ECOLOGICAL:
- (c) SYNTHESES/REVIEWS:
- (d) REPORTS/DOCUMENTS: Harrison et al. (1997a), Harrison et al. (1997b)

NAHOON ESTUARY

LOCALITY: 32°59'10"S; 27°57'08"E REGION: Warm temperate

CLASSIFICATION: Permanently open estuary INFORMATION: Moderate

CONDITION: Fair (Remarks: Important environmental asset and recreational facility)

HEALTH (NBA ASSESSMENT): Green (Fair)

AVAILABLE LITERATURE

- (a) PHYSICAL/CHEMICAL: Reddering & Esterhuysen (1987b), Talbot et al. (1985)
- (b) BIOLOGICAL/ECOLOGICAL: Bursey & Wooldridge (2002), Bursey & Wooldridge (2003), Campbell et al. (1991), Sale (2007), Steinke (1986a)
- (c) SYNTHESES/REVIEWS: Coetzee et al. (1997), Wiseman et al. (1993)
- (d) REPORTS/DOCUMENTS: Council for Scientific and Industrial Research (1985b), Department of Water Affairs and Forestry (2001), Esterhuysen & Reddering (1985), Harrison et al. (1997a), Harrison et al. (1997b), Wooldridge (1986b)

QUINIRHA/QUINERA ESTUARY

LOCALITY: 32°58'27"S; 27°57'57"E REGION: Warm temperate

CLASSIFICATION: Temporarily open/closed estuary INFORMATION: Poor

CONDITION: Fair (Remarks: Important environmental asset and recreational facility)

HEALTH (NBA ASSESSMENT): Blue (Good)

- (a) PHYSICAL/CHEMICAL: Talbot et al. (1985)
- (b) BIOLOGICAL/ECOLOGICAL:
- (c) SYNTHESES/REVIEWS: Coetzee et al. (1997), Wiseman et al. (1993)
- (d) REPORTS/DOCUMENTS: Harrison et al. (1997a), Harrison et al. (1997b)

GQUNUBE ESTUARY

LOCALITY: 32°55'59"S; 28°01'59"E REGION: Warm temperate

CLASSIFICATION: Permanently open estuary INFORMATION: Poor

CONDITION: Good (Remarks: Important environmental asset and recreational facility)

HEALTH (NBA ASSESSMENT): Blue (Good)

AVAILABLE LITERATURE

(a) PHYSICAL/CHEMICAL:

(b) BIOLOGICAL/ECOLOGICAL: Campbell et al. (1991), Steinke (1972a), Steinke (1986a)

(c) SYNTHESES/REVIEWS: Coetzee et al. (1997), Wiseman et al. (1993)

(d) REPORTS/DOCUMENTS: Harrison et al. (1997a), Harrison et al. (1997b), Wooldridge (1986b)

KWELERA/KWELERHA ESTUARY

LOCALITY: 32°54'26"S; 28°04'35"E REGION: Warm temperate

CLASSIFICATION: Permanently open estuary INFORMATION: Poor

CONDITION: Good (Remarks: Resort development in estuary mouth region)

HEALTH (NBA ASSESSMENT): Blue (Good)

AVAILABLE LITERATURE

(a) PHYSICAL/CHEMICAL: du Preez & Hosking (2010)

(b) BIOLOGICAL/ECOLOGICAL: Campbell et al. (1991), Steinke (1986a)

(c) SYNTHESES/REVIEWS:

(d) REPORTS/DOCUMENTS: Harrison et al. (1997a), Harrison et al. (1997b), Wooldridge (1986b)

BULURHA/BULURA ESTUARY

LOCALITY: 32°53'28"S; 28°05'38"E REGION: Warm temperate

CLASSIFICATION: Temporarily open/closed estuary INFORMATION: Poor

CONDITION: Good (Remarks: Resort development in the estuary mouth region)

HEALTH (NBA ASSESSMENT): Blue (Good)

AVAILABLE LITERATURE

- (a) PHYSICAL/CHEMICAL:
- (b) BIOLOGICAL/ECOLOGICAL:
- (c) SYNTHESES/REVIEWS:
- (d) REPORTS/DOCUMENTS: Harrison et al. (1997a), Harrison et al. (1997b)

CUNGE ESTUARY

LOCALITY: 32°51'41"S; 28°06'44"E REGION: Warm temperate

CLASSIFICATION: Temporarily open/closed estuary INFORMATION: Poor

CONDITION: Good (Remarks: Relatively low dissolved oxygen levels in bottom waters reported)

HEALTH (NBA ASSESSMENT): Blue (Good)

- (a) PHYSICAL/CHEMICAL:
- (b) BIOLOGICAL/ECOLOGICAL:
- (c) SYNTHESES/REVIEWS:
- (d) REPORTS/DOCUMENTS: Harrison et al. (1997a), Harrison et al. (1997b)

CINTSA ESTUARY

LOCALITY: 32°49'51"S; 28°06'59"E REGION: Warm temperate

CLASSIFICATION: Temporarily open/closed estuary INFORMATION: Poor

CONDITION: Good (Remarks: Extensive resort development in the vicinity of the lower reaches)

HEALTH (NBA ASSESSMENT): Green (Fair)

AVAILABLE LITERATURE

- (a) PHYSICAL/CHEMICAL:
- (b) BIOLOGICAL/ECOLOGICAL:
- (c) SYNTHESES/REVIEWS:
- (d) REPORTS/DOCUMENTS: Harrison et al. (1997a), Harrison et al. (1997b)

CEFANE ESTUARY

LOCALITY: 32°48'30"S; 28°08'11"E REGION: Warm temperate

CLASSIFICATION: Temporarily open/closed estuary INFORMATION: Poor

CONDITION: Good (Remarks: May be considered for inclusion in a coastal reserve)

HEALTH (NBA ASSESSMENT): Blue (Good)

- (a) PHYSICAL/CHEMICAL:
- (b) BIOLOGICAL/ECOLOGICAL:
- (c) SYNTHESES/REVIEWS:
- (d) REPORTS/DOCUMENTS: Harrison et al. (1997a), Harrison et al. (1997b)

KWENXURA/KWENXURHA ESTUARY

LOCALITY: 32°47'57"S; 28°09'02"E REGION: Warm temperate

CLASSIFICATION: Temporarily open/closed estuary INFORMATION: Poor

CONDITION: Good (Remarks: May be considered for inclusion in a coastal reserve)

HEALTH (NBA ASSESSMENT): Blue (Good)

AVAILABLE LITERATURE

- (a) PHYSICAL/CHEMICAL:
- (b) BIOLOGICAL/ECOLOGICAL:
- (c) SYNTHESES/REVIEWS:
- (d) REPORTS/DOCUMENTS: Harrison et al. (1997a), Harrison et al. (1997b)

NYARHA/NYARA ESTUARY

LOCALITY: 32°47′02″S; 28°10′56″E REGION: Warm temperate

CLASSIFICATION: Temporarily open/closed estuary INFORMATION: Poor

CONDITION: Excellent (Remarks: May be considered for inclusion in a coastal reserve)

HEALTH (NBA ASSESSMENT): Dark blue (Excellent)

- (a) PHYSICAL/CHEMICAL:
- (b) BIOLOGICAL/ECOLOGICAL: Perissinotto et al. (2000), Walker et al. (2001)
- (c) SYNTHESES/REVIEWS:
- (d) REPORTS/DOCUMENTS: Harrison et al. (1997a), Harrison et al. (1997b)

HAGA-HAGA ESTUARY

LOCALITY: 32°45'42"S; 28°15'15"E REGION: Warm temperate

CLASSIFICATION: Temporarily open/closed estuary INFORMATION: Poor

CONDITION: Good (Remarks: Increased pressure on freshwater supply for resort development)

HEALTH (NBA ASSESSMENT): Blue (Good)

AVAILABLE LITERATURE

(a) PHYSICAL/CHEMICAL:

(b) BIOLOGICAL/ECOLOGICAL: Whitfield (1992a)

(c) SYNTHESES/REVIEWS: Hill & Brown (1996),

(d) REPORTS/DOCUMENTS: Harrison et al. (1997a), Harrison et al. (1997b), Whitfield (1993b)

MTENDWE ESTUARY

LOCALITY: 32°44′24″S; 28°17′13″E REGION: Warm temperate

CLASSIFICATION: Temporarily open/closed estuary INFORMATION: Poor

CONDITION: Good (Remarks: Both catchment and estuary in excellent condition)

HEALTH (NBA ASSESSMENT): Blue (Good)

- (a) PHYSICAL/CHEMICAL:
- (b) BIOLOGICAL/ECOLOGICAL:
- (c) SYNTHESES/REVIEWS:
- (d) REPORTS/DOCUMENTS: Harrison et al. (1997a), Harrison et al. (1997b)

QUKO ESTUARY

LOCALITY: 32°43'34"S; 28°18'32"E REGION: Warm temperate

CLASSIFICATION: Temporarily open/closed estuary INFORMATION: Poor

CONDITION: Excellent (Remarks: Most of the estuary is within a declared conservation area)

HEALTH (NBA ASSESSMENT): Blue (Good)

AVAILABLE LITERATURE

- (a) PHYSICAL/CHEMICAL:
- (b) BIOLOGICAL/ECOLOGICAL:
- (c) SYNTHESES/REVIEWS: Burns et al. (1988), Coetzee et al. (1997)
- (d) REPORTS/DOCUMENTS: Harrison et al. (1997a), Harrison et al. (1997b)

MORGAN ESTUARY

LOCALITY: 32°42'27"S; 28°20'44"E REGION: Warm temperate

CLASSIFICATION: Temporarily open/closed estuary INFORMATION: Poor

CONDITION: Good (Remarks: Increasing demand for freshwater supply to holiday resort)

HEALTH (NBA ASSESSMENT): Green (Fair)

- (a) PHYSICAL/CHEMICAL:
- (b) BIOLOGICAL/ECOLOGICAL:
- (c) SYNTHESES/REVIEWS:
- (d) REPORTS/DOCUMENTS: Harrison et al. (1997a), Harrison et al. (1997b)

CWILI ESTUARY

LOCALITY: 32°41'27"S; 28°22'29"E REGION: Warm temperate

CLASSIFICATION: Temporarily open/closed estuary INFORMATION: Poor

CONDITION: Good (Remarks: Catchment in excellent condition but remnants of old road bridge in estuary)

HEALTH (NBA ASSESSMENT): Blue (Good)

AVAILABLE LITERATURE

- (a) PHYSICAL/CHEMICAL:
- (b) BIOLOGICAL/ECOLOGICAL:
- (c) SYNTHESES/REVIEWS:
- (d) REPORTS/DOCUMENTS: Harrison et al. (1997a), Harrison et al. (1997b)

GREAT KEI ESTUARY

LOCALITY: 32°40'43"S; 28°23'15"E REGION: Warm temperate

CLASSIFICATION: Permanently open estuary INFORMATION: Poor

CONDITION: Good (Remarks: Catchment rehabilitation needed to reduce silt load)

HEALTH (NBA ASSESSMENT): Green (Fair)

- (a) PHYSICAL/CHEMICAL:
- (b) BIOLOGICAL/ECOLOGICAL: Plumstead (1984), Plumstead et al. (1985), Robertson (1996)
- (c) SYNTHESES/REVIEWS: Day (1981h)
- (d) REPORTS/DOCUMENTS: Colloty et al. (2001), Harrison et al. (1997a), Harrison et al. (1997b), Marais & Prinsloo (1980)

GXARHA/GXARA ESTUARY

LOCALITY: 32°40'00"S; 28°23'00"E REGION: Warm temperate

CLASSIFICATION: Temporarily open/closed estuary INFORMATION: Poor

CONDITION: Good (Remarks: Water quality measurements indicate bacterial contamination)

HEALTH (NBA ASSESSMENT): Blue (Good)

AVAILABLE LITERATURE

- (a) PHYSICAL/CHEMICAL:
- (b) BIOLOGICAL/ECOLOGICAL:
- (c) SYNTHESES/REVIEWS:
- (d) REPORTS/DOCUMENTS: Colloty et al. (2001), Harrison et al. (1998a), Harrison et al. (1998b)

GQWARHA/GQWARA ESTUARY

LOCALITY: 32°39'30"S; 28° 24'45"E REGION: Warm temperate

CLASSIFICATION: Temporarily open/closed estuary INFORMATION: Nil

CONDITION: Good (Remarks: Some soil erosion occurring in the undeveloped catchment)

HEALTH (NBA ASSESSMENT): None

- (a) PHYSICAL/CHEMICAL:
- (b) BIOLOGICAL/ECOLOGICAL:
- (c) SYNTHESES/REVIEWS:
- (d) REPORTS/DOCUMENTS:

NGOGWANE ESTUARY

LOCALITY: 32°38'56"S; 28°25'18"E REGION: Warm temperate

CLASSIFICATION: Temporarily open/closed estuary INFORMATION: Poor

CONDITION: Good (Remarks: Subsistence agriculture in the catchment but estuary in good condition)

HEALTH (NBA ASSESSMENT): Blue (Good)

AVAILABLE LITERATURE

- (a) PHYSICAL/CHEMICAL:
- (b) BIOLOGICAL/ECOLOGICAL:
- (c) SYNTHESES/REVIEWS:
- (d) REPORTS/DOCUMENTS: Colloty et al. (2001), Harrison et al. (1998a), Harrison et al. (1998b)

QOLORHA/QOLORA ESTUARY

LOCALITY: 32°37'49"S; 28°25'59"E REGION: Warm temperate

CLASSIFICATION: Temporarily open/closed estuary INFORMATION: Poor

CONDITION: Good (Remarks: Catchment in fair condition but estuary in excellent condition)

HEALTH (NBA ASSESSMENT): Blue (Good)

- (a) PHYSICAL/CHEMICAL:
- (b) BIOLOGICAL/ECOLOGICAL:
- (c) SYNTHESES/REVIEWS:
- (d) REPORTS/DOCUMENTS: Coastal & Environmental Services (2010), Colloty et al. (2001), Harrison et al. (1998a), Harrison et al. (1998b)

NCIZELE ESTUARY

LOCALITY: 32°37'43"S; 28°26'19"E REGION: Warm temperate

CLASSIFICATION: Temporarily open/closed estuary INFORMATION: Poor

CONDITION: Good (Remarks: Catchment in fair condition but estuary in excellent condition)

HEALTH (NBA ASSESSMENT): Blue (Good)

AVAILABLE LITERATURE

- (a) PHYSICAL/CHEMICAL:
- (b) BIOLOGICAL/ECOLOGICAL:
- (c) SYNTHESES/REVIEWS:
- (d) REPORTS/DOCUMENTS: Colloty et al. (2001), Harrison et al. (1998a), Harrison et al. (1998b)

TIMBA ESTUARY

LOCALITY: 32°37'31"S; 28° 26'45."E REGION: Warm temperate

CLASSIFICATION: Permanently open estuary INFORMATION: Nil

CONDITION: Fair (Remarks: Most of catchment is used for subsistence agriculture with evidence of erosion)

HEALTH (NBA ASSESSMENT): Blue (Good)

- (a) PHYSICAL/CHEMICAL:
- (b) BIOLOGICAL/ECOLOGICAL:
- (c) SYNTHESES/REVIEWS:
- (d) REPORTS/DOCUMENTS:

KHOBONQABA/KOBONQABA ESTUARY

LOCALITY: 32°36′25"S; 28°29′25"E REGION: Warm temperate

CLASSIFICATION: Permanently open estuary INFORMATION: Poor

CONDITION: Good (Remarks: Reduced water quality due to high *E.coli* counts)

HEALTH (NBA ASSESSMENT): Blue (Good)

AVAILABLE LITERATURE

(a) PHYSICAL/CHEMICAL:

(b) BIOLOGICAL/ECOLOGICAL: Steinke (1972a)

(c) SYNTHESES/REVIEWS:

(d) REPORTS/DOCUMENTS: Colloty et al. (2001), Harrison et al. (1998a), Harrison et al. (1998b)

NGQUSI/INXAXO ESTUARY

LOCALITY: 32°35'05"S; 28°31'32"E REGION: Warm temperate

CLASSIFICATION: Permanently open estuary INFORMATION: Poor

CONDITION: Good (Remarks: Wavecrest holiday resort on southern shore near mouth)

HEALTH (NBA ASSESSMENT): Blue (Good)

- (a) PHYSICAL/CHEMICAL:
- (b) BIOLOGICAL/ECOLOGICAL: Robertson (1996), Steinke (1972a), Steinke & Ward (1990), Wasserman et al. (2010)
- (c) SYNTHESES/REVIEWS:
- (d) REPORTS/DOCUMENTS: Colloty et al. (2001), Harrison et al. (1998a), Harrison et al. (1998b)

MASIMINI/BOWKER'S ESTUARY

LOCALITY: 32°33'06"S; 28°33'16"E REGION: Warm temperate

CLASSIFICATION: Temporarily open/closed estuary INFORMATION: Nil

CONDITION: Good (Remarks: Extensive rural agriculture in the catchment but no soil erosion)

HEALTH (NBA ASSESSMENT): None

AVAILABLE LITERATURE

- (a) PHYSICAL/CHEMICAL:
- (b) BIOLOGICAL/ECOLOGICAL:
- (c) SYNTHESES/REVIEWS:
- (d) REPORTS/DOCUMENTS:

CEBE ESTUARY

LOCALITY: 32°31'22"S; 28°35'06"E REGION: Warm temperate

CLASSIFICATION: Temporarily open/closed estuary INFORMATION: Poor

CONDITION: Good (Remarks: The Cebe Nature Reserve camp site is situated near the estuary mouth)

HEALTH (NBA ASSESSMENT): Blue (Good)

- (a) PHYSICAL/CHEMICAL:
- (b) BIOLOGICAL/ECOLOGICAL:
- (c) SYNTHESES/REVIEWS:
- (d) REPORTS/DOCUMENTS: Colloty et al. (2001), Harrison et al. (1998a), Harrison et al. (1998b)

GQUNQE ESTUARY

LOCALITY: 32°31'08"S; 28°35'23"E REGION: Warm temperate

CLASSIFICATION: Temporarily open/closed estuary INFORMATION: Poor

CONDITION: Excellent (Remarks: There is in urgent need for ecological information on this estuary)

HEALTH (NBA ASSESSMENT): Dark blue (Excellent)

AVAILABLE LITERATURE

- (a) PHYSICAL/CHEMICAL:
- (b) BIOLOGICAL/ECOLOGICAL:
- (c) SYNTHESES/REVIEWS:
- (d) REPORTS/DOCUMENTS: Colloty et al. (2001)

ZALU ESTUARY

LOCALITY: 32°30′09"S; 28°36′12"E REGION: Warm temperate

CLASSIFICATION: Temporarily open/closed estuary INFORMATION: Poor

CONDITION: Good (Remarks: Estuary in excellent condition but catchment fair)

HEALTH (NBA ASSESSMENT): Blue (Excellent)

- (a) PHYSICAL/CHEMICAL:
- (b) BIOLOGICAL/ECOLOGICAL:
- (c) SYNTHESES/REVIEWS:
- (d) REPORTS/DOCUMENTS: Colloty et al. (2001), Harrison et al. (1998a), Harrison et al. (1998b)

NGQWARHA/NGQWARA ESTUARY

LOCALITY: 32°29'32"S; 28°36'51"E REGION: Warm temperate

CLASSIFICATION: Temporarily open/closed estuary INFORMATION: Poor

CONDITION: Excellent (Remarks: Floodplain and surrounding area used for grazing cattle)

HEALTH (NBA ASSESSMENT): Dark blue (Excellent)

AVAILABLE LITERATURE

- (a) PHYSICAL/CHEMICAL:
- (b) BIOLOGICAL/ECOLOGICAL:
- (c) SYNTHESES/REVIEWS:
- (d) REPORTS/DOCUMENTS: Colloty et al. (2001), Harrison et al. (1998a), Harrison et al. (1998b)

SIHLONTLWENI/GCINI ESTUARY

LOCALITY: 32°28'48"S; 28°38'45"E REGION: Warm temperate

CLASSIFICATION: Temporarily open/closed estuary INFORMATION: Poor

CONDITION: Excellent (Remarks: Subsistence agriculture in catchment but riverine vegetation undisturbed)

HEALTH (NBA ASSESSMENT): Blue (Good)

- (a) PHYSICAL/CHEMICAL:
- (b) BIOLOGICAL/ECOLOGICAL:
- (c) SYNTHESES/REVIEWS:
- (d) REPORTS/DOCUMENTS: Colloty et al. (2001)

NEBELELE ESTUARY

LOCALITY: 32°27'45"S; 28°39'21"E REGION: Warm temperate

CLASSIFICATION: Temporarily open/closed estuary INFORMATION: Nil

CONDITION: Good (Remarks: Estuary in excellent condition but rural agriculture in southern catchment)

HEALTH (NBA ASSESSMENT): Blue (Good)

AVAILABLE LITERATURE

- (a) PHYSICAL/CHEMICAL:
- (b) BIOLOGICAL/ECOLOGICAL:
- (c) SYNTHESES/REVIEWS:
- (d) REPORTS/DOCUMENTS:

QHORHA/QORA ESTUARY

LOCALITY: 32°26′50″S; 28°40′21″E REGION: Warm temperate

CLASSIFICATION: Permanently open estuary INFORMATION: Poor

CONDITION: Excellent (Remarks: System is regularly used for recreational boating and fishing)

HEALTH (NBA ASSESSMENT): Blue (Good)

- (a) PHYSICAL/CHEMICAL:
- (b) BIOLOGICAL/ECOLOGICAL: Robertson (1996)
- (c) SYNTHESES/REVIEWS:
- (d) REPORTS/DOCUMENTS: Colloty et al. (2001), Harrison et al. (1998a), Harrison et al. (1998b)

JUJURHA/JUJURA ESTUARY

LOCALITY: 32°25'49"S; 28°41'40"E REGION: Warm temperate

CLASSIFICATION: Temporarily open/closed estuary INFORMATION: Poor

CONDITION: Good (Remarks: Poor water quality requires attention)

HEALTH (NBA ASSESSMENT): Blue (Good)

AVAILABLE LITERATURE

- (a) PHYSICAL/CHEMICAL:
- (b) BIOLOGICAL/ECOLOGICAL:
- (c) SYNTHESES/REVIEWS:
- (d) REPORTS/DOCUMENTS: Colloty et al. (2001), Harrison et al. (1998a), Harrison et al. (1998b)

NGADLA ESTUARY

LOCALITY: 32°25'03"S; 28°42'33"E REGION: Warm temperate

CLASSIFICATION: Temporarily open/closed estuary INFORMATION: Poor

CONDITION: Good (Remarks: Estuary excellent and limited subsistence agriculture in catchment)

HEALTH (NBA ASSESSMENT): Blue (Good)

- (a) PHYSICAL/CHEMICAL:
- (b) BIOLOGICAL/ECOLOGICAL:
- (c) SYNTHESES/REVIEWS:
- (d) REPORTS/DOCUMENTS: Colloty et al. (2001), Harrison et al. (1998a), Harrison et al. (1998b)

SHIXINI ESTUARY

LOCALITY: 32°24'10"S; 28°43'39"E REGION: Warm temperate

CLASSIFICATION: Permanently open estuary INFORMATION: Poor

CONDITION: Good (Remarks: Estuary excellent but catchment under subsistence agriculture)

HEALTH (NBA ASSESSMENT): Blue (Good)

AVAILABLE LITERATURE

- (a) PHYSICAL/CHEMICAL:
- (b) BIOLOGICAL/ECOLOGICAL:
- (c) SYNTHESES/REVIEWS:
- (d) REPORTS/DOCUMENTS: Colloty et al. (2001), Harrison et al. (1998a), Harrison et al. (1998b)

BEECHAM WOOD ESTUARY

LOCALITY: 32° 22'29"S; 28° 45'7"E REGION: Warm temperate

CLASSIFICATION: Temporarily open/closed estuary INFORMATION: Nil

CONDITION: Excellent (Remarks: Abandoned rural agriculture in most of the catchment area)

HEALTH (NBA ASSESSMENT): Dark blue (Excellent)

- (a) PHYSICAL/CHEMICAL:
- (b) BIOLOGICAL/ECOLOGICAL:
- (c) SYNTHESES/REVIEWS:
- (d) REPORTS/DOCUMENTS:

TENZA ESTUARY

LOCALITY: 32° 22'10"S; 28° 45'27"E REGION: Warm temperate

CLASSIFICATION: Temporarily open/closed estuary INFORMATION: Nil

CONDITION: Good (Remarks: Erosion caused by vehicles in the vicinity of the estuary of concern)

HEALTH (NBA ASSESSMENT): Dark blue (Excellent)

AVAILABLE LITERATURE

- (a) PHYSICAL/CHEMICAL:
- (b) BIOLOGICAL/ECOLOGICAL:
- (c) SYNTHESES/REVIEWS:
- (d) REPORTS/DOCUMENTS:

KWAGOQO ESTUARY

LOCALITY: 32° 21'55"S; 28° 45'42"E REGION: Warm temperate

CLASSIFICATION: Temporarily open/closed estuary INFORMATION: Nil

CONDITION: Good (Remarks: Erosion caused by vehicles in the vicinity of the estuary of concern)

HEALTH (NBA ASSESSMENT): Dark blue (Excellent)

- (a) PHYSICAL/CHEMICAL:
- (b) BIOLOGICAL/ECOLOGICAL:
- (c) SYNTHESES/REVIEWS:
- (d) REPORTS/DOCUMENTS:

KU-NOCEKEDWA ESTUARY

LOCALITY: 32° 20'53"S; 28° 46'39"E REGION: Warm temperate

CLASSIFICATION: Temporarily open/closed estuary INFORMATION: Nil

CONDITION: Good (Remarks: Erosion caused by sand removal in the vicinity of the estuary is of concern)

HEALTH (NBA ASSESSMENT): Dark blue (Excellent)

AVAILABLE LITERATURE

- (a) PHYSICAL/CHEMICAL:
- (b) BIOLOGICAL/ECOLOGICAL:
- (c) SYNTHESES/REVIEWS:
- (d) REPORTS/DOCUMENTS:

NQABARA ESTUARY

LOCALITY: 32°20'21"S; 28°47'23"E REGION: Warm temperate

CLASSIFICATION: Permanently open estuary INFORMATION: Poor

CONDITION: Good (Remarks: Mangroves stands present in estuary)

HEALTH (NBA ASSESSMENT): Blue (Good)

- (a) PHYSICAL/CHEMICAL:
- (b) BIOLOGICAL/ECOLOGICAL: Robertson (1996), Steinke (1972a)
- (c) SYNTHESES/REVIEWS:
- (d) REPORTS/DOCUMENTS: Colloty et al. (2001), Marais & Prinsloo (1980)

DWESA ESTUARY

LOCALITY: 32°18'18"S; 28° 49' 46"E REGION: Warm temperate

CLASSIFICATION: Temporarily open/closed estuary INFORMATION: Nil

CONDITION: Excellent (Remarks: Situated in the Dwesa Nature Reserve adjacent to tourist camp)

HEALTH (NBA ASSESSMENT): None

AVAILABLE LITERATURE

- (a) PHYSICAL/CHEMICAL:
- (b) BIOLOGICAL/ECOLOGICAL:
- (c) SYNTHESES/REVIEWS:
- (d) REPORTS/DOCUMENTS:

NGOMA/KOBULE ESTUARY

LOCALITY: 32°18'05"S; 28°50'18"E REGION: Warm temperate

CLASSIFICATION: Temporarily open/closed estuary INFORMATION: Poor

CONDITION: Excellent (Remarks: Situated in the Dwesa Nature Reserve)

HEALTH (NBA ASSESSMENT): Dark blue (Excellent)

- (a) PHYSICAL/CHEMICAL:
- (b) BIOLOGICAL/ECOLOGICAL: van der Elst (1978a)
- (c) SYNTHESES/REVIEWS:
- (d) REPORTS/DOCUMENTS: Colloty et al. (2001)

MENDU ESTUARY

LOCALITY: 32°16'46"S; 28°52'46"E REGION: Warm temperate

CLASSIFICATION: Temporarily open/closed estuary INFORMATION: Poor

CONDITION: Excellent (Remarks: Situated in the Dwesa Nature Reserve)

HEALTH (NBA ASSESSMENT): Dark blue (Excellent)

AVAILABLE LITERATURE

- (a) PHYSICAL/CHEMICAL:
- (b) BIOLOGICAL/ECOLOGICAL:
- (c) SYNTHESES/REVIEWS:
- (d) REPORTS/DOCUMENTS: Colloty et al. (2001)

MENDWANA ESTUARY

LOCALITY: 32°16'07"S; 28°53'01"E REGION: Warm temperate

CLASSIFICATION: Temporarily open/closed estuary INFORMATION: Nil

CONDITION: Excellent (Remarks: Situated within the Dwesa Nature Reserve)

HEALTH (NBA ASSESSMENT): Dark blue (Excellent)

- (a) PHYSICAL/CHEMICAL:
- (b) BIOLOGICAL/ECOLOGICAL:
- (c) SYNTHESES/REVIEWS:
- (d) REPORTS/DOCUMENTS:

SUBTROPICAL ESTUARIES

MBHASHE/MBASHE ESTUARY

LOCALITY: 32°14'55"S; 28°54'03"E REGION: Subtropical

CLASSIFICATION: Permanently open estuary INFORMATION: Moderate

CONDITION: Good (Remarks: Poor catchment management has led to siltation of the estuary)

HEALTH (NBA ASSESSMENT): Green (Fair)

AVAILABLE LITERATURE

(a) PHYSICAL/CHEMICAL: Dardis & Plumstead (1988)

- (b) BIOLOGICAL/ECOLOGICAL: Plumstead (1984), Plumstead (1990), Plumstead et al. (1989a), Steinke (1972), Venter & Mann (2012)
- (c) SYNTHESES/REVIEWS: Day (1981h)
- (d) REPORTS/DOCUMENTS: Colloty et al. (2001), Connell et al. (1976b), Connell et al. (1976d), Connell et al. (1978b), Connell et al. (1980a), Connell et al. (1981b), Harrison et al. (1998a), Harrison et al. (1998b), Marais & Prinsloo (1980)

KUMPENZU/KU-MPENZU ESTUARY

LOCALITY: 32°14'35"S; 28°54'50"E REGION: Subtropical

CLASSIFICATION: Temporarily open/closed estuary INFORMATION: Poor

CONDITION: Excellent (Remarks: Causeway crosses upper reaches of the system)

HEALTH (NBA ASSESSMENT): Blue (Good)

- (a) PHYSICAL/CHEMICAL:
- (b) BIOLOGICAL/ECOLOGICAL:
- (c) SYNTHESES/REVIEWS:
- (d) REPORTS/DOCUMENTS: Colloty et al. (2001), Harrison et al. (1998a), Harrison et al. (1998b)

MBHANYANA/KUBHULA ESTUARY

LOCALITY: 32°13'41"S; 28°55'43"E REGION: Subtropical

CLASSIFICATION: Temporarily open/closed estuary INFORMATION: Poor

CONDITION: Good (Remarks: Estuary falls within the Cwebe Nature Reserve but not most of catchment)

HEALTH (NBA ASSESSMENT): Dark blue (Excellent)

AVAILABLE LITERATURE

- (a) PHYSICAL/CHEMICAL:
- (b) BIOLOGICAL/ECOLOGICAL:
- (c) SYNTHESES/REVIEWS: Day (1981h)
- (d) REPORTS/DOCUMENTS: Colloty et al. (2001), Harrison et al. (1998a), Harrison et al. (1998b)

NTLONYANE ESTUARY

LOCALITY: 32°11'39"S; 28°57'25"E REGION: Subtropical

CLASSIFICATION: Temporarily open/closed estuary INFORMATION: Poor

CONDITION: Good (Remarks: Estuary excellent but catchment in fair condition)

HEALTH (NBA ASSESSMENT): Blue (Good)

- (a) PHYSICAL/CHEMICAL:
- (b) BIOLOGICAL/ECOLOGICAL:
- (c) SYNTHESES/REVIEWS:
- (d) REPORTS/DOCUMENTS: Colloty et al. (2001), Harrison et al. (1998a), Harrison et al. (1998b)

NYUMBAZANA ESTUARY

LOCALITY: 32°11'16"S; 28°57'42"E REGION: Subtropical

CLASSIFICATION: Temporarily open/closed estuary INFORMATION: Nil

CONDITION: Excellent (Remarks: Much of the catchment under natural forest)

HEALTH (NBA ASSESSMENT): None

AVAILABLE LITERATURE

- (a) PHYSICAL/CHEMICAL:
- (b) BIOLOGICAL/ECOLOGICAL:
- (c) SYNTHESES/REVIEWS:
- (d) REPORTS/DOCUMENTS:

NKANYA ESTUARY

LOCALITY: 32°10'39"S; 28°58'34"E REGION: Subtropical

CLASSIFICATION: Temporarily open/closed estuary INFORMATION: Poor

CONDITION: Good (Remarks: Estuary excellent but catchment has extensive subsistence agriculture)

HEALTH (NBA ASSESSMENT): Blue (Good)

- (a) PHYSICAL/CHEMICAL:
- (b) BIOLOGICAL/ECOLOGICAL:
- (c) SYNTHESES/REVIEWS:
- (d) REPORTS/DOCUMENTS: Colloty et al. (2001), Harrison et al. (1998a), Harrison et al. (1998b)

SUNDWANA ESTUARY

LOCALITY: 32°10'23"S; 28°59'00"E REGION: Subtropical

CLASSIFICATION: Temporarily open/closed estuary INFORMATION: Nil

CONDITION: Excellent (Remarks: Nearby sand extraction for building might be a threat to estuarine health)

HEALTH (NBA ASSESSMENT): Dark blue (Excellent)

AVAILABLE LITERATURE

- (a) PHYSICAL/CHEMICAL:
- (b) BIOLOGICAL/ECOLOGICAL:
- (c) SYNTHESES/REVIEWS:
- (d) REPORTS/DOCUMENTS:

XHORHA/XORA/XHORA ESTUARY

LOCALITY: 32°09'30"S; 28°59'48"E REGION: Subtropical

CLASSIFICATION: Permanently open estuary INFORMATION: Poor

CONDITION: Good (Remarks: An exceptionally important system in need of further study)

HEALTH (NBA ASSESSMENT): Blue (Good)

- (a) PHYSICAL/CHEMICAL:
- (b) BIOLOGICAL/ECOLOGICAL:
- (c) SYNTHESES/REVIEWS:
- (d) REPORTS/DOCUMENTS: Colloty et al. (2001), Harrison et al. (1998a), Harrison et al. (1998b)

BULUNGULA ESTUARY

LOCALITY: 32°08'19"S; 29°00'39"E REGION: Subtropical

CLASSIFICATION: Temporarily open/closed estuary INFORMATION: Poor

CONDITION: Good (Remarks: Baseline studies urgently required)

HEALTH (NBA ASSESSMENT): Blue (Good)

AVAILABLE LITERATURE

- (a) PHYSICAL/CHEMICAL:
- (b) BIOLOGICAL/ECOLOGICAL:
- (c) SYNTHESES/REVIEWS:
- (d) REPORTS/DOCUMENTS: Colloty et al. (2001)

AMANZIMNYAMA ESTUARY

LOCALITY: 32°06'56"S; 29°02'02"E REGION: Subtropical

CLASSIFICATION: Temporarily open/closed estuary INFORMATION: Poor

CONDITION: Excellent (Remarks: Baseline studies urgently required)

HEALTH (NBA ASSESSMENT): Blue (Good)

- (a) PHYSICAL/CHEMICAL:
- (b) BIOLOGICAL/ECOLOGICAL:
- (c) SYNTHESES/REVIEWS:
- (d) REPORTS/DOCUMENTS: Colloty et al. (2001)

NQAKANQA ESTUARY

LOCALITY: 32° 5'55"S; 29° 3' 44"E	REGION: Subtropical
CLASSIFICATION: Temporarily open/closed estuary	INFORMATION: Nil
CONDITION: Good (Remarks: Threatened by development in	n the catchment and around the estuary)
HEALTH (NBA ASSESSMENT): Dark blue (Excellent)	
AVAILABLE LITEI	RATURE
(a) PHYSICAL/CHEMICAL:	
(b) BIOLOGICAL/ECOLOGICAL:	
(c) SYNTHESES/REVIEWS:	
(d) REPORTS/DOCUMENTS:	
NQAKANQANA ES	STUARY
LOCALITY: 32° 5'21"S; 29° 4' 8"E	REGION: Subtropical
CLASSIFICATION: Temporarily open/closed estuary	INFORMATION: Nil
CONDITION: Good (Remarks: Sand extraction along the estu	ary might affect estuary health)
HEALTH (NBA ASSESSMENT): Dark blue (Excellent)	
AVAILABLE LITE	RATURE
(a) PHYSICAL/CHEMICAL:	
(b) BIOLOGICAL/ECOLOGICAL:	
(c) SYNTHESES/REVIEWS:	

(d) REPORTS/DOCUMENTS:

MNCWASA ESTUARY

LOCALITY: 32°04'55"S; 29°04'34"E REGION: Subtropical

CLASSIFICATION: Temporarily open/closed estuary INFORMATION: Poor

CONDITION: Good (Remarks: Baseline studies urgently required)

HEALTH (NBA ASSESSMENT): Blue (Good)

AVAILABLE LITERATURE

- (a) PHYSICAL/CHEMICAL:
- (b) BIOLOGICAL/ECOLOGICAL:
- (c) SYNTHESES/REVIEWS:
- (d) REPORTS/DOCUMENTS: Colloty et al. (2001)

MPAKO ESTUARY

LOCALITY: 32°02'25"S; 29°06'27"E REGION: Subtropical

CLASSIFICATION: Temporarily open/closed estuary INFORMATION: Poor

CONDITION: Good (Remarks: Baseline studies urgently required)

HEALTH (NBA ASSESSMENT): Blue (Good)

- (a) PHYSICAL/CHEMICAL:
- (b) BIOLOGICAL/ECOLOGICAL:
- (c) SYNTHESES/REVIEWS:
- (d) REPORTS/DOCUMENTS: Colloty et al. (2001)

NENGA ESTUARY

LOCALITY: 31°59'04"S; 29°09'04"E REGION: Subtropical

CLASSIFICATION: Temporarily open/closed estuary INFORMATION: Poor

CONDITION: Good (Remarks: Estuary floodplain impacted by road and other infrastructural developments)

HEALTH (NBA ASSESSMENT): Green (Fair)

AVAILABLE LITERATURE

- (a) PHYSICAL/CHEMICAL:
- (b) BIOLOGICAL/ECOLOGICAL:
- (c) SYNTHESES/REVIEWS:
- (d) REPORTS/DOCUMENTS: Colloty et al. (2001), Harrison et al. (1998a), Harrison et al. (1998b)

MAPHUZI/MAPUZI ESTUARY

LOCALITY: 31°58′08"S; 29°10′07"E REGION: Subtropical

CLASSIFICATION: Temporarily open/closed estuary INFORMATION: Poor

CONDITION: Good (Remarks: This system is used by commercial fishermen as a ski boat launch site)

HEALTH (NBA ASSESSMENT): Blue (Good)

- (a) PHYSICAL/CHEMICAL:
- (b) BIOLOGICAL/ECOLOGICAL:
- (c) SYNTHESES/REVIEWS:
- (d) REPORTS/DOCUMENTS: Colloty et al. (2001), Harrison et al. (1998a), Harrison et al. (1998b)

MTHATHA/MTATA ESTUARY

LOCALITY: 31°57′08″S; 29°10′57″E REGION: Subtropical

CLASSIFICATION: Permanently open estuary INFORMATION: Moderate

CONDITION: Fair (Remarks: Water quality and catchment management issues need to be addressed)

HEALTH (NBA ASSESSMENT): Green (Fair)

AVAILABLE LITERATURE

- (a) PHYSICAL/CHEMICAL:
- (b) BIOLOGICAL/ECOLOGICAL: Plumstead (1984), Plumstead et al. (1989b), Robertson (1996)
- (c) SYNTHESES/REVIEWS: Adams et al. (2002)
- (d) REPORTS/DOCUMENTS: Colloty et al. (2001), Department of Water Affairs and Forestry (2000), Marais & Prinsloo (1980), Harrison et al. (1998a), Harrison et al. (1998b)

TSHANI ESTUARY

LOCALITY: 31°56'41"S; 29°12'32"E REGION: Subtropical

CLASSIFICATION: Temporarily open/closed estuary INFORMATION: Nil

CONDITION: Fair (Remarks: Extensive disturbance of the estuary floodplain and catchment)

HEALTH (NBA ASSESSMENT): Blue (Good)

- (a) PHYSICAL/CHEMICAL:
- (b) BIOLOGICAL/ECOLOGICAL:
- (c) SYNTHESES/REVIEWS:
- (d) REPORTS/DOCUMENTS:

MDUMBI ESTUARY

LOCALITY: 31°55'50"S; 29°12'58"E REGION: Subtropical

CLASSIFICATION: Permanently open estuary INFORMATION: Poor

CONDITION: Good (Remarks: Portion of the floodplain is used for subsistence agriculture)

HEALTH (NBA ASSESSMENT): Green (Good)

AVAILABLE LITERATURE

(a) PHYSICAL/CHEMICAL:

(b) BIOLOGICAL/ECOLOGICAL: Robertson (1996)

(c) SYNTHESES/REVIEWS:

(d) REPORTS/DOCUMENTS: Colloty et al. (2001), Harrison et al. (1998a), Harrison et al. (1998b)

LWANDILANA ESTUARY

LOCALITY: 31°53'46"S; 29°14'39"E REGION: Subtropical

CLASSIFICATION: Temporarily open/closed estuary INFORMATION: Poor

CONDITION: Good (Remarks: Baseline studies urgently required)

HEALTH (NBA ASSESSMENT): Dark blue (Excellent)

- (a) PHYSICAL/CHEMICAL:
- (b) BIOLOGICAL/ECOLOGICAL:
- (c) SYNTHESES/REVIEWS:
- (d) REPORTS/DOCUMENTS: Colloty et al. (2001)

LWANDILE ESTUARY

LOCALITY: 31°53'25"S; 29°14'48"E REGION: Subtropical

CLASSIFICATION: Temporarily open/closed estuary INFORMATION: Poor

CONDITION: Good (Remarks: Baseline studies urgently required)

HEALTH (NBA ASSESSMENT): Blue (Good)

AVAILABLE LITERATURE

- (a) PHYSICAL/CHEMICAL:
- (b) BIOLOGICAL/ECOLOGICAL:
- (c) SYNTHESES/REVIEWS:
- (d) REPORTS/DOCUMENTS: Colloty et al. (2001)

MTAKATYE/MTHAKATYE ESTUARY

LOCALITY: 31°51'30"S; 29°16'19"E REGION: Subtropical

CLASSIFICATION: Permanently open estuary INFORMATION: Poor

CONDITION: Excellent (Remarks: Baseline studies urgently required)

HEALTH (NBA ASSESSMENT): Blue (Good)

- (a) PHYSICAL/CHEMICAL:
- (b) BIOLOGICAL/ECOLOGICAL:
- (c) SYNTHESES/REVIEWS:
- (d) REPORTS/DOCUMENTS: Colloty et al. (2001)

HLULEKA/MAJUSINI ESTUARY

LOCALITY: 31°49'36"S; 29°18'09"E REGION: Subtropical

CLASSIFICATION: Temporarily open/closed estuary INFORMATION: Poor

CONDITION: Good (Remarks: Baseline studies urgently required)

HEALTH (NBA ASSESSMENT): Blue (Good)

AVAILABLE LITERATURE

- (a) PHYSICAL/CHEMICAL:
- (b) BIOLOGICAL/ECOLOGICAL:
- (c) SYNTHESES/REVIEWS:
- (d) REPORTS/DOCUMENTS: Colloty et al. (2001)

MNENU ESTUARY

LOCALITY: 31°48'27"S; 29°19'41"E REGION: Subtropical

CLASSIFICATION: Temporarily open/closed estuary INFORMATION: Poor

CONDITION: Good (Remarks: Baseline studies urgently required)

HEALTH (NBA ASSESSMENT): Green (Good)

- (a) PHYSICAL/CHEMICAL:
- (b) BIOLOGICAL/ECOLOGICAL:
- (c) SYNTHESES/REVIEWS:
- (d) REPORTS/DOCUMENTS: Colloty et al. (2001)

MTONGA ESTUARY

LOCALITY: 31°47'31"S; 29°20'54"E REGION: Subtropical

CLASSIFICATION: Temporarily open/closed estuary INFORMATION: Poor

CONDITION: Good (Remarks: Baseline studies urgently required)

HEALTH (NBA ASSESSMENT): Blue (Good)

AVAILABLE LITERATURE

- (a) PHYSICAL/CHEMICAL:
- (b) BIOLOGICAL/ECOLOGICAL:
- (c) SYNTHESES/REVIEWS:
- (d) REPORTS/DOCUMENTS: Colloty et al. (2001)

MPANDE ESTUARY

LOCALITY: 31°45'42"S; 29°21'27"E REGION: Subtropical

CLASSIFICATION: Temporarily open/closed estuary INFORMATION: Poor

CONDITION: Good (Remarks: Some of the floodplain has been used for subsistence agriculture)

HEALTH (NBA ASSESSMENT): Blue (Good)

- (a) PHYSICAL/CHEMICAL:
- (b) BIOLOGICAL/ECOLOGICAL:
- (c) SYNTHESES/REVIEWS:
- (d) REPORTS/DOCUMENTS: Colloty et al. (2001), Harrison et al. (1998a), Harrison et al. (1998b)

SINANGWANA ESTUARY

LOCALITY: 31°45'02"S; 29°22'11"E REGION: Subtropical

CLASSIFICATION: Temporarily open/closed estuary INFORMATION: Poor

CONDITION: Good (Remarks: Some of the floodplain has been used for subsistence agriculture)

HEALTH (NBA ASSESSMENT): Blue (Good)

AVAILABLE LITERATURE

- (a) PHYSICAL/CHEMICAL:
- (b) BIOLOGICAL/ECOLOGICAL:
- (c) SYNTHESES/REVIEWS:
- (d) REPORTS/DOCUMENTS: Colloty et al. (2001), Harrison et al. (1998a), Harrison et al. (1998b)

MNGAZANA ESTUARY

LOCALITY: 31°41'29"S; 29°25'24"E REGION: Subtropical

CLASSIFICATION: Permanently open estuary INFORMATION: Good

CONDITION: Good (Remarks: Diverse flora and fauna contribute to great conservation potential)

HEALTH (NBA ASSESSMENT): Blue (Good)

- (a) PHYSICAL/CHEMICAL: Dye (1983a), Emmerson (2005), Mlangeni (2007)
- (b) BIOLOGICAL/ECOLOGICAL: Branch & Grindley (1979), Dayimani (2002), Deyzel (2004), Dye (1979), Dye (1983b), Dye (1983c), Emmerson (1990), Emmerson & McGwynne (1992), Emmerson & Ndenze (2007), Grant (2007), Mbande (2003), Mbande et al. (2004), Mbande et al. (2005), Rajkaran (2004), Rajkaran & Adams (2007), Rajkaran & Adams (2010), Rajkaran & Adams (2012), Rajkaran et al. (2004), Skillicorn (2007), Thwala (2004), Wooldridge (1977)
- (c) SYNTHESES/REVIEWS: Branch (1976), Day (1981h)
- (d) REPORTS/DOCUMENTS: Colloty et al. (2001), Connell et al. (1978e), Connell et al. (1980a), Harrison et al. (1998a), Harrison et al. (1998b)

MNGAZI ESTUARY

LOCALITY: 31°40'32"S; 29°27'40"E REGION: Subtropical

CLASSIFICATION: Temporarily open/closed estuary INFORMATION: Moderate

CONDITION: Good (Remarks: Coastal resort of Umngazi River Bungalows situated at the mouth)

HEALTH (NBA ASSESSMENT): Green (Fair)

AVAILABLE LITERATURE

(a) PHYSICAL/CHEMICAL: Taljaard et al. (1997)

(b) BIOLOGICAL/ECOLOGICAL: Bowd et al. (2012), Grant (2007), Mbande (2003), Mbande et al. (2004), Mbande et al. (2005), Mlangeni (2007), Snow & Adams (2006), Wooldridge & Deyzel (2012)

(c) SYNTHESES/REVIEWS:

(d) REPORTS/DOCUMENTS: Colloty et al. (2001), Harrison et al. (1998a), Harrison et al. (1998b)

BULOLO ESTUARY

LOCALITY: 31°39'00"S; 29°31'04"E REGION: Subtropical

CLASSIFICATION: Temporarily open/closed estuary INFORMATION: Poor

CONDITION: Good (Remarks: Two traffic causeways traverse the system)

HEALTH (NBA ASSESSMENT): Blue (Good)

- (a) PHYSICAL/CHEMICAL:
- (b) BIOLOGICAL/ECOLOGICAL: Robertson (1996), Whitfield (1979)
- (c) SYNTHESES/REVIEWS:
- (d) REPORTS/DOCUMENTS: Colloty et al. (2001), Harrison et al. (1998a), Harrison et al. (1998b)

MTHAMBANE/MTAMBANE ESTUARY

LOCALITY: 31°38'52"S; 29°31'14"E REGION: Subtropical

CLASSIFICATION: Temporarily open/closed estuary INFORMATION: Poor

CONDITION: Good (Remarks: Camp site and caravan park situated on the estuary floodplain)

HEALTH (NBA ASSESSMENT): Blue (Good)

AVAILABLE LITERATURE

(a) PHYSICAL/CHEMICAL:

(b) BIOLOGICAL/ECOLOGICAL: Whitfield (1979)

(c) SYNTHESES/REVIEWS:

(d) REPORTS/DOCUMENTS: Colloty et al. (2001), Harrison et al. (1998a), Harrison et al. (1998b)

MZIMVUBU ESTUARY

LOCALITY: 31°37′18″S; 29°33′04″E REGION: Subtropical

CLASSIFICATION: River mouth INFORMATION: Poor

CONDITION: Fair (Remarks: System suffers from excessive siltation due to poor catchment management)

HEALTH (NBA ASSESSMENT): Green (Fair)

AVAILABLE LITERATURE

(a) PHYSICAL/CHEMICAL: Taljaard et al. (1997)

(b) BIOLOGICAL/ECOLOGICAL: Robertson (1996)

(c) SYNTHESES/REVIEWS: Day (1981h)

 $(d)\ REPORTS/DOCUMENTS:\ Colloty\ et\ al.\ (2001),\ Connell\ et\ al.\ (1978d),\ Connell\ et\ al.\ (1980a),\ Harrison\ et\ Advantage (1980a),$

al. (1998a), Harrison et al. (1998b)

NTLUPHENI/NTLUPENI ESTUARY

LOCALITY: 31°36'30"S; 29°34'51"E REGION: Subtropical

CLASSIFICATION: Temporarily open/closed estuary INFORMATION: Poor

CONDITION: Excellent (Remarks: This estuary is a popular recreational venue for the local community)

HEALTH (NBA ASSESSMENT): Blue (Good)

AVAILABLE LITERATURE

- (a) PHYSICAL/CHEMICAL:
- (b) BIOLOGICAL/ECOLOGICAL:
- (c) SYNTHESES/REVIEWS:
- (d) REPORTS/DOCUMENTS: Colloty et al. (2001), Harrison et al. (1998a), Harrison et al. (1998b)

NKODUSWENI ESTUARY

LOCALITY: 31°35'36"S; 29°36'28"E REGION: Subtropical

CLASSIFICATION: Temporarily open/closed estuary INFORMATION: Poor

CONDITION: Fair (Remarks: Baseline studies urgently required)

HEALTH (NBA ASSESSMENT): Blue (Good)

- (a) PHYSICAL/CHEMICAL:
- (b) BIOLOGICAL/ECOLOGICAL:
- (c) SYNTHESES/REVIEWS:
- (d) REPORTS/DOCUMENTS: Colloty et al. (2001)

MNTAFUFU ESTUARY

LOCALITY: 31°33'49"S; 29°38'10"E REGION: Subtropical

CLASSIFICATION: Permanently open estuary INFORMATION: Poor

CONDITION: Good (Remarks: Wide variety of natural habitats makes this a very valuable estuary)

HEALTH (NBA ASSESSMENT): Blue (Good)

AVAILABLE LITERATURE

(a) PHYSICAL/CHEMICAL: Taljaard et al. (1997)

(b) BIOLOGICAL/ECOLOGICAL: Plumstead (1984), Plumstead et al. (1991)

(c) SYNTHESES/REVIEWS:

(d) REPORTS/DOCUMENTS: Colloty et al. (2001), Harrison et al. (1998a), Harrison et al. (1998b)

INGO ESTUARY

LOCALITY: 31°32'56.92"S; 29°39'38.90"E REGION: Subtropical

CLASSIFICATION: Temporarily open/closed estuary INFORMATION: Nil

CONDITION: Excellent (Remarks: Baselines studies urgently required)

HEALTH (NBA ASSESSMENT): None

- (a) PHYSICAL/CHEMICAL:
- (b) BIOLOGICAL/ECOLOGICAL:
- (c) SYNTHESES/REVIEWS:
- (d) REPORTS/DOCUMENTS:

MZINTLAVA ESTUARY

LOCALITY: 31°31'19"S; 29°41'23"E REGION: Subtropical

CLASSIFICATION: Permanently open estuary INFORMATION: Poor

CONDITION: Good (Remarks: Baselines studies urgently required)

HEALTH (NBA ASSESSMENT): Blue (Good)

AVAILABLE LITERATURE

- (a) PHYSICAL/CHEMICAL:
- (b) BIOLOGICAL/ECOLOGICAL:
- (c) SYNTHESES/REVIEWS:
- (d) REPORTS/DOCUMENTS: Colloty et al. (2001)

MZIMPUNZI/UMZIMPUNZI ESTUARY

LOCALITY: 31°28'44"S; 29°43'18"E REGION: Subtropical

CLASSIFICATION: Temporarily open/closed estuary INFORMATION: Poor

CONDITION: Good (Remarks: Baseline studies urgently required)

HEALTH (NBA ASSESSMENT): Blue (Good)

- (a) PHYSICAL/CHEMICAL:
- (b) BIOLOGICAL/ECOLOGICAL:
- (c) SYNTHESES/REVIEWS:
- (d) REPORTS/DOCUMENTS: Colloty et al. (2001)

MBOTYI ESTUARY

LOCALITY: 31°27'57"S; 29°44'06"E REGION: Subtropical

CLASSIFICATION: Temporarily open/closed estuary INFORMATION: Poor

CONDITION: Good (Remarks: Baseline studies urgently required)

HEALTH (NBA ASSESSMENT): Blue (Good)

AVAILABLE LITERATURE

(a) PHYSICAL/CHEMICAL:

(b) BIOLOGICAL/ECOLOGICAL: Wooldridge (1974)

(c) SYNTHESES/REVIEWS:

(d) REPORTS/DOCUMENTS: Colloty et al. (2001)

MKHOZI/MKOZI ESTUARY

LOCALITY: 31°26'49"S; 29°45'46"E REGION: Subtropical

CLASSIFICATION: Temporarily open/closed estuary INFORMATION: Poor

CONDITION: Excellent (Remarks: Baseline studies urgently required)

HEALTH (NBA ASSESSMENT): Dark blue (Excellent)

- (a) PHYSICAL/CHEMICAL:
- (b) BIOLOGICAL/ECOLOGICAL:
- (c) SYNTHESES/REVIEWS:
- (d) REPORTS/DOCUMENTS: Colloty et al. (2001)

SIKATSHA ESTUARY

LOCALITY: 31°26'41"S; 29°46'06"E REGION: Subtropical

CLASSIFICATION: Temporarily open/closed estuary INFORMATION: Poor

CONDITION: Excellent (Remarks: Baseline studies urgently required)

HEALTH (NBA ASSESSMENT): Dark blue (Excellent)

AVAILABLE LITERATURE

- (a) PHYSICAL/CHEMICAL:
- (b) BIOLOGICAL/ECOLOGICAL:
- (c) SYNTHESES/REVIEWS:
- (d) REPORTS/DOCUMENTS: Colloty et al. (2001)

LUPHATHANA/LUPATANA ESTUARY

LOCALITY: 31°25'26"S; 29°51'03"E REGION: Subtropical

CLASSIFICATION: Temporarily open/closed estuary INFORMATION: Poor

CONDITION: Excellent (Remarks: Baseline studies urgently required)

HEALTH (NBA ASSESSMENT): Dark blue (Excellent)

- (a) PHYSICAL/CHEMICAL:
- (b) BIOLOGICAL/ECOLOGICAL:
- (c) SYNTHESES/REVIEWS:
- (d) REPORTS/DOCUMENTS: Colloty et al. (2001)

MKWENI ESTUARY

LOCALITY: 31°24'12"S; 29°52'28"E REGION: Subtropical

CLASSIFICATION: Temporarily open/closed estuary INFORMATION: Poor

CONDITION: Good (Remarks: Baseline studies urgently required)

HEALTH (NBA ASSESSMENT): Dark blue (Excellent)

AVAILABLE LITERATURE

(a) PHYSICAL/CHEMICAL:

(b) BIOLOGICAL/ECOLOGICAL: Robertson (1996)

(c) SYNTHESES/REVIEWS:

(d) REPORTS/DOCUMENTS: Colloty et al. (2001)

MSIKABA ESTUARY

LOCALITY: 31°19'13"S; 29°57'56"E REGION: Subtropical

CLASSIFICATION: Permanently open estuary INFORMATION: Poor

CONDITION: Excellent (Remarks: Forms the southern boundary of the Mkambati Nature Reserve)

HEALTH (NBA ASSESSMENT): Dark blue (Excellent)

- (a) PHYSICAL/CHEMICAL:
- (b) BIOLOGICAL/ECOLOGICAL: Blaber et al. (1974), Robertson (1996), Wooldridge (1974), Wooldridge (1976)
- (c) SYNTHESES/REVIEWS: Day (1981h)
- (d) REPORTS/DOCUMENTS: Colloty et al. (2001), Harrison et al. (1998a), Harrison et al. (1998b)

MGWEGWE ESTUARY

LOCALITY: 31°17'13"S; 30°00'42"E REGION: Subtropical

CLASSIFICATION: Temporarily open/closed estuary INFORMATION: Poor

CONDITION: Excellent (Remarks: Situated within the Mkambati Nature Reserve)

HEALTH (NBA ASSESSMENT): Dark blue (Excellent)

AVAILABLE LITERATURE

- (a) PHYSICAL/CHEMICAL:
- (b) BIOLOGICAL/ECOLOGICAL:
- (c) SYNTHESES/REVIEWS:
- (d) REPORTS/DOCUMENTS: Colloty et al. (2001), Harrison et al. (1998a), Harrison et al. (1998b)

MTHENTU/MTENTU ESTUARY

LOCALITY: 31°14'53"S; 30°02'49"E REGION: Subtropical

CLASSIFICATION: Permanently open estuary INFORMATION: Poor

CONDITION: Excellent (Remarks: Forms the northern boundary of the Mkambati Nature Reserve)

HEALTH (NBA ASSESSMENT): Dark blue (Excellent)

- (a) PHYSICAL/CHEMICAL:
- (b) BIOLOGICAL/ECOLOGICAL: Connell (1974)
- (c) SYNTHESES/REVIEWS: Day (1981h)
- (d) REPORTS/DOCUMENTS: Coastal & Environmental Services (2009), Colloty et al. (2001), Connell et al. (1980a), Harrison et al. (1998a), Harrison et al. (1998b)

SIKOMBE ESTUARY

LOCALITY: 31°13'12"S; 30°04'09"E REGION: Subtropical

CLASSIFICATION: Temporarily open/closed estuary INFORMATION: Poor

CONDITION: Good (Remarks: Extensive erosional area on north bank may threaten estuary)

HEALTH (NBA ASSESSMENT): Dark blue (Excellent)

AVAILABLE LITERATURE

- (a) PHYSICAL/CHEMICAL:
- (b) BIOLOGICAL/ECOLOGICAL:
- (c) SYNTHESES/REVIEWS:
- (d) REPORTS/DOCUMENTS: Colloty et al. (2001)

KWANYANA ESTUARY

LOCALITY: 31°11'10"S; 30°06'17"E REGION: Subtropical

CLASSIFICATION: Temporarily open/closed estuary INFORMATION: Poor

CONDITION: Good (Remarks: Baseline studies urgently required)

HEALTH (NBA ASSESSMENT): Blue (Good)

- (a) PHYSICAL/CHEMICAL:
- (b) BIOLOGICAL/ECOLOGICAL:
- (c) SYNTHESES/REVIEWS:
- (d) REPORTS/DOCUMENTS: Colloty et al. (2001)

MNYAMENI ESTUARY

LOCALITY: 31°09'03"S; 30°08'05"E REGION: Subtropical

CLASSIFICATION: Temporarily open/closed estuary INFORMATION: Poor

CONDITION: Good (Remarks: Baseline studies urgently required)

HEALTH (NBA ASSESSMENT): Blue (Good)

AVAILABLE LITERATURE

- (a) PHYSICAL/CHEMICAL:
- (b) BIOLOGICAL/ECOLOGICAL:
- (c) SYNTHESES/REVIEWS:
- (d) REPORTS/DOCUMENTS: Colloty et al. (2001)

MNYAMENANA ESTUARY

LOCALITY: 31° 8'49"S; 30° 8'33"E REGION: Subtropical

CLASSIFICATION: Temporarily open/closed estuary INFORMATION: Nil

CONDITION: Excellent (Remarks: Baseline studies urgently required)

HEALTH (NBA ASSESSMENT): None

- (a) PHYSICAL/CHEMICAL:
- (b) BIOLOGICAL/ECOLOGICAL:
- (c) SYNTHESES/REVIEWS:
- (d) REPORTS/DOCUMENTS:

MPAHLANYANA ESTUARY

LOCALITY: 31°07'27"S; 30°09'38"E REGION: Subtropical

CLASSIFICATION: Temporarily open/closed estuary INFORMATION: Poor

CONDITION: Good (Remarks: Baseline studies urgently required)

HEALTH (NBA ASSESSMENT): Blue (Good)

AVAILABLE LITERATURE

- (a) PHYSICAL/CHEMICAL:
- (b) BIOLOGICAL/ECOLOGICAL:
- (c) SYNTHESES/REVIEWS:
- (d) REPORTS/DOCUMENTS: Colloty et al. (2001)

MPAHLANE ESTUARY

LOCALITY: 31°07'11"S; 30°09'53"E REGION: Subtropical

CLASSIFICATION: Temporarily open/closed estuary INFORMATION: Poor

CONDITION: Excellent (Remarks: Baseline studies urgently required)

HEALTH (NBA ASSESSMENT): Blue (Good)

- (a) PHYSICAL/CHEMICAL:
- (b) BIOLOGICAL/ECOLOGICAL:
- (c) SYNTHESES/REVIEWS:
- (d) REPORTS/DOCUMENTS: Colloty et al. (2001)

MZAMBA ESTUARY

LOCALITY: 31°06'30"S; 30°10'31"E REGION: Subtropical

CLASSIFICATION: Permanently open estuary INFORMATION: Poor

CONDITION: Good (Remarks: Water quality issues need to be addressed)

HEALTH (NBA ASSESSMENT): Blue (Good)

AVAILABLE LITERATURE

(a) PHYSICAL/CHEMICAL: Klinger & Kennedy (1980)

(b) BIOLOGICAL/ECOLOGICAL: Plumstead (1984), Plumstead et al. (1991), Robertson (1996)

(c) SYNTHESES/REVIEWS:

(d) REPORTS/DOCUMENTS: Colloty et al. (2001), Begg (1986a), Harrison et al. (1998a), Harrison et al. (1998b)

MTENTWANA ESTUARY

LOCALITY: 31°05'21"S; 30°11'08"E REGION: Subtropical

CLASSIFICATION: Temporarily open/closed estuary INFORMATION: Poor

CONDITION: Good (Remarks: Infrastructural developments by Wild Coast Sun Hotel)

HEALTH (NBA ASSESSMENT): Green (Fair)

- (a) PHYSICAL/CHEMICAL: Klinger & Kennedy (1980)
- (b) BIOLOGICAL/ECOLOGICAL:
- (c) SYNTHESES/REVIEWS:
- (d) REPORTS/DOCUMENTS: Colloty et al. (2001), Harrison et al. (1998a), Harrison et al. (1998b)

MTHAMVUNA/MTAMVUNA ESTUARY

LOCALITY: 31°04'56"S; 30°11'39"E REGION: Subtropical

CLASSIFICATION: Temporarily open/closed estuary INFORMATION: Moderate

CONDITION: Good (Remarks: Northern bank forms part of the Mtamvuna Nature Reserve)

HEALTH (NBA ASSESSMENT): Blue (Good)

AVAILABLE LITERATURE

(a) PHYSICAL/CHEMICAL: Cooper (1993a), Hemens et al. (1986), National Research Institute for Oceanology (1981a)

- (b) BIOLOGICAL/ECOLOGICAL: Begg (1984a), Robertson (1996)
- (c) SYNTHESES/REVIEWS: Begg (1978), Cooper et al. (1994a)
- (d) REPORTS/DOCUMENTS: Cooper et al. (1993a), Cooper et al. (1993b), Hemens et al. (1975h)

ZOLWANE ESTUARY

LOCALITY: 31°04'31"S; 30°12'18"E REGION: Subtropical

CLASSIFICATION: Temporarily open/closed estuary INFORMATION: Poor

CONDITION: Good (Remarks: Private ownership with definite conservation potential)

HEALTH (NBA ASSESSMENT): Blue (Good)

- (a) PHYSICAL/CHEMICAL:
- (b) BIOLOGICAL/ECOLOGICAL: Begg (1984a)
- (c) SYNTHESES/REVIEWS: Begg (1978), Cooper et al. (1994a)
- (d) REPORTS/DOCUMENTS: Cooper et al. (1993a), Cooper et al. (1993b)

SANDLUNDLU ESTUARY

LOCALITY: 31°02'32"S; 30°13'43"E REGION: Subtropical

CLASSIFICATION: Temporarily open/closed estuary INFORMATION: Poor

CONDITION: Fair (Remarks: Private ownership with dune conservation potential)

HEALTH (NBA ASSESSMENT): Green (Fair)

AVAILABLE LITERATURE

(a) PHYSICAL/CHEMICAL:

(b) BIOLOGICAL/ECOLOGICAL: Begg (1984a)

(c) SYNTHESES/REVIEWS: Begg (1978), Cooper et al. (1994a)

(d) REPORTS/DOCUMENTS: Cooper et al. (1993a), Cooper et al. (1993b)

KU-BOBOYI ESTUARY

LOCALITY: 31°02'02"S; 30°14'12"E REGION: Subtropical

CLASSIFICATION: Temporarily open/closed estuary INFORMATION: Poor

CONDITION: Fair (Remarks: Impact of sugar cane cultivation on this estuary needs attention)

HEALTH (NBA ASSESSMENT): Blue (Good)

AVAILABLE LITERATURE

(a) PHYSICAL/CHEMICAL:

(b) BIOLOGICAL/ECOLOGICAL: Begg (1984a)

(c) SYNTHESES/REVIEWS: Begg (1978), Cooper et al. (1994a), Turpie et al. (2002)

THONGAZI/TONGAZI ESTUARY

LOCALITY: 31°00'38"S; 30°15'31"E REGION: Subtropical

CLASSIFICATION: Temporarily open/closed estuary INFORMATION: Poor

CONDITION: Fair (Remarks: Catchment dominated by both urban and rural settlements)

HEALTH (NBA ASSESSMENT): Blue (Good)

AVAILABLE LITERATURE

(a) PHYSICAL/CHEMICAL:

(b) BIOLOGICAL/ECOLOGICAL: Begg (1984a)

(c) SYNTHESES/REVIEWS: Begg (1978), Cooper et al. (1994a)

(d) REPORTS/DOCUMENTS: Cooper et al. (1993a), Cooper et al. (1993b)

KHANDANDLOVU/KANDANDHLOVU ESTUARY

LOCALITY: 30°59'48"S; 30°16'07"E REGION: Subtropical

CLASSIFICATION: Temporarily open/closed estuary INFORMATION: Poor

CONDITION: Fair (Remarks: Siltation from banana plantations requires attention)

HEALTH (NBA ASSESSMENT): Blue (Good)

AVAILABLE LITERATURE

(a) PHYSICAL/CHEMICAL:

(b) BIOLOGICAL/ECOLOGICAL: Begg (1984a)

(c) SYNTHESES/REVIEWS: Begg (1978), Cooper et al. (1994a)

MPENJATI ESTUARY

LOCALITY: 30°58'21"S; 30°17'02"E REGION: Subtropical

CLASSIFICATION: Temporarily open/closed estuary INFORMATION: Moderate

CONDITION: Fair (Remarks: Has conservation potential)

HEALTH (NBA ASSESSMENT): Blue (Good)

AVAILABLE LITERATURE

- (a) PHYSICAL/CHEMICAL:
- (b) BIOLOGICAL/ECOLOGICAL: Anandraj (2008), Anandraj et al. (2007), Anandraj et al. (2008), Begg (1984a), Kibirige (2002), Kibirige & Perissinotto (2003a), Kibirige & Perissinotto (2003b), Kibirige et al. (2002), Kibirige et al. (2003), Perissinotto et al. (2002)
- (c) SYNTHESES/REVIEWS: Begg (1978), Cooper et al. (1994a)
- (d) REPORTS/DOCUMENTS: Cooper et al. (1993a), Cooper et al. (1993b), National Research Institute for Oceanology (1986c)

MHLANGANKULU/UMHLANGANKULU ESTUARY

LOCALITY: 30°56'40"S; 30°18'10"E REGION: Subtropical

CLASSIFICATION: Temporarily open/closed estuary INFORMATION: Poor

CONDITION: Fair (Remarks: Estuary forms part of the San Lameer holiday resort)

HEALTH (NBA ASSESSMENT): Green (Fair)

- (a) PHYSICAL/CHEMICAL:
- (b) BIOLOGICAL/ECOLOGICAL: Begg (1984a)
- (c) SYNTHESES/REVIEWS: Begg (1978), Cooper et al. (1994a)
- (d) REPORTS/DOCUMENTS: Cooper et al. (1993a), Cooper et al. (1993b), Council for Scientific and Industrial Research (1990b)

KHABA/KABA ESTUARY

LOCALITY: 30°56'07"S; 30°18'30"E REGION: Subtropical

CLASSIFICATION: Temporarily open/closed estuary INFORMATION: Poor

CONDITION: Fair (Remarks: The system is adversely affected by weir construction and siltation)

HEALTH (NBA ASSESSMENT): Blue (Good)

AVAILABLE LITERATURE

(a) PHYSICAL/CHEMICAL:

(b) BIOLOGICAL/ECOLOGICAL: Begg (1984a)

(c) SYNTHESES/REVIEWS: Begg (1978), Cooper et al. (1994a)

(d) REPORTS/DOCUMENTS: Cooper et al. (1993a), Cooper et al. (1993b)

MBIZANA ESTUARY

LOCALITY: 30°54'34"S; 30°20'02"E REGION: Subtropical

CLASSIFICATION: Temporarily open/closed estuary INFORMATION: Poor

CONDITION: Fair (Remarks: Siltation of the estuary is a major problem)

HEALTH (NBA ASSESSMENT): Blue (Good)

- (a) PHYSICAL/CHEMICAL:
- (b) BIOLOGICAL/ECOLOGICAL: Begg (1984a)
- (c) SYNTHESES/REVIEWS: Begg (1978), Cooper et al. (1994a)
- (d) REPORTS/DOCUMENTS: Cooper et al. (1993a), Cooper et al. (1993b), National Research Institute for Oceanology (1984a)

MVUTSHINI ESTUARY

LOCALITY: 30°53'37"S; 30°20'50"E REGION: Subtropical

CLASSIFICATION: Temporarily open/closed estuary INFORMATION: Poor

CONDITION: Fair (Remarks: Important recreational area)

HEALTH (NBA ASSESSMENT): Green (Fair)

AVAILABLE LITERATURE

(a) PHYSICAL/CHEMICAL:

(b) BIOLOGICAL/ECOLOGICAL: Begg (1984a)

(c) SYNTHESES/REVIEWS: Begg (1978), Cooper et al. (1994a)

(d) REPORTS/DOCUMENTS: Cooper et al. (1993a), Cooper et al. (1993b)

BILANHLOLO ESTUARY

LOCALITY: 30°53'21"S; 30°20'58"E REGION: Subtropical

CLASSIFICATION: Temporarily open/closed estuary INFORMATION: Poor

CONDITION: Fair (Remarks: Important recreational area)

HEALTH (NBA ASSESSMENT): Green (Fair)

AVAILABLE LITERATURE

(a) PHYSICAL/CHEMICAL:

(b) BIOLOGICAL/ECOLOGICAL: Begg (1984a)

(c) SYNTHESES/REVIEWS: Begg (1978), Cooper et al. (1994a)

UVUZANA ESTUARY

LOCALITY: 30°52'40"S; 30°21'32"E REGION: Subtropical

CLASSIFICATION: Temporarily open/closed estuary INFORMATION: Poor

CONDITION: Fair (Remarks: Siltation of estuary a major problem)

HEALTH (NBA ASSESSMENT): Green (Fair)

AVAILABLE LITERATURE

(a) PHYSICAL/CHEMICAL:

(b) BIOLOGICAL/ECOLOGICAL: Begg (1984a)

(c) SYNTHESES/REVIEWS: Begg (1978), Cooper et al. (1994a)

(d) REPORTS/DOCUMENTS: Cooper et al. (1993a), Cooper et al. (1993b)

KONGWENI ESTUARY

LOCALITY: 30°51'39"S; 30°22'19"E REGION: Subtropical

CLASSIFICATION: Temporarily open/closed estuary INFORMATION: Poor

CONDITION: Poor (Remarks: Surrounded by urban area and highly disturbed)

HEALTH (NBA ASSESSMENT): Green (Fair)

AVAILABLE LITERATURE

(a) PHYSICAL/CHEMICAL:

(b) BIOLOGICAL/ECOLOGICAL: Begg (1984a), Cooper et al. (1994a)

(c) SYNTHESES/REVIEWS: Begg (1978)

UVONGO/VUNGU ESTUARY

LOCALITY: 30°50'07"S; 30°23'45"E REGION: Subtropical

CLASSIFICATION: Temporarily open/closed estuary INFORMATION: Poor

CONDITION: Poor (Remarks: High aesthetic and recreational value)

HEALTH (NBA ASSESSMENT): Blue (Good)

AVAILABLE LITERATURE

(a) PHYSICAL/CHEMICAL: Smakhtin (2004)

(b) BIOLOGICAL/ECOLOGICAL: Begg (1984a)

(c) SYNTHESES/REVIEWS: Begg (1978), Cooper et al. (1994a)

(d) REPORTS/DOCUMENTS: Cooper et al. (1993a), Cooper et al. (1993b)

MHLANGENI ESTUARY

LOCALITY: 30°49'06"S; 30°24'22"E REGION: Subtropical

CLASSIFICATION: Temporarily open/closed estuary INFORMATION: Poor

CONDITION: Fair (Remarks: Highly disturbed but important recreational value)

HEALTH (NBA ASSESSMENT): Green (Fair)

AVAILABLE LITERATURE

(a) PHYSICAL/CHEMICAL:

(b) BIOLOGICAL/ECOLOGICAL: Begg (1984a)

(c) SYNTHESES/REVIEWS: Begg (1978), Cooper et al. (1994a)

ZOTSHA ESTUARY

LOCALITY: 30°47'17"S; 30°25'25"E REGION: Subtropical

CLASSIFICATION: Temporarily open/closed estuary INFORMATION: Poor

CONDITION: Fair (Remarks: An important estuarine system on the KwaZulu-Natal south coast)

HEALTH (NBA ASSESSMENT): Green (Fair)

AVAILABLE LITERATURE

(a) PHYSICAL/CHEMICAL:

(b) BIOLOGICAL/ECOLOGICAL: Begg (1984a), Harrison (1993), Harrison & Cooper (1991), Harrison & Whitfield (1995)

(c) SYNTHESES/REVIEWS: Begg (1978), Cooper et al. (1994a)

(d) REPORTS/DOCUMENTS: Cooper et al. (1993a), Cooper et al. (1993b)

BOBOYI ESTUARY

LOCALITY: 30°46'13"S; 30°26'22"E REGION: Subtropical

CLASSIFICATION: Temporarily open/closed estuary INFORMATION: Poor

CONDITION: Fair (Remarks: Catchment in poor condition)

HEALTH (NBA ASSESSMENT): Green (Fair)

AVAILABLE LITERATURE

(a) PHYSICAL/CHEMICAL:

(b) BIOLOGICAL/ECOLOGICAL: Begg (1984a)

(c) SYNTHESES/REVIEWS: Begg (1978), Cooper et al. (1994a)

IMBANGO/MBANGO ESTUARY

LOCALITY: 30°45'24"S; 30°26'54"E **REGION: Subtropical**

CLASSIFICATION: Temporarily open/closed estuary INFORMATION: Poor

CONDITION: Poor (Remarks: Catchment in poor condition)

HEALTH (NBA ASSESSMENT): Brown (Poor)

AVAILABLE LITERATURE

(a) PHYSICAL/CHEMICAL:

(b) BIOLOGICAL/ECOLOGICAL: Begg (1984a)

(c) SYNTHESES/REVIEWS: Begg (1978), Cooper et al. (1994a)

(d) REPORTS/DOCUMENTS: Cooper et al. (1993a), Cooper et al. (1993b)

MZIMKHULU/MZIMKULU ESTUARY

LOCALITY: 30°44'23"S; 30°27'32"E **REGION: Subtropical**

INFORMATION: Poor CLASSIFICATION: Permanently open estuary

CONDITION: Poor (Remarks: Water pollution and siltation are major problems)

HEALTH (NBA ASSESSMENT): Green (Fair)

AVAILABLE LITERATURE

(a) PHYSICAL/CHEMICAL:

(b) BIOLOGICAL/ECOLOGICAL: Begg (1984a)

(c) SYNTHESES/REVIEWS: Begg (1978), Cooper et al. (1994a), Day (1981h)

(d) REPORTS/DOCUMENTS: Connell et al. (1975b), Cooper et al. (1993a), Cooper et al. (1993b), National

Research Institute for Oceanology (1977)

MTENTWENI ESTUARY

LOCALITY: 30°42'33"S; 30°28'54"E REGION: Subtropical

CLASSIFICATION: Temporarily open/closed estuary INFORMATION: Poor

CONDITION: Fair (Remarks: Degradation linked to sand accumulation and urban encroachment)

HEALTH (NBA ASSESSMENT): Green (Fair)

AVAILABLE LITERATURE

(a) PHYSICAL/CHEMICAL:

(b) BIOLOGICAL/ECOLOGICAL: Begg (1984a)

(c) SYNTHESES/REVIEWS: Begg (1978), Cooper et al. (1994a)

(d) REPORTS/DOCUMENTS: Cooper et al. (1993a), Cooper et al. (1993b)

MHLANGAMKULU ESTUARY

LOCALITY: 30°41'17"S; 30°29'55"E REGION: Subtropical

CLASSIFICATION: Temporarily open/closed estuary INFORMATION: Poor

CONDITION: Fair (Remarks: Undisturbed plant communities in upper reaches)

HEALTH (NBA ASSESSMENT): Green (Fair)

AVAILABLE LITERATURE

(a) PHYSICAL/CHEMICAL:

(b) BIOLOGICAL/ECOLOGICAL: Begg (1984a)

(c) SYNTHESES/REVIEWS: Begg (1978), Cooper et al. (1994a)

DOMBA/DAMBA ESTUARY

LOCALITY: 30°40'19"S; 30°30'39"E REGION: Subtropical

CLASSIFICATION: Temporarily open/closed estuary INFORMATION: Poor

CONDITION: Fair (Remarks: Important swamp forest on south bank)

HEALTH (NBA ASSESSMENT): Green (Fair)

AVAILABLE LITERATURE

(a) PHYSICAL/CHEMICAL:

- (b) BIOLOGICAL/ECOLOGICAL: Begg (1984a), Harrison (1993), Harrison & Whitfield (1995)
- (c) SYNTHESES/REVIEWS: Begg (1978), Cooper et al. (1994a)
- (d) REPORTS/DOCUMENTS: Cooper et al. (1993a), Cooper et al. (1993b), National Research Institute for Oceanology (1986d)

IKOTSHWANA/KOSHWANA ESTUARY

LOCALITY: 30°39'33"S; 30°31'04"E REGION: Subtropical

CLASSIFICATION: Temporarily open/closed estuary INFORMATION: Poor

CONDITION: Fair (Remarks: Siltation and sewage problems)

HEALTH (NBA ASSESSMENT): Green (Fair)

- (a) PHYSICAL/CHEMICAL:
- (b) BIOLOGICAL/ECOLOGICAL: Begg (1984a)
- (c) SYNTHESES/REVIEWS: Begg (1978), Cooper et al. (1994a)
- (d) REPORTS/DOCUMENTS: Cooper et al. (1993a), Cooper et al. (1993b)

NTSHAMBILI/INTSHAMBILI ESTUARY

LOCALITY: 30°38'12"S; 30°32'13"E **REGION: Subtropical**

CLASSIFICATION: Temporarily open/closed estuary INFORMATION: Poor

CONDITION: Fair (Remarks: Valuable swamp forest community and well conserved catchment)

HEALTH (NBA ASSESSMENT): Blue (Good)

AVAILABLE LITERATURE

(a) PHYSICAL/CHEMICAL:

(b) BIOLOGICAL/ECOLOGICAL: Begg (1984a)

(c) SYNTHESES/REVIEWS: Begg (1978), Cooper et al. (1994a)

(d) REPORTS/DOCUMENTS: Cooper et al. (1993a), Cooper et al. (1993b)

MZUMBE ESTUARY

LOCALITY: 30°36'48"S; 30°32'52"E **REGION: Subtropical**

INFORMATION: Poor CLASSIFICATION: Temporarily open/closed estuary

CONDITION: Poor (Remarks: Siltation problems arising from severe erosion in the catchment)

HEALTH (NBA ASSESSMENT): Green (Fair)

AVAILABLE LITERATURE

(a) PHYSICAL/CHEMICAL: National Research Institute for Oceanology (1981b)

(b) BIOLOGICAL/ECOLOGICAL: Begg (1984a)

(c) SYNTHESES/REVIEWS: Begg (1978), Cooper et al. (1994a)

(d) REPORTS/DOCUMENTS: Cooper et al. (1993a), Cooper et al. (1993b), Council for Scientific and Industrial

Research (1981c)

MHLABATSHANE ESTUARY

LOCALITY: 30°35'02"S; 30°34'19"E REGION: Subtropical

CLASSIFICATION: Temporarily open/closed estuary INFORMATION: Poor

CONDITION: Fair (Remarks: Important for recreation)

HEALTH (NBA ASSESSMENT): Blue (Good)

AVAILABLE LITERATURE

(a) PHYSICAL/CHEMICAL:

(b) BIOLOGICAL/ECOLOGICAL: Begg (1984a)

(c) SYNTHESES/REVIEWS: Begg (1978), Cooper et al. (1994a)

(d) REPORTS/DOCUMENTS: Cooper et al. (1993a), Cooper et al. (1993b)

MHLUNGWA ESTUARY

LOCALITY: 30°33'35"S; 30°35'02"E REGION: Subtropical

CLASSIFICATION: Temporarily open/closed estuary INFORMATION: Poor

CONDITION: Poor (Remarks: Siltation problems)

HEALTH (NBA ASSESSMENT): Green (Fair)

AVAILABLE LITERATURE

(a) PHYSICAL/CHEMICAL:

(b) BIOLOGICAL/ECOLOGICAL: Begg (1984a)

(c) SYNTHESES/REVIEWS: Begg (1978), Cooper et al. (1994a)

(d) REPORTS/DOCUMENTS: Cooper et al. (1993a), Cooper et al. (1993b), Environmental Advisory Services (1990c)

132

MFAZAZANA ESTUARY

LOCALITY: 30°31'51"S; 30°36'28"E REGION: Subtropical

CLASSIFICATION: Temporarily open/closed estuary INFORMATION: Poor

CONDITION: Poor (Remarks: Road and rail communications across estuary)

HEALTH (NBA ASSESSMENT): Green (Fair)

AVAILABLE LITERATURE

(a) PHYSICAL/CHEMICAL:

(b) BIOLOGICAL/ECOLOGICAL: Begg (1984a)

(c) SYNTHESES/REVIEWS: Begg (1978), Cooper et al. (1994a)

(d) REPORTS/DOCUMENTS: Cooper et al. (1993a), Cooper et al. (1993b)

MAKOSI/KWA-MAKOSI ESTUARY

LOCALITY: 30°31'31"S; 30°36'37"E REGION: Subtropical

CLASSIFICATION: Temporarily open/closed estuary INFORMATION: Poor

CONDITION: Fair (Remarks: Road and rail communications across estuary)

HEALTH (NBA ASSESSMENT): Blue (Good)

AVAILABLE LITERATURE

(a) PHYSICAL/CHEMICAL:

(b) BIOLOGICAL/ECOLOGICAL: Begg (1984a)

(c) SYNTHESES/REVIEWS: Begg (1978), Cooper et al. (1994a)

MNAMFU ESTUARY

LOCALITY: 30°30'28"S; 30°37'31"E REGION: Subtropical

CLASSIFICATION: Temporarily open/closed estuary INFORMATION: Poor

CONDITION: Fair (Remarks: Impacts of road and rail construction are apparent)

HEALTH (NBA ASSESSMENT): Green (Fair)

AVAILABLE LITERATURE

(a) PHYSICAL/CHEMICAL:

(b) BIOLOGICAL/ECOLOGICAL: Begg (1984a)

(c) SYNTHESES/REVIEWS: Begg (1978), Cooper et al. (1994a)

(d) REPORTS/DOCUMENTS: Cooper et al. (1993a), Cooper et al. (1993b)

MTWALUMI/MTWALUME ESTUARY

LOCALITY: 30°29'07"S; 30°38'02"E REGION: Subtropical

CLASSIFICATION: Temporarily open/closed estuary INFORMATION: Poor

CONDITION: Poor (Remarks: Heavily silted but rehabilitation of this important system is possible)

HEALTH (NBA ASSESSMENT): Green (Fair)

- (a) PHYSICAL/CHEMICAL:
- (b) BIOLOGICAL/ECOLOGICAL: Begg (1984a)
- (c) SYNTHESES/REVIEWS: Begg (1978), Cooper et al. (1994a)
- (d) REPORTS/DOCUMENTS: Cooper et al. (1993a), Cooper et al. (1993b), National Research Institute for Oceanology (1983b)

MVUZI ESTUARY

LOCALITY: 30°28'08"S; 30°38'49"E REGION: Subtropical

CLASSIFICATION: Temporarily open/closed estuary INFORMATION: Poor

CONDITION: Poor (Remarks: Mouth area has been modified by railway construction)

HEALTH (NBA ASSESSMENT): Green (Fair)

AVAILABLE LITERATURE

(a) PHYSICAL/CHEMICAL:

(b) BIOLOGICAL/ECOLOGICAL: Begg (1984a)

(c) SYNTHESES/REVIEWS: Begg (1978), Cooper et al. (1994a)

(d) REPORTS/DOCUMENTS: Cooper et al. (1993a), Cooper et al. (1993b)

FAFA ESTUARY

LOCALITY: 30°27'17"S; 30°39'13"E REGION: Subtropical

CLASSIFICATION: Temporarily open/closed estuary INFORMATION: Moderate

CONDITION: Fair (Remarks: Botanical and recreational value)

HEALTH (NBA ASSESSMENT): Green (Fair)

- (a) PHYSICAL/CHEMICAL:
- (b) BIOLOGICAL/ECOLOGICAL: Begg (1984a)
- (c) SYNTHESES/REVIEWS: Begg (1978), Cooper et al. (1994a), Day (1981h)
- (d) REPORTS/DOCUMENTS: Archibald & Warwick (1975a), Archibald & Warwick (1975b), Archibald & Warwick (1975c), Cooper et al. (1993a), Cooper et al. (1993b), Hemens et al. (1975g), National Research Institute for Oceanology (1987d)

SEZELA ESTUARY

LOCALITY: 30°24′50″S; 30°40′39″E REGION: Subtropical

CLASSIFICATION: Temporarily open/closed estuary INFORMATION: Poor

CONDITION: Fair (Remarks: A marked improvement has occurred following rehabilitation actions)

HEALTH (NBA ASSESSMENT): Green (Fair)

AVAILABLE LITERATURE

(a) PHYSICAL/CHEMICAL:

(b) BIOLOGICAL/ECOLOGICAL: Begg (1984a), Ramm et al. (1977)

(c) SYNTHESES/REVIEWS: Begg (1978), Cooper et al. (1994a)

(d) REPORTS/DOCUMENTS: Cooper et al. (1993a), Cooper et al. (1993b)

UMKOMBANE/MKUMBANE ESTUARY

LOCALITY: 30°24'17"S; 30°40'59"E REGION: Subtropical

CLASSIFICATION: Temporarily open/closed estuary INFORMATION: Poor

CONDITION: Poor (Remarks: Siltation problems)

HEALTH (NBA ASSESSMENT): Green (Fair)

AVAILABLE LITERATURE

(a) PHYSICAL/CHEMICAL:

(b) BIOLOGICAL/ECOLOGICAL: Begg (1984a)

(c) SYNTHESES/REVIEWS: Begg (1978), Cooper et al. (1994a)

MZINTO ESTUARY

LOCALITY: 30°22'00"S; 30°42'32"E REGION: Subtropical

CLASSIFICATION: Temporarily open/closed estuary INFORMATION: Poor

CONDITION: Fair (Remarks: Has considerable ecological value if human impacts can be reduced)

HEALTH (NBA ASSESSMENT): Green (Fair)

AVAILABLE LITERATURE

(a) PHYSICAL/CHEMICAL:

(b) BIOLOGICAL/ECOLOGICAL: Begg (1984a)

(c) SYNTHESES/REVIEWS: Begg (1978), Cooper et al. (1994a)

(d) REPORTS/DOCUMENTS: Cooper et al. (1993a), Cooper et al. (1993b)

MZIMAYI ESTUARY

LOCALITY: 30°20'47"S; 30°43'34"E REGION: Subtropical

CLASSIFICATION: Temporarily open/closed estuary INFORMATION: Poor

CONDITION: Fair (Remarks: This small system has recreational potential)

HEALTH (NBA ASSESSMENT): Green (Fair)

AVAILABLE LITERATURE

(a) PHYSICAL/CHEMICAL:

(b) BIOLOGICAL/ECOLOGICAL: Begg (1984a)

(c) SYNTHESES/REVIEWS: Begg (1978), Cooper et al. (1994a)

ROCKY BAY ESTUARY

LOCALITY: 30°20'01"S; 30°44'02"E REGION: Subtropical

CLASSIFICATION: Temporarily open/closed estuary INFORMATION: Nil

CONDITION: Fair (Remarks: Affected by urban development and intensive agriculture in the catchment)

HEALTH (NBA ASSESSMENT): None

AVAILABLE LITERATURE

- (a) PHYSICAL/CHEMICAL:
- (b) BIOLOGICAL/ECOLOGICAL:
- (c) SYNTHESES/REVIEWS:
- (d) REPORTS/DOCUMENTS:

MPAMBANYONI ESTUARY

LOCALITY: 30°16'44"S; 30°45'39"E REGION: Subtropical

CLASSIFICATION: Temporarily open/closed estuary INFORMATION: Poor

CONDITION: Poor (Remarks: One of the most degraded estuaries on the KwaZulu-Natal coast)

HEALTH (NBA ASSESSMENT): Green (Fair)

- (a) PHYSICAL/CHEMICAL: National Research Institute for Oceanology (1983a)
- (b) BIOLOGICAL/ECOLOGICAL: Begg (1984a)
- (c) SYNTHESES/REVIEWS: Begg (1978), Cooper et al. (1994a)
- (d) REPORTS/DOCUMENTS: Cooper et al. (1993a), Cooper et al. (1993b), National Research Institute for Oceanology (1983c)

MAHLONGWA ESTUARY

LOCALITY: 30°16'06"S; 30°45'54"E REGION: Subtropical

CLASSIFICATION: Temporarily open/closed estuary INFORMATION: Poor

CONDITION: Fair (Remarks: Wetland reclamation associated with sugar cane cultivation a problem)

HEALTH (NBA ASSESSMENT): Green (Fair)

AVAILABLE LITERATURE

(a) PHYSICAL/CHEMICAL: National Research Institute for Oceanology (1981b)

(b) BIOLOGICAL/ECOLOGICAL: Begg (1984a)

(c) SYNTHESES/REVIEWS: Begg (1978), Cooper et al. (1994a)

(d) REPORTS/DOCUMENTS: Cooper et al. (1993a), Cooper et al. (1993b)

MAHLONGWANA ESTUARY

LOCALITY: 30°13'29"S; 30°47'38"E REGION: Subtropical

CLASSIFICATION: Temporarily open/closed estuary INFORMATION: Poor

CONDITION: Fair (Remarks: Sugar cane encroachment onto the floodplain)

HEALTH (NBA ASSESSMENT): Blue (Good)

AVAILABLE LITERATURE

(a) PHYSICAL/CHEMICAL:

(b) BIOLOGICAL/ECOLOGICAL: Begg (1984a)

(c) SYNTHESES/REVIEWS: Begg (1978), Cooper et al. (1994a)

MKHOMAZI/MKOMAZI ESTUARY

LOCALITY: 30°12'03"S; 30°48'11"E REGION: Subtropical

CLASSIFICATION: Permanently open estuary INFORMATION: Moderate

CONDITION: Poor (Remarks: Siltation and localized industrial pollution need attention)

HEALTH (NBA ASSESSMENT): Green (Fair)

AVAILABLE LITERATURE

(a) PHYSICAL/CHEMICAL: National Research Institute for Oceanology (1982a)

(b) BIOLOGICAL/ECOLOGICAL: Begg (1984a)

(c) SYNTHESES/REVIEWS: Begg (1978), Cooper et al. (1994a), Day (1981h)

 $(d)\ REPORTS/DOCUMENTS:\ Burton\ (1960),\ Cooper\ et\ al.\ (1993a),\ Cooper\ et\ al.\ (1993b),\ Linstrom\ (1998),$

National Research Institute for Oceanology (1982f)

NGANE ESTUARY

LOCALITY: 30°10'44"S; 30°49'01"E REGION: Subtropical

CLASSIFICATION: Temporarily open/closed estuary INFORMATION: Poor

CONDITION: Fair (Remarks: Faecal contamination and bilharzia infestation require investigation)

HEALTH (NBA ASSESSMENT): Blue (Good)

- (a) PHYSICAL/CHEMICAL:
- (b) BIOLOGICAL/ECOLOGICAL: Begg (1984a)
- (c) SYNTHESES/REVIEWS: Begg (1978), Cooper et al. (1994a)
- (d) REPORTS/DOCUMENTS: Cooper et al. (1993a), Cooper et al. (1993b)

MGABABA/UMGABABA ESTUARY

LOCALITY: 30°09'20"S; 30°49'48"E REGION: Subtropical

CLASSIFICATION: Temporarily open/closed estuary INFORMATION: Poor

CONDITION: Fair (Remarks: Has considerable conservation potential)

HEALTH (NBA ASSESSMENT): Blue (Good)

AVAILABLE LITERATURE

(a) PHYSICAL/CHEMICAL: Grobbler (1987), Smakhtin (2004)

(b) BIOLOGICAL/ECOLOGICAL: Begg (1984a)

(c) SYNTHESES/REVIEWS: Begg (1978), Cooper et al. (1994a), Day (1981h)

(d) REPORTS/DOCUMENTS: Connell et al. (1976e), Connell et al. (1978c), Connell et al. (1981c), Cooper et al. (1993a), Cooper et al. (1993b), Council for Scientific and Industrial Research (1982b), Grobbler et al. (1988), National Research Institute for Oceanology (1984b)

MSIMBAZI ESTUARY

LOCALITY: 30°07'48"S; 30°50'50"E REGION: Subtropical

CLASSIFICATION: Temporarily open/closed estuary INFORMATION: Poor

CONDITION: Fair (Remarks: Road and railway developments affect hydrodynamics within the system)

HEALTH (NBA ASSESSMENT): Blue (Good)

- (a) PHYSICAL/CHEMICAL:
- (b) BIOLOGICAL/ECOLOGICAL: Begg (1984a)
- (c) SYNTHESES/REVIEWS: Begg (1978), Cooper et al. (1994a)
- (d) REPORTS/DOCUMENTS: Cooper et al. (1993a), Cooper et al. (1993b)

LOVU ESTUARY

LOCALITY: 30°06'47"S; 30°51'12"E REGION: Subtropical

CLASSIFICATION: Temporarily open/closed estuary INFORMATION: Poor

CONDITION: Poor (Remarks: Serious siltation and pollution problems need to be solved)

HEALTH (NBA ASSESSMENT): Green (Fair)

AVAILABLE LITERATURE

(a) PHYSICAL/CHEMICAL: Grobler (1987), National Research Institute for Oceanology (1982b)

(b) BIOLOGICAL/ECOLOGICAL: Begg (1984a)

(c) SYNTHESES/REVIEWS: Begg (1978), Cooper et al. (1994a)

(d) REPORTS/DOCUMENTS: Cooper et al. (1993a), Cooper et al. (1993b)

LITTLE MANZIMTOTI ESTUARY

LOCALITY: 30°04'38"S; 30°52'21"E REGION: Subtropical

CLASSIFICATION: Temporarily open/closed estuary INFORMATION: Moderate

CONDITION: Fair (Remarks: Catchment in reasonable condition but estuary floodplain highly developed)

HEALTH (NBA ASSESSMENT): Green (Fair)

AVAILABLE LITERATURE

(a) PHYSICAL/CHEMICAL: Smakhtin (2004)

(b) BIOLOGICAL/ECOLOGICAL: Begg (1984a)

(c) SYNTHESES/REVIEWS: Begg (1978), Cooper et al. (1994a)

(d) REPORTS/DOCUMENTS: Cooper et al. (1993a), Cooper et al. (1993b), Environmental Advisory Services

(1992b), Ramm et al. (1992)

MANZIMTOTI ESTUARY

LOCALITY: 30°03'34"S; 30°53'00"E REGION: Subtropical

CLASSIFICATION: Temporarily open/closed estuary INFORMATION: Poor

CONDITION: Poor (Remarks: Should be considered for rehabilitation as a recreational asset)

HEALTH (NBA ASSESSMENT): Green (Fair)

AVAILABLE LITERATURE

(a) PHYSICAL/CHEMICAL:

ì

(b) BIOLOGICAL/ECOLOGICAL: Begg (1984a)

(c) SYNTHESES/REVIEWS: Begg (1978), Cooper et al. (1994a)

(d) REPORTS/DOCUMENTS: Cooper et al. (1993a), Cooper et al. (1993b)

UMBOHODWENI/MBOKODWENI ESTUARY

LOCALITY: 30°00'29"S; 30°56'12"E REGION: Subtropical

CLASSIFICATION: Temporarily open/closed estuary INFORMATION: Poor

CONDITION: Poor (Remarks: Degraded due to siltation, pollution and mouth manipulation)

HEALTH (NBA ASSESSMENT): Brown (Poor)

AVAILABLE LITERATURE

(a) PHYSICAL/CHEMICAL:

(b) BIOLOGICAL/ECOLOGICAL: Begg (1984a)

(c) SYNTHESES/REVIEWS: Begg (1978), Cooper et al. (1994a)

(d) REPORTS/DOCUMENTS: Cooper et al. (1993a), Cooper et al. (1993b), National Research Institute for

Oceanology (1984c)

SIPINGO ESTUARY

LOCALITY: 30°59'38"S; 30°57'05"E REGION: Subtropical

CLASSIFICATION: Modified permanently open estuary INFORMATION: Moderate

CONDITION: Poor (Remarks: Mlazi canal diverts water previously entering the Sipingo estuary)

HEALTH (NBA ASSESSMENT): Brown (Poor)

AVAILABLE LITERATURE

(a) PHYSICAL/CHEMICAL: Naidoo & Raiman (1982)

(b) BIOLOGICAL/ECOLOGICAL: Begg (1984a), Ward (1971)

(c) SYNTHESES/REVIEWS: Begg (1978), Cooper et al. (1994a)

(d) REPORTS/DOCUMENTS: Cooper et al. (1993a), Cooper et al. (1993b), Kallicharran (1990), Natal Town and Regional Planning Commission (1987), National Research Institute for Oceanology (1984c)

DURBAN BAY ESTUARINE SYSTEM

LOCALITY: 29°52'16"S; 31°03'29"E REGION: Subtropical

CLASSIFICATION: Estuarine bay INFORMATION: Good

CONDITION: Poor (Remarks: Remaining bayhead mangroves declared a Natural Heritage Site)

HEALTH (NBA ASSESSMENT): Brown (Poor)

- (a) PHYSICAL/CHEMICAL: Cockcroft & Forbes (1981a)
- (b) BIOLOGICAL/ECOLOGICAL: Beckley et al. (1995), Beckley & Naidoo (2003), Begg (1984a), Blackler (2002), Cockcroft & Forbes (1981b), Cyrus & Forbes (1996), Day & Morgans (1956), Graham (1994), Guastella (1994), Forbes et al. (1996), Harris & Cyrus (1999), Harris & Cyrus (2000), Joubert (1964), Pillay et al. (2008), Pradevand et al. (2003), Rajkaran & Adams (2011), Simpson (2003), Steinke (1975), Weerts et al. (1997)
- (c) SYNTHESES/REVIEWS: Begg (1978)
- (d) REPORTS/DOCUMENTS: Anon. (1974b), Connell et al. (1979a), Environmental Advisory Services (1990b), Hay (1993a), Institute of Natural Resources (1993c)

MNGENI/MGENI ESTUARY

LOCALITY: 29°48'35"S; 31°02'27"E REGION: Subtropical

CLASSIFICATION: Temporarily open/closed estuary INFORMATION: Excellent

CONDITION: Poor (Remarks: Catchment dams have transformed this previously permanently open estuary)

HEALTH (NBA ASSESSMENT): Green (Fair)

AVAILABLE LITERATURE

(a) PHYSICAL/CHEMICAL: Cooper (1987a), Cooper (1988), Cooper (1993a), Cooper & Mason (1985), Cooper & McMillan (1987), Cooper et al. (1990), Garland & Moleko (2000), Mann & Steinke (1989), Mann & Steinke (1992), Mann & Steinke (1993), Naidoo (1980), Naidoo & Raiman (1982), Njoya (2003), Oliff et al. (1975), Schoonbee (1963), Swart (1987), National Research Institute for Oceanology (1982c)

- (b) BIOLOGICAL/ECOLOGICAL: Begg (1984a), Brijlal (2005), Brown (1971), Harrison (1991), Mann (1988), Moll (1972), Phillips et al. (1994), Phillips et al. (1996), Pradevand et al. (2003), Raiman (1988), Schoonbee (1962), Singh & Steinke (1992), Singh et al. (1991), Steinke (1988), Steinke et al. (1983), Steinke et al. (1990), Steinke & Charles (1984), Steinke & Charles (1986a), Steinke & Charles (1986b), Steinke & Rajh (1995), Steinke et al. (1993), Steinke et al. (1995)
- (c) SYNTHESES/REVIEWS: Begg (1978), Cooper et al. (1994a)
- (d) REPORTS/DOCUMENTS: Cooper (1986), Cooper & Mason (1986), Cooper & Mason (1987), Cooper et al. (1993), Council for Scientific and Industrial Research (1984c), Edwards & Moll (1972), Glennie (2001), Hemens et al. (1975f), National Research Institute for Oceanology (1975a), National Research Institute for Oceanology (1975b)

MHLANGA/OHLANGA ESTUARY

LOCALITY: 29°42'14"S; 31°06'03"E REGION: Subtropical

CLASSIFICATION: Temporarily open/closed estuary INFORMATION: Good

CONDITION: Fair (Remarks: Estuary forms part of a nature reserve)

HEALTH (NBA ASSESSMENT): Green (Fair)

- (a) PHYSICAL/CHEMICAL: Cooper (1989), Lawrie (2007), Lawrie et al. (2010)
- (b) BIOLOGICAL/ECOLOGICAL: Begg (1984a), Cooper & Harrison (1992), Harrison (1993), Harrison & Whitfield (1995), Iyer (2004), Kibirige et al. (2006), Perissinotto et al. (2004), Perissinotto et al. (2006), Raiman (1988), Scharler (2012), Thomas (2003), Thomas et al. (2005), Thwala (2005), Whitfield (1980a), Whitfield (1980c), Whitfield (1982), Zietsman (2004)
- (c) SYNTHESES/REVIEWS: Begg (1978), Cooper et al. (1994a), Day (1981h)
- (d) REPORTS/DOCUMENTS: Cooper (1987b), Cooper et al. (1993a), Cooper et al. (1993b), Department of Water Affairs and Forestry (2002), Department of Water Affairs and Forestry (2003e), Environmental Advisory Services (1992a)

MHLOTI/MDLOTI ESTUARY

LOCALITY: 29°39'07"S; 31°07'43"E REGION: Subtropical

CLASSIFICATION: Temporarily open/closed estuary INFORMATION: Good

CONDITION: Fair (Remarks: Siltation, pollution and sugar cane encroachment are problems)

HEALTH (NBA ASSESSMENT): Green (Fair)

AVAILABLE LITERATURE

- (a) PHYSICAL/CHEMICAL: Garden & Garland (2005), Grobbler (1987), National Research Institute for Oceanology (1982d)
- (b) BIOLOGICAL/ECOLOGICAL: Anandraj (2008), Anandraj et al. (2007), Begg (1984a), Blaber et al. (1984), Deale (2010), Deale et al. (2013), Iyer (2004), Kibirige et al. (2006), Mundree (2001), Mundree et al. (2003), Nozais et al. (2001a), Nozais et al. (2001b), Perissinotto et al. (2004), Perissinotto et al. (2006), Raiman (1988), Scharler (2012), Thomas (2003), Thomas et al. (2005), Thwala (2005), Zietsman (2004)
- (c) SYNTHESES/REVIEWS: Begg (1978), Cooper et al. (1994a)
- (d) REPORTS/DOCUMENTS: Cooper et al. (1993a), Cooper et al. (1993b), Council for Scientific and Industrial Research (1985c), Department of Water Affairs and Forestry (2002), National Research Institute for Oceanology (1986a)

THONGATHI/TONGATI ESTUARY

LOCALITY: 29°34'21"S; 31°11'07"E REGION: Subtropical

CLASSIFICATION: Temporarily open/closed estuary INFORMATION: Poor

CONDITION: Poor (Remarks: Degraded due to pollution and siltation but suitable for rehabilitation)

HEALTH (NBA ASSESSMENT): Brown (Poor)

- (a) PHYSICAL/CHEMICAL: National Research Institute for Oceanology (1982e)
- (b) BIOLOGICAL/ECOLOGICAL: Begg (1984a), Blaber et al. (1984)
- (c) SYNTHESES/REVIEWS: Begg (1978), Cooper et al. (1994a)
- (d) REPORTS/DOCUMENTS: Cooper et al. (1993a), Cooper et al. (1993b)

MHLALI ESTUARY

LOCALITY: 29°27'40"S; 31°16'39"E REGION: Subtropical

CLASSIFICATION: Temporarily open/closed estuary INFORMATION: Poor

CONDITION: Poor (Remarks: Problems include siltation and sugar cane encroachment)

HEALTH (NBA ASSESSMENT): Green (Fair)

AVAILABLE LITERATURE

(a) PHYSICAL/CHEMICAL: National Research Institute for Oceanology (1983b), Schmidt (1985)

(b) BIOLOGICAL/ECOLOGICAL: Begg (1984a)

(c) SYNTHESES/REVIEWS: Begg (1978), Cooper et al. (1994a)

(d) REPORTS/DOCUMENTS: Cooper et al. (1993a), Cooper et al. (1993b), National Research Institute for

Oceanology (1983d)

SETENI ESTUARY

LOCALITY: 29°25'45"S; 31°18'12"E REGION: Subtropical

CLASSIFICATION: Temporarily open/closed estuary INFORMATION: Poor

CONDITION: Fair (Remarks: The only apparent problem is siltation)

HEALTH (NBA ASSESSMENT): Green (Fair)

- (a) PHYSICAL/CHEMICAL:
- (b) BIOLOGICAL/ECOLOGICAL: Begg (1984a)
- (c) SYNTHESES/REVIEWS: Begg (1978), Cooper et al. (1994a)
- (d) REPORTS/DOCUMENTS: Cooper et al. (1993a), Cooper et al. (1993b)

MVOTI ESTUARY

LOCALITY: 29°24′03"S; 31°20′18"E REGION: Subtropical

CLASSIFICATION: River mouth INFORMATION: Poor

CONDITION: Poor (Remarks: Supports a wide variety of birdlife despite severe organic pollution)

HEALTH (NBA ASSESSMENT): Green (Fair)

AVAILABLE LITERATURE

(a) PHYSICAL/CHEMICAL: National Research Institute for Oceanology (1983c), Cooper (1993b), Cooper (1994a)

- (b) BIOLOGICAL/ECOLOGICAL: Begg (1984a), O'Brien et al. (2009)
- (c) SYNTHESES/REVIEWS: Begg (1978), Cooper et al. (1994a)
- (d) REPORTS/DOCUMENTS: National Research Institute for Oceanology (1983e)

MDLOTANE ESTUARY

LOCALITY: 29°21'07"S; 31°22'26"E REGION: Subtropical

CLASSIFICATION: Temporarily open/closed estuary INFORMATION: Poor

CONDITION: Fair (Remarks: Estuary good but catchment poor due to intensive sugar cane cultivation)

HEALTH (NBA ASSESSMENT): Blue (Good)

- (a) PHYSICAL/CHEMICAL:
- (b) BIOLOGICAL/ECOLOGICAL: Begg (1984a)
- (c) SYNTHESES/REVIEWS: Begg (1978), Cooper et al. (1994a)
- (d) REPORTS/DOCUMENTS: Cooper et al. (1993a), Cooper et al. (1993b), Environmental Advisory Services (1991a), National Research Institute for Oceanology (1983f)

NONOTI ESTUARY

LOCALITY: 29°19'01"S; 31°24'29"E REGION: Subtropical

CLASSIFICATION: Temporarily open/closed estuary INFORMATION: Poor

CONDITION: Fair (Remarks: Encouraging signs of recovery from a severely polluted condition)

HEALTH (NBA ASSESSMENT): Blue (Good)

AVAILABLE LITERATURE

(a) PHYSICAL/CHEMICAL:

(b) BIOLOGICAL/ECOLOGICAL: Begg (1984a)

(c) SYNTHESES/REVIEWS: Begg (1978), Cooper et al. (1994a)

(d) REPORTS/DOCUMENTS: Cooper et al. (1993a), Cooper et al. (1993b), National Research Institute for

Oceanology (1983g)

ZINKWASI ESTUARY

LOCALITY: 29°16'45"S; 31°26'35"E REGION: Subtropical

CLASSIFICATION: Temporarily open/closed estuary INFORMATION: Poor

CONDITION: Fair (Remarks: Organic pollution gives rise to periods of anoxia in the water column)

HEALTH (NBA ASSESSMENT): Green (Fair)

AVAILABLE LITERATURE

(a) PHYSICAL/CHEMICAL: National Research Institute for Oceanology (1981d)

(b) BIOLOGICAL/ECOLOGICAL: Begg (1984a)

(c) SYNTHESES/REVIEWS: Begg (1978), Cooper et al. (1994a)

(d) REPORTS/DOCUMENTS: Cooper et al. (1993a), Cooper et al. (1993b)

THUKELA/TUGELA ESTUARY

LOCALITY: 29°13'26"S; 31°29'57"E REGION: Subtropical

CLASSIFICATION: River mouth INFORMATION: Moderate

CONDITION: Fair (Remarks: Excessive siltation and organic pollution are major problems)

HEALTH (NBA ASSESSMENT): Green (Fair)

AVAILABLE LITERATURE

- (a) PHYSICAL/CHEMICAL:
- (b) BIOLOGICAL/ECOLOGICAL: Cyrus & MacKay (2007), Whitfield & Harrison (2003)
- (c) SYNTHESES/REVIEWS: Begg (1978), Cooper et al. (1994a), Day (1981h)
- (d) REPORTS/DOCUMENTS: Cooper et al. (1993a), Cooper et al. (1993b), Council for Scientific and Industrial Research (1983b), Department of Water Affairs and Forestry (2004a), Department of Water Affairs and Forestry (2004b)

MATIKULU/MATIGULU/NYONI ESTUARY

LOCALITY: 29°06'36"S; 31°37'09"E REGION: Subtropical

CLASSIFICATION: Permanently open estuary INFORMATION: Poor

CONDITION: Fair (Remarks: Siltation from the catchment is of concern)

HEALTH (NBA ASSESSMENT): Blue (Good)

- (a) PHYSICAL/CHEMICAL:
- (b) BIOLOGICAL/ECOLOGICAL: O'Brien et al. (2009)
- (c) SYNTHESES/REVIEWS: Begg (1978), Day (1981h)
- (d) REPORTS/DOCUMENTS: Hemens et al. (1975e)

SIYAYA ESTUARY

LOCALITY: 28°58'01"S; 31°45'44"E REGION: Subtropical

CLASSIFICATION: Temporarily open/closed estuary INFORMATION: Moderate

CONDITION: Fair (Remarks: Restoration of this estuary and its catchment is far advanced)

HEALTH (NBA ASSESSMENT): Brown (Poor)

AVAILABLE LITERATURE

(a) PHYSICAL/CHEMICAL:

- (b) BIOLOGICAL/ECOLOGICAL: Mackay (1996), Schleyer & Roberts (1987)
- (c) SYNTHESES/REVIEWS: Begg (1978), Begg (1980b), Begg (1981b), van der Elst et al. (1999)
- (d) REPORTS/DOCUMENTS: Department of Water Affairs and Forestry (2006d), Schleyer (1986a), Connell et al. (1980b)

MLALAZI ESTUARY

LOCALITY: 28°56'42"S; 31°48'58"E REGION: Subtropical

CLASSIFICATION: Permanently open estuary INFORMATION: Poor

CONDITION: Good (Remarks: An important conservation and recreational area)

HEALTH (NBA ASSESSMENT): Blue (Good)

- (a) PHYSICAL/CHEMICAL:
- (b) BIOLOGICAL/ECOLOGICAL: Hill (1966), Mabaso (2003), Papadopoulos (2003), Weerts et al. (1997)
- (c) SYNTHESES/REVIEWS: Begg (1978), Day (1981h)
- (d) REPORTS/DOCUMENTS: Hemens et al. (1975d), Ward (1960)

MHLATHUZE ESTUARY

LOCALITY: 28°50'46"S; 32°02'56"E REGION: Subtropical

CLASSIFICATION: Estuarine bay INFORMATION: Good

CONDITION: Fair (Remarks: Previously part of the Richards Bay system)

HEALTH (NBA ASSESSMENT): Green (Fair)

AVAILABLE LITERATURE

(a) PHYSICAL/CHEMICAL: MacKay & Cyrus (2001a),

- (b) BIOLOGICAL/ECOLOGICAL: Buthelezi (2003), Cyrus et al. (2008b), Grindley & Wooldridge (1974), MacKay & Cyrus (2001b), Millard & Harrison (1954), Mzimela (2001), Owen et al. (2000), Rajkaran & Adams (2011), Steinke & Ward (1988), van der Elst (1977), Viljoen & Cyrus (2002a), Viljoen & Cyrus (2002b), Weerts (2002), Weerts & Cyrus (2001), Weerts & Cyrus (2002a), Weerts & Cyrus (2002b)
- (c) SYNTHESES/REVIEWS: Begg (1978), Cyrus (1998/99a), Cyrus (1998/99b), Cyrus (2001), Day (1981h), Jerling (1998/99), Leverton (1975), MacKay & Cyrus (1998/99), Owen & Forbes (2002), Owen et al. (2000), Weerts & Cyrus (1998/99), Wepener & Vermeulen (1998/99)
- (d) REPORTS/DOCUMENTS: Connell et al. (1975a), Connell et al. (1976c), Cyrus et al. (2000), Hemens et al. (1975b), Hemens et al. (1975c), Institute of Natural Resources (1993e), McClurg et al. (1982), Venter (1972)

RICHARDS BAY ESTUARINE SYSTEM

LOCALITY: 28°48'40"S; 32°05'17"E REGION: Subtropical

CLASSIFICATION: Estuarine bay INFORMATION: Good

CONDITION: Poor (Remarks: Expansion of the harbour berths will lead to further loss of habitat)

HEALTH (NBA ASSESSMENT): Green (Fair)

- (a) PHYSICAL/CHEMICAL: MacKay & Cyrus (2001a), van Tonder et al. (1986)
- (b) BIOLOGICAL/ECOLOGICAL: Cyrus (2001), Cyrus & Forbes (1996), Demetriades (1990), Forbes et al. (1996), Forbes et al. (1996), Forbes et al. (1999), Grindley & Wooldridge (1974), Harris & Cyrus (1997), Harris & Cyrus (2000), James (2001), MacKay & Cyrus (2001b), Millard & Harrison (1954), Steinke & Ward (1988), McClurg (1979), Weerts (2002), Weerts et al. (1997), Weerts et al. (2003), Weerts & Cyrus (2001), Weerts & Cyrus (2002a), Weerts & Cyrus (2002b)
- (c) SYNTHESES/REVIEWS: Begg (1978), Cyrus (2001), Day (1981h)
- (d) REPORTS/DOCUMENTS: Anon. (1972a), Anon. (1974c), Anon. (1978), Connell et al. (1976g), Council for Scientific and Industrial Research (1972), Environmental Advisory Services (1993), Environmental Advisory Services (1996), Hay (1993b), Hemens et al. (1975b), Hemens et al. (1975c), Institute of Natural Resources (1993b), Institute of Natural Resources (1993d), Institute of Natural Resources (1993e), McClurg et al. (1982)

HLOBANE/NHLABANE ESTUARINE SYSTEM

LOCALITY: 28°39'39"S; 32°15'25"E REGION: Subtropical

CLASSIFICATION: Estuarine lake system INFORMATION: Moderate

CONDITION: Poor (Remarks: Restoration of the system possible by removal of the RBM barrage)

HEALTH (NBA ASSESSMENT): Brown (Poor)

AVAILABLE LITERATURE

(a) PHYSICAL/CHEMICAL:

- (b) BIOLOGICAL/ECOLOGICAL: Chater & van der Elst (1995), Cyrus & Wepener (1997), Jerling (2005), Jerling & Cyrus (1999), Mastenbroek (2002), Riddin (1999), Viljoen & Cyrus (2002b), Vivier & Cyrus (1999a), Vivier & Cyrus (2001), Vivier & Cyrus (2002)
- (c) SYNTHESES/REVIEWS: Begg (1978), Cyrus (2001)
- (d) REPORTS/DOCUMENTS: Environmental Advisory Services (1990a), Walmsley Environmental Consultants (1993)

MFOLOZI/MSUNDUZI ESTUARY

LOCALITY: 28°23'33"S; 32°25'28"E REGION: Subtropical

CLASSIFICATION: River mouth INFORMATION: Good

CONDITION: Poor (Remarks: Swamp destruction and siltation have been major problems)

HEALTH (NBA ASSESSMENT): Green (Fair)

- (a) PHYSICAL/CHEMICAL: Garden (2008), Lindsay et al. (1996a), Lindsay et al. (1996b), Maro (2013), Pillay (1997), van Heerden (1993), Wright (1995)
- (b) BIOLOGICAL/ECOLOGICAL: Jerling et al. (2010b), Mercer (1976), Ngqulana et al. (2010), Owen et al. (2010), Pike (1979), Roberts & Pyke (1984), Vivier & Cyrus (2009), Cyrus et al. (2010b), Vivier et al. (2010)
- (c) SYNTHESES/REVIEWS: Begg (1978), Lawrie & Stretch (2011a), Lawrie et al. (2011)
- (d) REPORTS/DOCUMENTS: Lawrie & Stretch (2008), Mason & Wright (1992), van Lienden (1959)

ST LUCIA ESTUARINE SYSTEM

LOCALITY: 28°22'55"S; 32°25'32"E REGION: Subtropical

CLASSIFICATION: Estuarine lake system INFORMATION: Excellent

CONDITION: Fair (Remarks: But poor during drought conditions in absence of Mfolozi River connection)

HEALTH (NBA ASSESSMENT): Brown (Poor)

AVAILABLE LITERATURE

(a) PHYSICAL/CHEMICAL: Alexander (1976), Anderson (1990), Anon. (1965), Anon. (1970a), Anon. (1975), Badenhorst (1988b), Bate & Taylor (2008), Brown (1969), Cyrus & Blaber (1988), Cyrus (1992), Fielding et al. (1991), Hay (1985a), Hobday (1965), Hobday (1975), Humphries (2006), Humphries (2008), Hutchison (1974), Hutchison (1976a), Hutchison & Midgley (1978), Hutchison & Pitman (1977), James & Horne (1969), Kokot (1959), Maine (2012), McGill (1980), McGill (1982), Mercer (1976), Meyer et al. (1993), Lawrie & Stretch 2011b, Nanni (1982), Numme (2007), Pillay (1997), Pitman (1980), Pringle (2011), Sauermann (1966), Sauermann (1967), Swart (1988), Taylor (1980c), Taylor (1982c), Taylor et al. (2006b), van Heerden (1976), van Heerden (1993), van Heerden & Swart (1986a), van Heerden & Swart (1986b), Vogel (1972a), Wright (1990), Wright (1993), Wright (1995), Wright & Mason (1990), Wright & Mason (1993), Wright et al. (1990)

(b) BIOLOGICAL/ECOLOGICAL: Anon. (1970b), Anon. (1979), Anon. (1981), Bass (1976), Bate & Smailes (2008), Benfield et al. (1990), Berruti (1980a), Berruti (1980b), Berruti (1983), Beven (1944a), Beven (1944b), Bickerton (1989), Blaber (1976a), Blaber (1976b), Blaber (1979), Blaber (1981a), Blaber (1982c), Blaber et al. (1983), Blaber & Raynor (1979), Blaber & Whitfield (1976), Boltt (1975), Bonde (1940), Bownes & Perissinotto (2012), Breen et al. (1976a), Burlando (2005), Buthelezi (2003), Carrasco (2011), Carrasco & Perissinotto (2010a), Carrasco & Perissinotto (2010b), Carrasco & Perissinotto (2011a), Carrasco & Perissinotto (2011b), Carrasco & Perissinotto (2012), Miranda et al. (2012b), Carrasco et al. (2007), Carrasco et al. (2010), Champion (1976), Chiazzari (1952), Cholnoky (1968), Chubb (1943), Collings (2007), Connell (1996), Cyrus (1984), Cyrus (1988a), Cyrus (1991a), Cyrus (1991b), Cyrus & Blaber (1987b), Cyrus & McLean (1994), Cyrus & McLean (1996), Cyrus & Vivier (2006a), Cyrus & Vivier (2006b), Cyrus et al. (2008a), Daly et al. (2012), Day et al. (1954), Demetriades (1990), Feely (1958a), Feely (1958b), Feely (1962), Fielding (1989), Fielding et al. (1990), Forbes (1982a), Forbes (1982b), Forbes (1982c), Forbes (1982d), Forbes (1989), Forbes & Benfield (1986a), Forbes & Benfield (1986b), Forbes & Cyrus (1991), Forbes & Cyrus (1992), Forbes & Hay (1988), Forrest (1969a), Garland (1944), Gordon (2006), Gordon et al. (2008), Govender et al. (2011), Grindley (1976), Grindley & Heydorn (1970), Grobler et al. (2003), Harris & Cyrus (1994), Harris & Cyrus (1995), Harris & Cyrus (1996), Harris & Cyrus (2000), Harto (1987), Hay (1985b), Hill (1976), Hill (1979b), James (2001), Jerling et al. (2010a), Johnson (1976), Johnson (1977), Johnson & Breen (1982), Joubert (1967), Joubert & Davies (1966), Kennedy (1983), Leslie (1997), MacKay et al. (2010), Mann (1993a), Mann (1993b), Mann (1995), Martin et al. (1992), Mather et al. (2013), Midgley (1982), Millard & Broekhuysen (1970), Miranda (2012), Miranda & Perissinotto (2012), Miranda et al. (2010), Miranda et al. (2011a), Miranda et al. (2011b), Moll (1970), Muir & Perissinotto (2011), Nel et al. (2012), Lawrie & Stretch (2011c), Naicker (2007), Nel et al. (2011), Dyer et al. (2013), Olivier & van Niekerk (1995), Owen (1988), Owen (1992), Owen & Forbes (1997a), Owen et al. (2000), Owen & Forbes (2002), Perissinotto et al. (2010), Perissinotto et al. (2013), Phleger (1976), Pillay & Perissinotto (2008), Pillay & Perissinotto (2009), Pooley (1973), Pooley (1976), Pooley (1982a), Pooley (1982b), Porter & Forrest (1974), Rajkaran & Adams (2011), Rogers (1974), Sandiford (1984), Singh (2009), Skelton et al. (1989), Steinke & Naidoo (1990), Steinke & Ward (1987), Steinke & Ward (1988), Steinke & Ward (1989), Stretch & Maro (2013), Stretch et al. (2013), Taylor (1980a), Taylor (1980b), Taylor (1981), Taylor (1982d), Taylor (2006), Taylor (2008a), Taylor & Blake (1986), Taylor et al. (2006a), Tirok & Scharler (2013), Todaro et al. (2011), Tooth (1946), van der Elst (1972), van der Molen & Perissinotto (2011), Vivier et al. (2010), Wallace (1976), Ward (1976), Ward (1982a), Weiss & Midgley (1976), Whitfield (1976), Whitfield (1977a), Whitfield (1978b), Whitfield (1988c), Whitfield & Blaber (1978a), Whitfield & Blaber (1978b), Whitfield & Blaber (1978c), Whitfield & Blaber (1978d), Whitfield & Blaber (1978e), Whitfield & Blaber (1979a), Whitfield & Blaber (1979b), Whitfield & Blaber (1979c), Whitfield & Blaber (1980), Whitfield & Cyrus (1978), Whitfield & Heeg (1977)

(c) SYNTHESES/REVIEWS: Anon. (1970c), Anon. (1973), Begg (1978), Bond (1973), Bowker & Downs (2008), Cooper (1970), Crass (1970), Crass (1978), Cyrus (1989), Cyrus et al. (2010a), Cyrus et al. (2011), Day (1981h), Draper (1965), Dutton (2004), Forbes et al. (1987), Forbes & Cyrus (1993), Forrest (1969b), Grindley

(1982), Harty (1952), Kokot (1952), Lawrie & Stretch (2011a), Mann (1996), Orme (1975a), Owen & Forbes (1997b), Robertson (1971), Robertson (1977), Starfield et al. (1989), Taljaard & Slinger (1997), Taylor (1982a), Taylor (1983), Taylor (1982b), Taylor (1987), Taylor (1991), Taylor (1993), Taylor (2007), Taylor (2008b), Taylor et al. (1987), Tinley (1971), van der Merwe (1967), Vincent (1980), Whitfield (1977c), Whitfield (1980d), Whitfield (1999), Whitfield & Taylor (2009), Whitfield et al. (2013)

(d) REPORTS/DOCUMENTS: Anon. (1951), Anon. (1960), Anon. (1962), Anon. (1969), Anon. (1970d), Anon. (1972b), Bacon (1973a), Bacon (1973b), Bacon (1974), Bain (1972), Bate et al. (2011), Berruti (1982), Blok (1976), Cameron-Dow (1974), Connell et al. (1979b), Copley (2009), Cowan (1995), Crass (1960), Crass (1976), CSIR Environmental Services (1993a), CSIR Environmental Services (1993b), CSIR Environmental Services (1993c), Davies (1964), Department of Water Affairs (1978), Department of Water Affairs (1984), Department of Water Affairs (1985), Department of Water Affairs and Forestry (2004c), Dinkele (1977), Dutton (1964), Hutchison (1976b), Hutchison (1977), Jaaback (1993), Jacobi (1971), Joubert (1953), Kriel (1966), Lawrie & Stretch (2008), Lillevang (1971), Lindley & Scott (1987), Mann-Lang (1997), Mason & Wright (1989), Natal Working Group (1981), Taylor (1983), Loudon (1984), Natal Parks Board (1976a), Natal Parks Board (1976b), Pooley & Forrest (1972), Porter & Forrest (1987), Robson (1949), Taylor (1980c), Teal (1962), van Bonde (1940), van der Elst (1978b), van Heerden (1994), van Heerden (undated), van Zijl (1971), van Zyl (1973), Vogel (1972b), Vogel & van Urk (1971), Vogel & van Urk (1975), Wager (1960), Wallace (1969), Ward (1982b), Wearne (1965), Whitfield (1977b), Winter (1975)

MGOBEZELENI ESTUARINE SYSTEM

LOCALITY: 27°32'10"S; 32°40'17"E REGION: Subtropical

CLASSIFICATION: Estuarine lake system INFORMATION: Poor

CONDITION: Good (Remarks: Estuary mouth area highly disturbed by human activities)

HEALTH (NBA ASSESSMENT): Blue (Good)

- (a) PHYSICAL/CHEMICAL:
- (b) BIOLOGICAL/ECOLOGICAL: Bruton (1980), Bruton & Appleton (1975), Miranda (2012), Miranda et al. (2011b)
- (c) SYNTHESES/REVIEWS: Begg (1978)
- (d) REPORTS/DOCUMENTS: Bruton (1975), Bruton (1976)

KOSI ESTUARINE SYSTEM

LOCALITY: 26°53'37"S; 32°52'52"E REGION: Subtropical

CLASSIFICATION: Estuarine lake system INFORMATION: Excellent

CONDITION: Good (Remarks: Maintains a diverse flora and fauna)

HEALTH (NBA ASSESSMENT): Blue (Good)

- (a) PHYSICAL/CHEMICAL: Anon. (1977), Butler et al. (1983), Ramm (1992), Wright et al. (1997)
- (b) BIOLOGICAL/ECOLOGICAL: Blaber (1978), Blaber (1982a), Blaber & Cyrus (1981), Boltt & Allanson (1975), Breen & Hill (1969), Broekhuysen & Taylor (1959), Cyrus (1980), Cyrus & Blaber (1983a), Cyrus & Blaber (1984b), Cyrus & Blaber (1984c), Fielding (2007), Forbes (1979), Forbes & Cyrus (1991), Garratt (1993), Harman et al. (1982), Harris et al. (1995), Jackson (1984), James (2001), James et al. (2008b), Kyle (1980), Kyle (1989a), Kyle (1989b), Kyle (1996), Kyle & Robertson (1997), Miranda (2012), Miranda & Perissinotto (2012), Miranda et al. (2011a), Miranda et al. (2011b), Pederson et al. (2003), Pike (1968), Rajkaran & Adams (2011), Steinke & Ward (1973), Ward et al. (1986), Whitfield (1978c), Wallace et al. (1971)
- (c) SYNTHESES/REVIEWS: Begg (1978), Begg (1980a), Day (1981h), James et al. (2001), Kyle (1990), Kyle (1993a), Kyle (1995), Moll (1978), Taylor (2008c)
- (d) REPORTS/DOCUMENTS: Anon. (1971a), Anon. (1971b), Anon. (1984), Begg (1982), Campbell & Allanson (1952), Connell et al. (1976f), Cowan (1995), Hemens et al. (1975a), Kyle (1993b), Kyle & Ward (1995), Mann-Lang (1997), Munnik (1993), Tinley (1976), Wager (1972)

GENERAL ESTUARINE REFERENCES

(a) PHYSICAL/CHEMICAL: Adams et al. (2010), Anderson (1991), Beck (2005), Boroto (1995), Branch (1987), Butzer & Helgren (1972), Callow (1995), Chew & Bowen (1971), Cooper (1990), Cooper (1991), Comrie-Grieg (1984), Cyrus (1988b), Cyrus (1988c), David (2006), Day (1981b), Day (1981c), Day (1981d), Day (1981e), de Kock & Lord (1988), Eagle & Bartlett (1984), Gardner et al. (1983), Gardner et al. (1985), Harrison (2004), Hay et al. (2005), Hemens et al. (1975), Hill (1975a), Hill et al. (1975), Hobday (1979), Huizinga (1985a), Huizinga & Gaillard (1985), Huizinga & Luger (1988), Huizinga & van Niekerk (2001), Jackson (2002), Kovács (1988), Kovács et al. (1985), Largier (1992), Largier & Slinger (1991), Lusher (1984), Martin (1987), Mather et al. (2009), Mather et al. (2011), McCormick et al. (1992), Meineke (1960), Miller (1990), National Research Institute for Oceanology (1987a), National Research Institute for Oceanology (1987b), National Research Institute for Oceanology (1987c), Orme (1973), Orme (1974), Orme (1975b), Parkinson & Stretch (2007), Reddering (1987), Reddering (1988a), Reddering & Rust (1990), Rogers (1986), SANCOR Secretariat (1989), Scharler (2000), Schulze et al. (1988), Shannon & Stander (1977), Slinger (1996), Smakhtin (2004), Stevens (2005), Stretch & Parkinson (2006b), Taljaard et al. (2009), Venayagamoorthy (2001) Venayagamoorthy & Stretch (2006), Watling et al. (1983), Watling & Watling (1982), Willis et al. (1977)

(b) BIOLOGICAL/ECOLOGICAL: Achituv & Cook (1984), Adams & Bate (1994a), Adams & Bate (1994b), Adams & Bate (1994c), Adams & Bate (1995), Adams & Bate (1996a), Adams & Bate (1996b), Adams & Bate (1999), Adams et al. (1992), Adams et al. (2004a), Adams et al. (2004b), Adams & Talbot (1992), Alexander & Ewer (1969), Allan et al. (2006), Allanson et al. (1966), Allanson et al. (1992), Appleton et al. (2009), Avis (1988), Barnabas & Guillard (1979), Barnabas & Naidoo (1981), Barnabas & Naiker (1980), Barnabas et al. (1977), Barnabas et al. (1980), Barnabas et al. (1982), Barnabas et al. (1986), Bate et al. (2013), Beckley (1986), Beckley (1988), Beckley (1989), Beckley (1990), Beckley & Connell (1996), Begg (1981c), Begg (1984b), Benfield (1984), Bennett (1989c), Bennett (1989d), Bennett (1993), Bernard (1988), Bernatzeder & Britz (2007), Bezuidenhout (2004), Bills (2000), Blaber (1973b), Blaber (1974b), Blaber (1974c), Blaber (1975a), Blaber (1975b), Blaber (1977), Blaber (1984), Blaber (1985), Blaber & Cyrus (1983), Blaber et al. (1981), Blaber & Whitfield (1977a), Blaber & Whitfield (1977b), Bok (1984a), Bok (1984b), Bok (1989), Bok & Jongbloed (1987), Boltt & Heeg (1975), Bourgeois (1948), Branch & Pringle (1987), Breen et al. (1976b), Broekhuysen (1955), Bruton (1993), Butler & Steinke (1976), Buxton & Kok (1983), Cambray & Bok (1989), Cerff (1986), Champion (1988), Christain et al. (2005), Christie (1981), Christie & Moldan (1977), Churchill (2004), Clark (1997), Cockcroft & du Preez (1989), Cockcroft & Tomalin (1987), Cockcroft (1978), Cockcroft & Forbes (1981b), Cockcroft & Forbes (1981c), Coetzee (1986), Coetzee (1988), Coetzee (1989), Coetzee (1995), Connell (1981), Connell & Airey (1979), Connell & Grindley (1974), Connell & Robertson (1986), Cooper (1991), Cooper et al. (1992), Cowley (2000), Cyrus (1980), Cyrus (1984), Cyrus & Blaber (1982a), Cyrus & Blaber (1982b), Cyrus & Blaber (1983b), Cyrus & Blaber (1984a), Cyrus & Blaber (1987a), Cyrus & Blaber (1987c), Cyrus & Martin (1988), Cyrus et al. (1993), Davey (1975), Davis et al. (2003), Day (1959), Day (1974a), Deacon & Hecht (1995), Deacon & Hecht (1996), de Freitas (1986), de Villiers & Allanson (1988), de Villiers & Allanson (1989), de Villiers & Hodgson (1993), de Villiers et al. (1989), Drennan (1986), du Preez (1987), du Preez & Cockcroft (1988a), du Preez & Cockcroft (1988b), du Preez et al. (1986a), du Preez et al. (1986b), Dye & Lasiak (1986), Edgcumbe (1980), Ellender et al. (2012), Emmerson (1985b), Emmerson (1985c), Emmerson & Alexander (1986), Emmerson (1994), Emmerson et al. (2003), Farrant (1986), Farrant et al. (1987), Fearnhead & Fabian (1971), Fielding et al. (1988), Forbes (1973), Forbes (1974), Forbes (1977), Forbes (1978), Forbes (1998), Forbes & Benfield (1985), Forbes & Hill (1966), Forbes et al. (1994), Fowles & Archibald (1987), Garcia Rodriguez (1994), Goeck (2005), Gordon et al. (2012), Grange & Cretchley (1995), Griffiths (1996), Griffiths & Hecht (1995), Grindley (1964), Grindley (1965), Grindley (1972), Grindley (1977), Grobler & Cyrus (2003), Grobler et al. (2003), Guillet & Furness (1985), Gundry (1985), Gye-Ababio (2002), Gyedu-Ababio & Baird (2006), Haigh & Whitfield (1993), Hanekom & Baird (1987), Harris (1991), Harris (1996), Harris et al. (1988), Harris et al. (1991), Harrison (2002), Harrison (2003), Harrison (2005), Harrison & Whitfield (2006a), Harrison & Whitfield (2006b), Harrison & Whitfield (2012), Harrison et al. (1986), Hart (1981), Hay & Breen (1993), Hay & Breen (1995), Hay et al. (1995), Hecht & van der Lingen (1992), Henninger et al. (2009), Henninger et al. (2010), Henriques et al. (2012), Henry et al. (1977), Hill (1967), Hill (1971), Hill (1974), Hill (1975b), Hill (1976), Hill (1977), Hill (1978), Hill (1979a), Hill (1980), Hill (1981a), Hill & Allanson (1971), Hill & Forbes (1979), Hill & Koopowitz (1975), Hilmer & Bate (1983), Hodgson & de Villiers (1986), Hodgson et al. (1987), Hoppe-Speer et al. (2011), Hughes (1970), Isla & Perissinotto (2004), Jackson et al. (2005), James et al. (2003), James et al. (2004), James et al. (2008a), Jerling & Wooldridge (1989), Jooste (2004), Kaambo (2006), Katua (1996), Klopper (2005), Knox (2003), Lambert et al. (1987), Lambert et al. (1989), Lasiak (1981), Lasiak (1983a), Lasiak (1983b), Lasiak (1984), Lucas & Newell (1984), Lucas et al. (1987), Lukey et al. (2006), Malan (1986), Malan (1990), Malan et al. (1988), Mann & Pradervand (2007), Mann & Steinke (1988), Marais (1978), Marais (1980), Marais (1982), Marais (1984), Marais (1988), Marais (1990),

Marais & Venter (1991), Marshall et al. (2001), Marshall et al. (2003), Martin (1983), Martin (1988), Martin (1989), Martin (1990), Martin & Blaber (1983), Martin & Blaber (1984), Martin & Heemstra (1988), Masson (1975), McFarlane (1970), McLachlan (1974), McLachlan & Erasmus (1974), Mehl (1973), Melville-Smith et al. (1981), Minne (2003), Mzimela et al. (2002), Mzimela et al. (2003), Naidoo (1983), Naidoo (1985), Naidoo (1986), Naidoo (1987), Naidoo (1988), Naidoo (1990), Naidoo & Mundree (1993), Naidoo & Naidoo (1981), Naidoo & Naidoo (1992), Naidoo & Naicker (1992), Naidoo & Rughunanan (1992), Naidoo et al. (1991), Naidoo et al. (1992), Naidoo et al. (1997), Neira et al. (1988), Norton (2005), Ntlabati (2003), O'Callaghan (1994a), Owen (2003), Palmer (1980b), Papadopoulos et al. (2002), Papadopoulos et al. (2006), Parker et al. (2011), Parkinson (2007), Paterson (1995b), Paterson & Whitfield (2000b), Pattrick et al. (2007), Pereyra Lago (1987), Pereyra Lago (1988), Pereyra Lago (1989), Pereyra Lago (1993b), Perissinotto et al. (2003), Pierce (1982), Pillay & Webster (1997), Pillay et al. (2007a), Pillay et al. (2007b), Pillay et al. (2007c), Pillay et al. (2009), Pillay et al. (2012), Pooley (1975), Pradervand (1999), Pradervand & Baird (2002), Puttick (1977), Puttick (1980), Quinn (1998), Quinn et al. (1999), Rajkaran et al. (2009), Read (1983b), Read (1984), Read (1986), Read & Whitfield (1989), Reavell & Cyrus (1989), Roberts (1992), Robertson (1981), Robertson (1987), Robertson (1989), Robertson & Kruger (1994), Romer (1990), Romer & McLachlan (1986), Ryan et al. (1986), Ryan et al. (1988), Schlacher & Wooldridge (1996d), Schlacher & Wooldridge (1996e), Schlacher & Wooldridge (1996f), Schlacher (1996), Schleyer & Wallace (1986), Schramm (1989), Schramm (1991), Siebert & Branch (2005a), Siebert & Branch (2005b), Siebert & Branch (2006), Siebert & Branch (2007), Snow (2007), Sogavisa (2001), Stauth (1987), Steinke (1979), Steinke (1986b), Steinke & Charles (1987), Steinke & Jones (1993), Steinke & Naidoo (1991), Steinke et al. (1993), Stevens (2005), Strydom & d'Hotman (2005), Strydom & Neira (2006), Summers (1977), Tabot. & Adams (2012), Tabot & Adams (2013), Taljaard et al. (2007), Talbot et al. (1990), Talbot & Baird (1985a), Talbot & Baird (1985b), Teske (2000), Teske & Wooldridge (2004), Teske et al. (2006), Teske et al. (2007a), Teske et al. (2007c), Tilney & Hecht (1990), Tilney & Hecht (1993), Tilney & Hecht (1993), Turpie (1994), Turpie & Hockey (1993), Turpie & Hockey (1996), Turpie et al. (2004), Underhill (1987), van As et al. (2001), van der Elst et al. (1993), van der Horst (1978), van der Horst & Cross (1978), van der Horst & Erasmus (1981), van der Horst & Lasiak (1989), van der Walt & Mann (1998), van der Westhuizen (2007), Vorsatz (2000), Vorwerk (2000), Vorwerk (2006), Vosloo (2004), Vrdoljak & Hart (2007), Wallace (1974), Wallace (1975a), Wallace (1975b), Wallace et al. (1984a), Wallace & Schleyer (1979), Wallace & van der Elst (1975), Walker (2004), Warwick (2002), Watt-Pringle & Strydom (2003), Webb et al. (1987), Webb et al. (1997), Webb & Wooldridge (1989), White & Bruton (1983), Whitfield (1985), Whitfield (1987a), Whitfield (1987b), Whitfield (1989c), Whitfield et al. (1989), Whitfield (1995a), Whitfield (1995b), Whitfield & Blaber (1976), Whitfield & Blaber (1979d), Whitfield et al. (1981), Winch & Hodgson (2007), Wooldridge (1994a), Wooldridge (1994b), Wooldridge (2010), Wooldridge & Loubser (1996), Wortmann (1999), Wynberg & Branch (1991), Wynberg & Branch (1994), Zoutendyk & Bickerton (1988)

(c) SYNTHESES/REVIEWS: Adams (1992), Adams (2001), Adams et al. (1999), Allanson (1981), Allanson (1982), Allanson (1992), Allanson (2000c), Allanson (2001), Allanson & Baird (1999), Allanson & Winter (1999), Allanson et al. (1999), Badenhorst (1986), Baird (1999), Baird et al. (1985), Begg (1978), Begg (1984a), Begg (1986b), Berjak (1985), Berjak et al. (2011), Blaber (1980a), Blaber (1981b), Blaber (1987), Blaber (1991), Blaber (1997), Blaber (2000), Bok (1980), Bok (1988), Borja et al. (2008), Bowd et al. (2012), Boyd et al. (2001), Branch & Branch (1981), Branch et al. (1994), Breen (2001), Breen & McKenzie (2001), Breen et al. (2001), Bruton (1985), Bruton (1996a), Bruton (1996b), Bruton et al. (1987), Cloete (1992), Coetzee et al. (1996), Colloty (2000), Colloty et al. (2002), Cooper (1994b), Cooper (2001), Cooper & Summers (1976), Cooper et al. (1994a), Cooper et al. (1994b), Cooper et al. (1995), Cooper et al. (1999), Council for the Environment (1989), Council for the Environment (1991), Cowley et al. (1998), Cyrus (1991c), Cyrus & Martin (1991), Davies & Day (1986), Day (1951), Day (1952), Day (1964), Day (1974b), Day (1980), Day (1981a), Day (1981f), Day (1981g), Day (1981h), Day (2000), Day et al. (1981), Day & Grindley (1981a), Day & Grindley (1981b), Dent & Breen (2001), de Villiers et al. (1999), Donnelly et al. (1984), Driver et al. (2005), Dye & Furstenberg (1981), Elliott (2007), Emmerson (1988), Forbes & Cyrus (1993), Gess (1995), Giffen (1963), Grindley (1974), Grindley (1980), Grindley (1981), Grindley & Heydorn (1979), Grindley & von Schirnding (1983), Harrison (2001), Harrison & Whitfield (2004), Harrison & Whitfield (2008), Hart (1995), Hart & Allanson (1975), Hart & Allanson (1976), Heinecken et al. (1983), Heydorn (1972a), Heydorn (1972b), Heydorn (1973), Heydorn (1976), Heydorn (1979), Heydorn (1981a), Heydorn (1981b), Heydorn (1982), Heydorn (1986), Heydorn (1989), Heydorn & Tinley (1980), Hill (1981b), Hilmer (1991), Hilmer (1992), Hockey & Turpie (1999), Hockey et al. (1992), Hodgson (2010), Howard-Williams (1980), Jackson et al. (1984), James et al. (2007a), Jezewski & Roberts (1986), Lamberth & Turpie (2003a), Lamberth & Turpie (2003b), Lubke (1985), Lubke (1988), Lubke (1998), Lubke & van Wijk (1988), Macnae (1956b), Macnae (1963), Maggs et al. (2012), Mander (2001), Marais (1985), Marais & Winter (1988), Maree et al. (2000), Maree et al. (2003), Marine Reserves Task Group (1997), McKenzie (2001), Moll et al. (1971), Moll & Werger (1978), Morant (1981), Morant (1983b), Morant (1991), Morant & Quinn (1999), Ngcobo et al. (2001), O'Callaghan (1990a), O'Callaghan (1990b), Owen (1998/99), Perissinotto et al. (2010a), Perissinotto et al. (2010b), Perry (1989), Potter et al. (1990), Ramm (1988), Ramm (1990), Ramm et al. (1992), Ramm et al. (1994), Reddering

(1980), SANCOR (1983), SANCOR (1984), SANCOR (1985), SANCOR (1988), Schlacher & Wooldridge (1996c), Schleyer (1986b), Schumann (2001), Schumann et al. (1999), Siegfried (1978), Siegfried (1981), Slinger & Breen (1995), Smith & Heemstra (1990), Snow & Taljaard (2007), Sowman (1990b), Sowman & Glazewski (1987), Steinke (1972b), Steinke (1995), Steinke (1999), Taljaard (2007), Tattersall (1951), Taylor & Cunningham (1983), Turpie (1995), Turpie et al. (2002), Turpie (2004), van der Elst (1988), van Driel & Breen (2001) Wallace (1977), Wallace et al. (1984b), Ward & Steinke (1982), Warren (1964), Whitfield (1980e), Whitfield (1983), Whitfield (1988d), Whitfield (1989g), Whitfield (1990a), Whitfield (1990b), Whitfield (1990c), Whitfield (1991), Whitfield (1992b), Whitfield (1993c), Whitfield (1994c), Whitfield (1994d), Whitfield (1994e), Whitfield (1995c), Whitfield (1996a), Whitfield (1996b), Whitfield (1996c), Whitfield (1996d), Whitfield (1997), Whitfield (1998), Whitfield (2001a), Whitfield (2001b), Whitfield (2002), Whitfield (2005a), Whitfield (2005b), Whitfield (2005c), Whitfield (2010), Whitfield & Bate (2007), Whitfield & Bok (1998), Whitfield & Bruton (1989), Whitfield & Bruton (1996), Whitfield & Elliott (2002), Whitfield & Harrison (2008), Whitfield & Lubke (1998), Whitfield & Marais (1999), Whitfield & Swart (1990), Whitfield & Wooldridge (1994), Whitfield et al. (2012a), Whitfield et al. (2012b), Whitfield et al. (2012c), Williams & Randall (1995), Wooldridge (1975), Wooldridge (1998), Wooldridge (1999), Wortmann et al. (1997), Wortmann et al. (1998)

(d) REPORTS/DOCUMENTS: Adams (1994), Adams et al. (2004b), Allanson (1980), Anon. (1990), Beckley (1985b), Begg (1980c), Begg (1984c), Begg (1985), Blaber (1980b), Blaber (1982b), Blaber (1983), Boyd et al. (2000), Breen et al. (2001), Breen et al. (2004a), Breen et al. (2004b), Brownlie (1988), Chmelik et al. (1975), Cooper (1968), Cooper et al. (1992), Council for Scientific and Industrial Research (1984-1986), Coward (1981), Cowley et al. (2003), Crowther (1987), Crowther (1988b), de Freitas (1980), de Kock (1985), Department of Constitutional Development & Planning (1983), Department of Planning (1971), Donnelly (1981), Duvenage (1983), Environmental Advisory Services (1991b), Gaigher (1985), Gardner & Archibald (1992), Grindley & Cooper (1979), Hamman & Gaigher (1979), Harrison et al. (2000), Hay (2007a), Hay (2007b), Hay & McKenzie (2005), Hay et al. (2010), Grindley (1973), Heath et al. (2005), Hemens & Warwick (1972), Heydorn (1977), Hosking et al. (2004), Jennings (2005), Lin (2005), McGwynne et al. (2007), Moes (1979), National Research Institute for Oceanology (1981e), Noble & Hemens (1978), Perry (1981-1988), Palmer et al. (2008), Ramm et al. (1986), Reddering (1985), Robinson & de Graaff (1994), Rodriguez (1993), Rowlands (1983), SANCOR (1989), Shackleton (1993), Slinger (2000), Slinger et al. (1998), Taljaard et al. (2003), Taljaard et al. (2004), Turpie & Clark (2006), Turpie & Clark (2007), Underhill & Cooper (1982-1984), Underhill et al. (1980), van Ballegooyen et al. (2007), van Niekerk & Turpie (2012), Wallace et al. (1983), Watling (1982), Watling et al. (1980b), Watling et al. (1982), Wepener et al. (2006), Whitfield (1992c), Whitfield (1992d), Whitfield (1994f), Whitfield (2000), Whitfield et al. (2000), Whitfield & Cowley (2010), Wood et al. (2003), Zwamborn (1980)

ESTUARINE BIBLIOGRAPHY

- Achituv, Y. & Cook, P.A. 1984. The influence of temperature variations and thermal pollution on various aspects of the biology of the prawn *Palaemon pacificus* (Stimpson). Journal of Experimental Marine Biology and Ecology 74: 291-302.
- Acuna, F.H., Excoffon, A.C. & Griffiths, C.L. 2004. First record and redescription of the introduced sea anemone *Sagartia ornata* (Holdsworth, 1855) (Cnidaria: Actiniaria: Sagartiidae) from South Africa. African Zoology 39(2): 314-318.
- Adams, J.B. 1991. The distribution of estuarine macrophytes in relation to freshwater in a number of eastern Cape estuaries. MSc thesis, University of Port Elizabeth, Port Elizabeth.
- Adams, J.B. 1992. The importance of fresh water in the maintenance of estuarine plants. The Naturalist 36(2): 19-24.
- Adams, J.B. 1994. The importance of freshwater to the survival of estuarine plants. PhD thesis, University of Port Elizabeth, Port Elizabeth.
- Adams, J.B. 2001. The importance and freshwater requirements of South Africa's estuaries. SA Waterbulletin 27(6): 16-19.
- Adams, J.B. 2003. Plants in support of estuary management including the freshwater requirements of temporarily open/closed estuaries of supertidal salt marsh and the use of benthic microalgae as indicators of estuarine trophic status. University of Port Elizabeth, Port Elizabeth.
- Adams, J.B. (ed.) 2004. Contributions to information requirements for the implementation of resource directed measures for estuaries. Volume 1. Improving the biodiversity importance rating of South African estuaries. WRC Report No. 1247/1/04: 121 pp.
- Adams, J., Akoto, W., Chege, J., Dikgang, J., Hay, D., Hosking, J.G., Hosking, S.G., Papadopoulos, I., Huizinga, P., Mckenzie, M., Mlangeni, M., Nyagoba, D., Oliver, C., Potgieter, M., Sale, M., Sharp, G.D., Van der Westhuizen, H., Wasswa, F., Whitfield, A., Wooldridge, T. & du Preez, M. 2010. The valuation of estuary services in South Africa specifically regarding changes to estuary services as a result of reductions to fresh water inflows. WRC Report No. 1413-1-10.
- Adams, J.B. & Bate, G.C. 1994a. The effect of salinity and inundation on the estuarine macrophyte *Sarcocornia perennis* (Mill.) A.J. Scott. Aquatic Botany 47: 341-348.
- Adams, J.B. & Bate, G.C. 1994b. The ecological implications of tolerance to salinity by *Ruppia cirrhosa* (Petagna) Grande and *Zostera capensis* Setchell. Botanica Marina 37: 449-456.
- Adams, J.B. & Bate, G.C. 1994c. The tolerance to desiccation of the submerged macrophytes *Ruppia cirrhosa* (Petagna) Grande and *Zostera capensis* Setchell. Journal of Experimental Marine Biology and Ecology 183: 53-62.
- Adams, J.B. & Bate, G.C. 1995. The ecological implications of salinity and inundation tolerance in the estuarine halophyte, *Spartina martima* (Curtis) Fernald. Aquatic Botany 52: 183-191.
- Adams, J.B. & Bate, G.C. 1996a. Understanding the freshwater requirements of estuarine plants. In: Salman, A.H.P.M., Langeveld, M.J. & Bonazountas, M. (eds), Coastal Management and Habitat Conservation, pp. 181-192. EUCC, Leiden, The Netherlands.
- Adams, J.B. & Bate, G.C. 1996b. The influence of freshwater management on estuarine micro algae in semi-arid areas. In: Salman, A.H.P.M., Langeveld, M.J. & Bonazountas, M. (eds), Coastal Management and Habitat Conservation, pp. 203-211. EUCC, Leiden, The Netherlands.
- Adams, J.B. & Bate, G.C. 1999. Growth and photosynthetic performance of *Phragmites australis* in estuarine waters: a field and experimental evaluation. Aquatic Botany 64: 359-367.

- Adams, J.B., Bate, G.C. & O'Callaghan, M. 1999. Primary producers. In: Allanson, B.R. & Baird, D. (eds), Estuaries of South Africa, pp. 91-117. Cambridge University Press, Cambridge.
- Adams, J.B., Bate, G.C., Harrison, T.D., Huizinga, P., Taljaard, S., van Niekerk, L., Plumstead, E., Whitfield, A.K. & Wooldridge, T.H. 2002. A method to assess the freshwater inflow requirements of estuaries and application to the Mtata Estuary, South Africa. Estuaries 25(6B): 1382-1393.
- Adams, J.B., Colloty, B.M. & Bate, G.C. 2004a. The distribution and state of mangroves along the coast of Transkei, Eastern Cape Province, South Africa. Wetlands Ecology and Management 12: 531-541.
- Adams, J.B., Cyrus, D., Minni, C., Mzimela, M., Viljoen, A. & Taljaard, S. (eds) 2004b. Contributions to information requirements for the implementation of Resource Directed Measures for estuaries. Volume 2: Quantifying the effect of changes in water quality on estuarine biota. WRC Report No. K5/1247.
- Adams, J.B., Grobler, A., Rowe, C., Riddin, T., Bornman, T.G. & Ayres, D.R. 2012. Plant traits and spread of the invasive salt marsh grass, *Spartina alterniflora* Loisel., in the Great Brak Estuary, South Africa. African Journal of Marine Science 34(3): 313-322.
- Adams, J.B., Knoop, W.T. & Bate, G.C. 1992. The distribution of estuarine macrophytes in relation to freshwater. Botanica Marina 35: 215-226.
- Adams, J.B. & Talbot, M.M. 1992. The influence of river impoundment on the estuarine seagrass *Zostera* capensis Setchell. Botanica Marina 35: 69-75.
- Addo-Bediako, A. 1998. Community structure, abundance and diversity of fish in the Swartkops Estuary salt marshes. MSc thesis, University of Port Elizabeth, Port Elizabeth.
- Alexander, S.J. & Ewer, D.W. 1969. A comparative study of some aspects of the biology and ecology of *Sesarma catenata* Ort. and *Cyclograpsus punctatus* M. Edw. with additional observations on *Sesarma meinerti* De Man. Zoologica Africana 4: 1-35.
- Alexander, W.J.R. 1976. Some comment on the hydrology of the Mkuze swamp system. In: Heydorn, A.E.F. (ed.), Proceedings of the St Lucia Scientific Advisory Council Workshop Meeting Charters Creek 15-17 February 1976, Paper 6: 7 pp. Natal Parks, Game and Fish Preservation Board, Pietermaritzburg.
- Allan, E.L. & Froneman, P.W. 2008a. Trophic interactions amongst the plankton in the temporarily open/closed East Kleinemonde Estuary, South Africa. African Journal of Aquatic Science 33(2): 167-174.
- Allan, E.L. & Froneman, P.W. 2008b. Spatial and temporal patterns in bacterial abundance, production and viral infection in a temporarily open/closed southern African estuary. Estuarine, Coastal and Shelf Science 77: 731-742.
- Allan, E.L., Froneman, P.W. & Hodgson, A.N. 2006. Effects of temperature and salinity on the standard metabolic rate (SMR) of the caridean shrimp *Palaemon peringueyi*. Journal of Experimental Marine Biology and Ecology 337: 103-108.
- Allanson, B.R. 1980. Estuaries: history and importance. In: Walker, C. (ed.), Proceedings of an International Symposium on Habitats and their Influence on Wildlife, pp. 123-130. Endangered Wildlife Trust, Pretoria.
- Allanson, B.R. 1981. The coastal lakes of southern Africa. In: Day, J.H. (ed.), Estuarine Ecology with Particular Reference to Southern Africa, pp. 331-344. A.A. Balkema, Cape Town.
- Allanson, B.R. 1982. The energy base of aquatic systems in South Africa. Journal of the Limnological Society of southern Africa 8: 47-53.
- Allanson, B.R. 1991. Development proposals for the Leisure Isle Boat Club small boat harbour on Leisure Isle, Knysna, and an assessment of their environmental impact. Allanson Associates, Knysna, Unpublished report.
- Allanson, B.R. 1992. An assessment of the SANCOR Estuaries Research Programme from 1980 to 1989. Committee for Marine Science Occasional Report No. 1: 72 pp.

- Allanson, B.R. 2000a. The Knysna Basin Project reviewed research findings and implications for management. Transactions of the Royal Society of South Africa 55(2): 97-100.
- Allanson, S. 2000b. Bibliography of scientific and environmental literature (published and unpublished), relating to the Knysna Basin: lagoon, estuary, river and catchment. Transactions of the Royal Society of South Africa 55(2): 223-237.
- Allanson, B.R. 2000c. Sensitivity of estuaries. African Journal of Aquatic Science 25: 9-12.
- Allanson, B.R. 2001. Some factors governing the water quality of microtidal estuaries in South Africa. Water SA 27(3): 373-386.
- Allanson, B.R. & Baird, D. 1999. Fifteen years on! Or one hundred and fifty years on! In: Allanson, B.R. & Baird, D. (eds), Estuaries of South Africa, pp. 1-3. Cambridge University Press, Cambridge.
- Allanson, B.R., Baird, D. & Heydorn, A.E.F. 1999. Perspectives. In: Allanson, B.R. & Baird, D. (eds), Estuaries of South Africa, pp. 321-327. Cambridge University Press, Cambridge.
- Allanson, B.R. & Fearon, J.J. 2012. Growth rate of juvenile *Siphonaria compressa* (Gastropoda: Pulmonata). Invertebrate Reproduction and Development DOI:10.1080/07924259.2011.646447.
- Allanson, B.R. & Grange, N. 1996. Knysna's new environmental laboratory. South African Journal of Science 92 (2): 50-92.
- Allanson, B.R. & Herbert, D.G. 2005. A newly discovered population of the critically endangered false limpet *Siphonaria compressa* Allanson, 1958 (Pulmonata: Siphonariidae), with observations on its reproductive biology. South African Journal of Science 101: 95-97.
- Allanson, B.R., Hill, B.J., Boltt, R.E. & Schultz, V. 1966. An estuarine fauna in a freshwater lake in South Africa. Nature, London 209: 532-533.
- Allanson, B.R. & Howard-Williams, C. 1984. A contribution to the chemical limnology of Swartvlei. Archiv für Hydrobiologie 99: 133-159.
- Allanson, B.R., Maree, B. & Grange, N. 2000a. An introduction to the chemistry of the water column of the Knysna Estuary with particular reference to nutrients and suspended solids. Transactions of the Royal Society of South Africa 55(2): 141-162.
- Allanson, B.R., Nettleton, J. & de Villiers C.J. 2000b. Benthic macrofauna richness and diversity in the Knysna Estuary: a 50 year comparison. Transactions of the Royal Society of South Africa 55(2): 177-185.
- Allanson, B.R. & Msizi, S.C. 2005. Reproduction and growth of the endangered siphonariid limpet *Siphonaria compressa* (Pulmonata: Basommatophora). Invertebrate Reproduction and Development 54(3): 151-161.
- Allanson, B.R. & Read, G.H.L. 1987. The response of estuaries along the south eastern coast of southern Africa to marked variation in freshwater inflow. Institute for Freshwater Studies, Rhodes University, Grahamstown, Special Report No. 2/87: 40 pp.
- Allanson, B.R. & Read, G.H.L. 1995. Further comment on the response of Eastern Cape Province estuaries to variable freshwater flows. Southern African Journal of Aquatic Sciences 21: 56-70.
- Allanson, B.R., Skinner, D. & Imberger, J. 1992. Flow in prawn burrows. Estuarine, Coastal and Shelf Science 35: 253-266.
- Allanson, B.R. & Whitfield, A.K. 1982. Swartvlei ecosystem. Institute for Freshwater Studies, Rhodes University, Special Report No. 82/1: 6 pp.
- Allanson, B.R. & Whitfield, A.K. 1983. The limnology of the Touw River floodplain. South African National Scientific Programmes Report No. 79: 1-35.
- Allanson, B.R. & Winter, D. 1999. Chemistry. In: Allanson, B.R. & Baird, D. (eds), Estuaries of South Africa, pp. 53-89. Cambridge University Press, Cambridge.

- Allanson, S. 2000. Bibliography of scientific and environmental literature (published and unpublished), relating to the Knysna Basin: lagoon, estuary, river and catchment. Transactions of the Royal Society of South Africa 55(2): 223-237.
- Allesina, S., Bondavalli, C. & Scharler, U.M. 2005. The consequences of the aggregation of detritus pools in ecological networks. Ecological Modelling 189: 221-232.
- Anandraj, A. 2008. Spatio-temporal variation of microalgal biomass and production in two South African temporarily open/closed estuaries. PhD thesis, University of KwaZulu-Natal, Durban: 155 pp.
- Anandraj, A., Perissinotto, R. & Nozais, C. 2007. A comparative study of microalgal production in a marine versus a river-dominated temporarily open/closed estuary, South Africa. Estuarine, Coastal and Shelf Science 73: 768-780.
- Anandraj, A., Perissinotto, R., Nozais, C. & Stretch, D. 2008. The recovery of microalgal production and biomass in a South African temporarily open/closed estuary, following mouth breaching. Estuarine, Coastal and Shelf Science 79: 599-606.
- Anderson, C.R. 1991. Copper complexation along a salinity gradient. MSc thesis, University of Port Elizabeth, Port Elizabeth.
- Anderson, E.J. 1990. One dimensional hydrodynamic and water quality model for St Lucia estuary. CSIR Research Report 688: 30 pp.
- Anderson, M. 2006. Birds of the Orange River estuary and surrounding area. Avian Demography Unit, University of Cape Town, Rondebosch: 92 pp.
- Angelino, M.I. & della Croce, N. 1975. Osservazioni sul ciclo biologico di *Penila avirostris* Dana in acque sudafricana: banco Agulhas e lagune di Knysna. Cahiers de biologie marine 14: 551-558.
- Anon. 1951. Reclamation of St Lucia Bay. Farmers Weekly 82: 53.
- Anon. 1960. Unique African wonderland threatened by new dangers. Veldtrust May/June: 4.
- Anon. 1962. Urgent need for an ecological survey of St Lucia area. Veldtrust July/August: 11.
- Anon. 1965. Lifeline to the sea a study of siltation at St Lucia. Scientiae 6(5): 10-14.
- Anon. 1969. Lake St Lucia is dying! African Aquarist 2(12): 16-17.
- Anon. 1970a. Restoring the balance of nature by computer. Construction in Southern Africa 15(1): 33-37.
- Anon. 1970b. The flying crocs. Paratus 21(10): 54-59.
- Anon. 1970c. Salinity killing St Lucia. African Aquarist 3(9): 8.
- Anon. 1970d. Dedicated issue on Lake St Lucia. Natal Wildlife 11(3): 1-25.
- Anon. 1971a. Kaap-Kunene plan prawn farm on Kosi Bay lakes. South African Shipping News and Fishing Industry Review 26(5): 64-67.
- Anon. 1971b. Protection for Kozi Bay? Natal Wildlife 12(2): 22-23.
- Anon. 1972a. Richards Bay harbour project. South African Shipping News and Fishing Industry Review 27(11): 25-27.
- Anon. 1972b. St Lucia saved. African Aquarist 5(8): 14.
- Anon. 1973. St Lucia Lake symposium. South African Journal of Science 69: 196.
- Anon. 1974a. Environmental study, Swartkops River Basin. City Engineers Department Technical Data Report, Port Elizabeth.

- Anon. 1974b. The 1890 court battle over Durban's mangroves. African Wildlife 28(2): 33-36.
- Anon. 1974c. Richards Bay Port in the making. South African Shipping News and Fishing Industry Review 29(8): 29-31.
- Anon. 1975. Mkuze river flowing into Lake St Lucia. Environment RSA 2(2).
- Anon. 1977. Thirty-Fourth Steering Committee meeting: marine disposal of effluent May 1977: Progress Report No. 33: Section C Estuarine Surveys Part VI: The Kosi Bay Estuarine Lake. CSIR, Durban.
- Anon. 1978. Marine life recovers at Richards Bay. South African Shipping News and Fishing Industry Review 33(3): 41-43.
- Anon. 1979. Bombing the birds? African Wildlife 33(4): 24-26.
- Anon. 1981. Pink backed pelicans come back to breed. Environment RSA 8(5): 3.
- Anon. 1984. Kosi Bay Nature Reserve: Management plan. Natal Parks, Game and Fish Preservation Board, Pietermaritzburg.
- Anon. 1990. Notes on Green Series Reports. CSIR Report 688: 30 pp.
- Appleton, C.C., Forbes, A.T. & Demetriades, N.T. 2009. The occurrence, bionomics and potential impacts of the invasive freshwater snail *Tarebia granifera* (Lamarck, 1822) (Gastropoda:Thiaridae) in South Africa. Zoologische Mededelingen Leiden 83(4): 525-536.
- Archibald, C.G.M. & Warwick, R.J. 1975a. 6. The Ifafa estuary. (b) Aspects of the limnology of the Ifafa lagoon in relation to its possible eutrophication. CSIR Natal Annual Report pp. 359-402.
- Archibald, C.G.M. & Warwick, R.J. 1975b. 6. The Ifafa estuary. (c) Further eutrophication studies conducted during 1972. CSIR Natal Annual Report pp. 404-446.
- Archibald, C.G.M. & Warwick, R.J. 1975c. 6. The Ifafa estuary. (d) Follow-up eutrophication studies 1974-75. CSIR Natal Annual Report pp. 448-455.
- Atkinson, L., Hutchings, K., Clark, B., Turpie, J., Steffani, N., Robinson, T. & Duffell-Canham, A. 2006. State of the Bay: Saldanha Bay and Langebaan Lagoon (Technical Report). Anchor Environmental Consultants cc, Cape Town.
- Attwood, C.G., Cowley, P.D., Kerwath, S.E., Næsje, T.F., Økland, F. & Thorstad, E.B. 2007. First tracking of white stumpnose *Rhabdosargus globiceps* (Sparidae) in a South African marine protected area. African Journal of Marine Science 29(1): 147-151.
- Avis, A.M. 1988. Temperature and salinity tolerance of adult hermit crabs, *Diogenes brevirostris*, Stimpson (Crustacea:Decapoda:Anomura). South African Journal of Zoology 23: 351-353.
- Bacon, C.J. 1973a. Lake St Lucia height control survey Report on levelling surveys undertaken in November/December 1973. Unpublished report, Department of Land Surveying, University of Natal, Durban.
- Bacon, C.J. 1973b. Phase 2 of the Lake St Lucia height control survey. Unpublished report, Department of Land Surveying, University of Natal, Durban: 5 pp.
- Bacon, C.J. 1974. Height control survey of Eastern Shores: A report on the height control survey undertaken in November/December 1974. Unpublished report, Department of Land Surveying, University of Natal, Durban: 5 pp.
- Badenhorst, P. 1985. Voorgestelde baggerwerk in die Swartkopsrivier. National Research Institute for Oceanology, Stellenbosch, Unpublished report OX/CSE3/5.
- Badenhorst, P. 1986. Effect of dredging on estuarine environments: alternative disposal sites and dredging guidelines. CSIR Report T/SEA 8613: 1-20.

- Badenhorst, P. 1988a. Report on the dynamics of the Kleinemonde west and east estuaries. CSIR Report EMA/T 8805.
- Badenhorst, P. 1988b. St Lucia dredging monitoring. CSIR report EMA/C 8878.
- Bain, C.A.R. 1972. Lake St Lucia estuary dispersion study: 19 25 October 1972. Unpublished report, Southern Universities Nuclear Institute, Faure, Cape Province: 12 pp.
- Baird, D. 1978. Fecundity of *Sesarma catenata* Ortman (Grapsidae: Crustacea) occurring in salt marshes of the Swartkops estuary, Port Elizabeth. South African Journal of Science 74: 31-32.
- Baird, D. 1979. Aspects of the ecology of the Kromme River estuary. Environment RSA 6(1): 1-6.
- Baird, D. 1992. The Swartkops estuary: a cause for concern. The Naturalist 36(1): 35-40.
- Baird, D. 1999. Estuaries as ecosystems: a functional and comparative analysis. In: Allanson, B.R. & Baird, D. (eds), Estuaries of South Africa, pp. 269-288. Cambridge University Press, Cambridge.
- Baird, D., Evans, P., Milne, H. & Pienkowski, M.W. 1985. Utilization by shore birds of benthic invertebrate production in shallow water marine ecosystems. Oceanography and Marine Biology: Annual Review 23: 573-597.
- Baird, D., Hanekom, N.M.& Grindley, J.R. 1986. Report No. 23: Swartkops (CSE 3). In: Heydorn, A.E.F. & Grindley, J.R. (eds), Estuaries of the Cape. Part 2. Synopses of Available Information on Individual Systems. CSIR Research Report No. 422: 82 pp.
- Baird, D. & Heymans, J.J. 1996. Assessment of ecosystem changes in response to freshwater inflow of the Kromme River Estuary, St Francis Bay, South Africa: a network analysis approach. Water SA 22: 307-318.
- Baird, D., Marais, J.F.K. & Bate, G.C. 1992. An environmental analysis for the Kromme River area to assist in the preparation of a structure plan. Institute for Coastal Research, University of Port Elizabeth: 56 pp.
- Baird, D., Marais, J.F.K. & Daniel, C. 1996. Exploitation and conservation of angling fish in two South African estuaries. Aquatic Conservation: Marine and Freshwater Ecosystems 6: 319-330.
- Baird, D., Marais, J.F.K. & Martin, A.P. 1988. The Swartkops estuary. In: Proceedings of a symposium held on 14 and 15 September 1987 at the University of Port Elizabeth. South African National Scientific Programmes Report No. 156: 101 pp.
- Baird, D., Marais, J.F.K. & Wooldridge, T. 1981. The influence of a marine canal system on the ecology of the Kromme estuary, St Francis Bay. South African Journal of Zoology 16: 21-34.
- Baird, D., McGlade, J.M. & Ulanowicz, R.E. 1991. The comparative ecology of six marine ecosystems. Philosophical Transactions of the Royal Society of London, Series B 333: 15-29.
- Baird, D., Reddering, J.S.V. & Winter, P.E.D. 1983. Hydrodynamics and sedimentation of the Bushman's River estuary, eastern Cape. South African Journal of Science 79: 154-155.
- Baird, D. & Ulanowicz, R.E. 1993. Comparative study on the trophic structure, cycling and ecosystem properties of four tidal estuaries. Marine Ecology Progress Series 99: 221-237.
- Baird, D., Uncles, R.J. & Reddering, J.S.V. 1981. Studies on the hydrodynamics and sedimentation of the Bushman's River estuary, eastern Cape coast Zoology Department, University of Port Elizabeth, Report Series No. 19: 25 pp.
- Baird, D. & Winter, P.E.D. 1990a. Tidal exchange of nitrogen and phosphorous between a shallow, well mixed estuary and the coastal environment, Algoa Bay. In: Coastal and Estuarine Studies. Springer-Verlag, New York.

- Baird, D. & Winter, P.E.D. 1990b. Annual flux budget of dissolved inorganic nutrients through a well mixed estuary. Estuarine water quality management: monitoring, modelling and research. In: Coastal and Estuarine Studies. Springer-Verlag, New York.
- Baird, D. & Winter, P.E.D. 1992. Flux of inorganic nutrients and particulate carbon between a *Spartina maritima* salt marsh and the Swartkops estuary, eastern Cape. Southern African Journal of Aquatic Sciences 18: 64-73.
- Baird, D., Winter, P.E.D. & Wendt, G. 1987. The flux of particulate matter through a well mixed estuary. Continental Shelf Research 7: 199-1403.
- Bally, R. 1985. Historical records of the Bot River estuarine system. Transactions of the Royal Society of South Africa 45: 291-304.
- Bally, R. 1987. Conservation problems and management options in estuaries: the Bot River estuary, South Africa, as a case history for management of closed estuaries. Environmental Conservation 14: 45-51.
- Bally, R. & Branch, G. 1986. The Bot River estuary should we interfere? African Wildlife 40: 230-239.
- Bally, R. & McQuaid, C.D. 1985. Physical and chemical characteristics of the waters of the Bot River estuary, South Africa. Transactions of the Royal Society of South Africa 45: 317-332.
- Bally, R., McQuaid, C.D.& Pierce, S.M. 1985. Primary productivity of the Bot River estuary, South Africa. Transactions of the Royal Society of South Africa 45: 333-346.
- Barham, W.T. 1979. Spawning of *Arenicola loveni* Kinberg in the Heuningnes river estuary Bredasdorp. South African Journal of Science 75: 262-264.
- Barker, J. 1985. The effect of catchment land use on sediment input to Swartvlei. MSc thesis, University of Cape Town, Rondebosch.
- Barnabas, A.D., Butler, V. & Steinke, T.D. 1977. *Zostera capensis* Setchell. I: Observations on the fine structure of the leaf epidermis. Zeitschrift für Pflanzenphysiologie 85: 417-427.
- Barnabas, A.D., Butler, V.& Steinke, T.D. 1980. *Zostera capensis* Setchell. II. Fine structure of the cavities in the wall of the leaf blade epidermal cells. Zeitschrift fur Pflanzenphysiologie 99: 95-103.
- Barnabas, A.D., Butler, V. & Steinke, T.D. 1982. *Zostera capensis* Setchell. III. Some aspects of wall growth development in leaf blade epidermal cells. Protoplasma 110: 87-94.
- Barnabas, A.D., Butler, V. & Steinke, T.D. 1986. Phloem structure and transport pathways in the leaves of a seagrass. In: Cronshaw, J. (ed.), Phloem Transport. Liss Inc., New York.
- Barnabas, A.D. & Guillard, V. 1979. Observations on the fine structure of the phloem parenchyma cells in the leaves of *Zostera capensis* Setchell. Proceedings of the Electron Microscopy Society of South Africa 9: 63-64.
- Barnabas, A.D. & Naidoo, V. 1981. Structural features of the rhizome of *Zostera capensis* Setchell. Proceedings of the Electron Microscopy Society of South Africa 11: 141-142.
- Barnabas, A.D. & Naiker, S. 1980. Some observations on the fine structure of the roots of *Zostera capensis* Setchell. Proceedings of the Electron Microscopy Society of South Africa 10: 43-44.
- Barnes, R.S.K. 2002. The occurrence and ecology of a marine hydrobiid mudsnail in the southern hemisphere: The Knysna Estuary, South Africa. African Journal of Ecology 40: 289-294.
- Barnes, R.S.K. 2004. The distribution and habitat in the Knysna Estuary of the endemic South African mudsnail *Hydrobia knysnaensis* and the influence of intraspecific competition and ambient salinity on its abundance. African Journal of Aquatic Science 29(2): 205-211.

- Barnes, R.S.K. 2010. Spatial variation in abundance and diversity of the smaller surface and near-surface eelgrass-associated intertidal macrobenthos within a warm-temperate estuarine bay in the Garden Route National Park, RSA. Aquatic Conservation: Marine and Freshwater Ecosystems 20: 762-772.
- Barnes, R.S.K. 2013. Distribution patterns of macrobenthic biodiversity in the intertidal seagrass beds of an estuarine system, and their conservation significance. Biodiversity Conservation DOI 10.1007/s10531-012-0414-z.
- Barnes, R.S.K. & Barnes, M.K.S. 2012. Shore height and differentials between macrobenthic assemblages in vegetated and unvegetated areas of an intertidal sandflat. Estuarine, Coastal and Shelf Science 106:112–120.
- Barnes, R.S.K. & Ellwood, M.D.F. 2011a. The significance of shore height in intertidal macrobenthic seagrass ecology and conservation. Aquatic Conservation: Marine and Freshwater Ecosystems 21: 614-624.
- Barnes, R.S.K. & Ellwood, M.D.F. 2011b. Macrobenthic assemblage structure in a cool-temperate intertidal dwarf eelgrass bed in comparison with those from lower latitudes. Biological Journal of the Linnaen Society 104: 527–540.
- Barnes, R.S.K. & Ellwood, M.D.F. 2012. Spatial variation in the macrobenthic assemblages of intertidal seagrass along the long axis of an estuary. Estuarine, Coastal and Shelf Science 112:173–182.
- Bartlett, P.D. & Henning, H. 1982. Pollution monitoring surveys of Eerste River estuary. National Research Institute for Oceanology, Stellenbosch, CSIR Report T/SEA 8209.
- Barwell, L. 1987. Artificial breaching of the Klein River estuary mouth. CSIR Report OX/C/CSW 16/3: 12 pp.
- Barwell, L. 1988a. Dynamics of the Palmiet River mouth. CSIR Report EMA/T 8802:11pp.
- Barwell, L. 1988b. Dynamics of the Klein River with reference to the artificial breaching of the estuary mouth. CSIR Report EMA/C 8891.
- Barwell, L. 1989. Dynamics of the Diep River mouth. CSIR Report EMA/T 8902.
- Bass, A.J. 1976. Sharks in the St Lucia Lake system. In: Heydorn, A.E.F. (ed.), Proceedings of the St Lucia Scientific Advisory Council Workshop Meeting Charters Creek 15-17 February 1976. Paper 18: 5 pp. Natal Parks, Game and Fish Preservation Board, Pietermaritzburg.
- Bate, G.C. & Adams, J.B. 2000. The effects of a single artificial freshwater release into the Kromme Estuary. 1: Overview and interpretation for the future. Water SA 26: 329-332.
- Bate, G.C., Adams, J.B. & Wooldridge, T.H. 1994. Tsitsikamma River: a biological survey of the Tsitsikamma River Estuary. Department of Water Affairs & Forestry Report No. B 33/1/1200.
- Bate, G.C. & Smailes, P.A. 2008. The response of the diatom flora of St Lucia Lake and estuary, South Africa, to a severe drought. African Journal of Aquatic Science 33(1): 1-15.
- Bate, G.C., Smailes, P.A. & Adams, J.B. 2013. Epipelic diatoms in the estuaries of South Africa. Water SA 39(1): 105-118.
- Bate, G.C. & Taylor, R.H. 2008. Sediment salt-load in the St Lucia Estuary during the severe drought of 2002-2006. Environmental Geology 55(5): 1089-1998.
- Bate, G.C., Whitfield, A.K., Adams, J.B., Huizinga, P. & Wooldridge, T.H. 2002. The importance of the riverestuary interface zone in estuaries. Water SA 28(3): 271-279.
- Bate, G.C., Whitfield, A.K. & Forbes, A.T. 2011. A review of studies on the Mfolozi Estuary and associated floodplain, with emphasis on information required by management for future reconnection of the river to the St Lucia system. WRC Report No. KV 255/10: 264 pp.+ Appendix.

- Baxter, A.J. & Davies, B.R. 1994. Palaeoecological insights for the conservation of aquatic ecosystems in dryland environments: A case study of the Verlorenvlei system, South Africa. Aquatic Conservation: Marine and Freshwater Ecosystems 4(3): 255–271.
- Beaumont, R.D. & Heydenrych, P.J. 1980. The effects of development on the Diep River estuarine system near Cape Town. SA Waterbulletin April Issue: 10-16.
- Beck, J.S. 2005. Sediment transport dynamics in South African estuaries. PhD thesis, University of Stellenbosch. Stellenbosch
- Becker, A., Coppinger, C. & Whitfield, A.K. 2012. Influence of tides on assemblages and behaviour of fishes associated with shallow seagrass edges and bare sand. Marine Ecology Progress Series 456: 187-199.
- Becker, A., Cowley, P.D. & Whitfield, A.K. 2010. Use of remote underwater video to record littoral habitat use by fish within a temporarily closed estuary South African estuary. Journal of Experimental Marine Biology and Ecology 391: 161-168.
- Becker, A., Cowley, P.D., Whitfield, A.K., Järnegren, J. & Næsje, T.F. 2011a. Diel fish movements in the littoral zone of a temporarily closed South African estuary. Journal of Experimental Marine Biology and Ecology 406: 63-70.
- Becker, A., Whitfield, A.K., Cowley, P.D., Järnegren, J. & Næsje, T.F. 2011b. An assessment of the size structure, distribution and behaviour of fish populations within a temporarily closed South African estuary using dual frequency identification sonar (DIDSON). Journal of Fish Biology 79: 761-775.
- Beckley, L.E. 1983. The ichthyofauna associated with *Zostera capensis* Setchell in the Swartkops estuary, South Africa. South African Journal of Zoology 18: 15-24.
- Beckley, L.E. 1984a. Shallow-water trawling off Swartkops estuary, Algoa Bay. South African Journal of Zoology 19: 248-250.
- Beckley, L.E. 1984b. The ichthyofauna of the Sundays estuary, South Africa, with particular reference to the juvenile marine component. Estuaries 7: 248-258.
- Beckley, L.E. 1985a. Tidal exchange of ichthyoplankton in the Swartkops estuary mouth, South Africa. South African Journal of Zoology 20: 15-20.
- Beckley, L.E. 1985b. Coastal zone utilization by juvenile fish in the east Cape, South Africa. PhD thesis, University of Cape Town, Cape Town.
- Beckley, L.E. 1986. The ichthyoplankton assemblage of the Algoa Bay nearshore region in relation to coastal zone utilization by juvenile fish. South African Journal of Zoology 21: 244-252.
- Beckley, L.E. 1988. Estuarine invertebrates. In: Lubke, R.A., Gess, F.W. & Bruton, M.N. (eds), A Field Guide to the Eastern Cape Coast pp. 145-151. Wildlife Society of Southern Africa, Grahamstown.
- Beckley, L.E. 1989. Larval development of *Spondyliosoma emarginatum* (Cuvier & Valenciennes)(Pisces: Sparidae) from southern Africa. South African Journal of Zoology 24: 187-192.
- Beckley, L.E. 1990. A description of the early life history stages of the kob, *Argyrosomus hololepidotus* (Pisces: Sciaenidae), from southern Africa. South African Journal of Zoology 25: 224-228.
- Beckley, L.E. & Connell, A.D. 1996. Early life history of *Pomatomus saltatrix* off the east coast of South Africa. Marine and Freshwater Research 47: 319-322.
- Beckley, L.E. & Naidoo, A.K. 2003. Exploratory trials with light-traps to investigate settlement stage fishes in subtropical, coastal waters off South Africa. African Zoology 38(2): 333-342.

- Beckley, L.E., van der Elst, R.P., Chater, S.A. & Birnie, S.L. 1995. Fish trapping during the operation of the Durban Harbour graving dock, South Africa. Southern African Journal of Aquatic Sciences 21: 78-87.
- Beckley, L.E. & Wooldridge, T. 1988. Ecology of the Sundays Estuary. In: Bruton, M.N. & Gess, F.W. (eds), Towards an Environmental Plan for the Eastern Cape. Rhodes University, Grahamstown.
- Bedin, T. 2001. The progression of a mangrove forest over a newly formed delta in the Umhlatuze Estuary, South Africa. Unpublished M.Sc. dissertation, Agricultural University of Norway.
- Begg, G.W. 1976. Some notes on the Sandvlei fish fauna. Piscator 96: 4-14.
- Begg, G.W. 1978. The estuaries of Natal. Natal Town and Regional Planning Report 41: 657 pp.
- Begg, G.W. 1980a. The Kosi system: aspects of its biology, management and research. In: Bruton, M.N. & Cooper, K.H. (eds), Studies on the Ecology of Maputaland, pp. 358-373. Rhodes University, Grahamstown and Wildlife Society, Durban.
- Begg, G.W. 1980b. Siyaya catchment study. Environment RSA 7: 6-7.
- Begg, G.W. 1980c. Factors affecting the quality of the estuarine environment in Natal. In: Walker C. (ed.), Proceedings of an International Symposium on Habitats and their Influence on Wildlife, pp. 50-69. Endangered Wildlife TruSt
- Begg, G.W. 1981a. Marina da Gama: a case study of the interdependence of property development and ecology. Planning and Building Development 52: 75-87.
- Begg, G.W. 1981b. Siyaya catchment demonstration project. Natal Wildlife 22: 3-6.
- Begg, G.W. 1981c. Cape wagtail eating fiddler crabs. Ostrich 52: 250.
- Begg, G.W. 1982. Kosi Bay a wonderful aquarium and the most gorgeous aviary. African Wildlife 36: 178-180.
- Begg, G.W. 1984a. The estuaries of Natal. Part 2. Natal Town and Regional Planning Report 55: 631 pp.
- Begg, G.W. 1984b. The comparative ecology of Natal's smaller estuaries. Natal Town and Regional Planning Report 62: 182 pp.
- Begg, G.W. 1984c. On progress and problems in the rehabilitation of Natal's estuaries. In: Proceedings of a seminar on coastal zone management. Natal Town and Regional Planning Commission, Pietermaritzburg, Supplementary Report, Vol. 14.
- Begg, G.W. 1985. Policy proposals for the estuaries of Natal. Second edition. Natal Town and Regional Planning Report 43: 37 pp.
- Begg, G.W. 1986a. A preliminary interpretation of the ecology of the Mzamba estuary in the Transkei. Report prepared for the Department of Agriculture & Forestry: 15 pp.
- Begg, G.W. 1986b. The wetlands of Natal (Part 1). An overview of their extent, role and present status. Natal Town and Regional Planning Report 68: 115 pp.
- Bell, E.M., Lockyear, J.F. & McPherson, J.M. 2003. First field studies of an endangered South African seahorse, *Hippocampus capensis*. Environmental Biology of Fishes 67: 35-46.
- Bell, K.N.I., Cowley, P.D. & Whitfield, A.K. 2001. Seasonality in frequency of marine access to an intermittently open estuary: implications for recruitment strategies. Estuarine, Coastal and Shelf Science 52(3): 305-325.
- Benfield, M.C. 1984. Some factors influencing the growth of *Phragmites australis* (Cuv.) Trin ex Steudal. MSc thesis, University of Natal, Durban.

- Benfield, M.C., Bosschieter, J.R. & Forbes, A.T. 1990. Growth and emigration of *Penaeus indicus* H. Milne-Edwards (Crustacea: Decapoda: Penaeidae) in the St Lucia estuary, southern Africa. Fishery Bulletin, U.S. 88: 21-28.
- Benkenstein, H. 1981. Report on ecological conditions at Sandvlei during 1980. Unpublished report to Scientific Services Branch, City Engineers Department, Cape Town City Council.
- Benkenstein, H. 1982. Report on ecological conditions at Sandvlei during 1981. Unpublished report to Scientific Services Branch, City Engineers Department, Cape Town City Council.
- Bennett, B.A. 1985. A mass mortality of fish associated with low salinity conditions in the Bot River estuary. Transactions of the Royal Society of South Africa 45: 437-448.
- Bennett, B.A. 1989a. The diets of fish in three south-western Cape estuarine systems. South African Journal of Zoology 24: 163-177.
- Bennett, B.A. 1989b. A comparison of the fish communities in nearby permanently open, seasonally open and normally closed estuaries in the south-western Cape, South Africa. South African Journal of Marine Science 8: 43-55.
- Bennett, B.A. 1989c. The fish community of a moderately exposed beach on the south western Cape coast of South Africa and an assessment of this habitat as a nursery for juvenile fish. Estuarine, Coastal and Shelf Science 28: 293-305.
- Bennett, B.A. 1989d. The utilization of littoral and estuarine habitats by fish in the south western Cape. PhD thesis, University of Cape Town, Rondebosch.
- Bennett, B.A. 1993. Aspects of the biology and life history of white steenbras *Lithognathus lithognathus* in southern Africa. South African Journal of Marine Science 13: 83-96.
- Bennett, B.A. 1994. The fish community of the Berg River estuary and an assessment of the likely effects of reduced freshwater inflows. South African Journal of Zoology 29: 118-125.
- Bennett, B.A. & Branch, G.M. 1990. Relationships between production and consumption of prey species by resident fish in the Bot, a cool temperate South African estuary. Estuarine, Coastal and Shelf Science 31: 139-155.
- Bennett, B.A., Hamman, K.C.D., Branch, G.M. & Thorne, S. 1985. Changes in the fish fauna of the Bot River estuary in relation to opening and closure of the estuary mouth. Transactions of the Royal Society of South Africa 45: 449-464.
- Bennett, R.H., Cowley, P.D., Childs, A-R., & Whitfield, A.K. 2012. Area-use patterns and diel movements of white steenbras *Lithognathus lithognathus* in a temporarily open/closed South African estuary, inferred from acoustic telemetry and long-term seine-netting data. African Journal of Marine Science 34: 81-91.
- Benson, R.H. & Maddocks, R.F. 1961. Recent ostracods of the Knysna estuary, Cape Province, Union of South Africa. University of Kansas Palaeontological Contributions, Serial No. 34: 39 pp.
- Berjak, P. 1985. Mangrove research in Natal. The Naturalist 29(2): 4-8.
- Berjak, P., Campbell, G.K., Huckett, B. & Pammenter, N. 2011. In the mangroves of South Africa. KwaZulu-Natal Region of the Wildlife and Environment Society of Southern Africa, Durban: 128 pp.
- Bernard, A.T.F. & Froneman, P.W. 2005. Population dynamics of the cardean shrimp, *Palaemon peringueyi*, in a temperate temporarily open/closed South African estuary. Estuarine, Coastal and Shelf Science 63: 73-81.
- Bernard, R.T.F., Davies, B.R. & Hodgson, A.N. 1988. Reproduction in a brackish water mytilid: gametogenesis and embryonic development. The Veliger 30: 278-290.

- Bernatzeder, A. & Britz, P.J. 2007. Temperature preference of juvenile dusky kob *Argyrosomus japonicus* (Pisces: Sciaenidae). African Journal of Marine Science 29(3): 539-543.
- Berruti, A. 1980a. Birds of Lake St Lucia. Southern Birds 8: 1-60.
- Berruti, A. 1980b. Status and review of waterbirds breeding at Lake St Lucia. Lammergeyer 28: 1-19.
- Berruti, A. 1982. A suggested framework for the management of Lake St Lucia. Unpublished report submitted to the Natal Parks Board, Pietermaritzburg.
- Berruti, A. 1983. The biomass, energy consumption and breeding of waterbirds relative to hydrological conditions at Lake St Lucia. Ostrich 54: 65-82.
- Beven, G. 1944a. Nesting of African skimmer. Ostrich September Issue: 138-139.
- Beven, G. 1944b. Record of sooty tern at St Lucia. Ostrich September Issue: 140-141.
- Beynon, I. 1971. Early days at Zeekoeivlei. South African Yachting 14: 46-49.
- Bezuidenhout, C. 2004. Diatoms as indicators of water quality in estuaries. MSc thesis, University of Port Elizabeth. Port Elizabeth.
- Bickerton, I.B. 1981a. Report No. 1 Spoeg (CW5). In: Heydorn, A.E.F & Grindley, J.R. (eds), Estuaries of the Cape: Part II: Synopses of Available Information on Individual Systems. CSIR Report No. 400: 30 pp.
- Bickerton, I.B. 1981b. Report No. 3 Groen (CW7). In: Heydorn, A.E.F & Grindley, J.R. (eds), Estuaries of the Cape: Part II: Synopses of Available Information on Individual Systems. CSIR Report No. 402: 40 pp.
- Bickerton, I.B. 1981c. Report No. 5 Holgat (CW2). In: Heydorn, A.E.F & Grindley, J.R. (eds), Estuaries of the Cape: Part II: Synopses of Available Information on Individual Systems. CSIR Report No. 404: 27 pp.
- Bickerton, I.B. 1981d. Report No. 6 Bitter (CW6). In: Heydorn, A.E.F & Grindley, J.R. (eds), Estuaries of the Cape: Part II: Synopses of Available Information on Individual Systems. CSIR Report No. 405: 29 pp.
- Bickerton, I.B. 1982a. Report No. 11: Hartenbos (CMS 1). In: Heydorn, A.E.F. & Grindley, J.R. (eds), Estuaries of the Cape. Part II. Synopses of Available Information on Individual Systems. CSIR Report No. 410: 54 pp.
- Bickerton, I.B. 1982b. Report No. 15 Zeekoe (CSW 5). In: Heydorn, A.E.F. & Grindley, J.R. (eds), Estuaries of the Cape. Part II. Synopses of Available Information on Individual Systems. CSIR, Stellenbosch, Unpublished report No. 414: 61pp.
- Bickerton, I.B. 1984. Report No. 25: Heuningnes (CSW 19). In: Heydorn, A.E.F. & Grindley, J.R. (eds), Estuaries of the Cape. Part II. Synopses of Available Information on Individual Systems. CSIR Research Report No. 424: 64 pp.
- Bickerton, I.B. 1986. Ecologically sensitive areas associated with the Kromme estuary. NRIO, Stellenbosch, Unpublished report OX/CMS45/5: 12 pp.
- Bickerton, I.B. 1989. Aspects of the biology of the genus *Macrobrachium* (Decapoda: Caridea: Palaemonidae) in the St Lucia System. MSc thesis, University of Natal, Durban.
- Bickerton, I.B. & Badenhorst, P. 1987. Effects of a causeway on the Seekoei estuary and possible remedial measures. CSIR Report T/SEA 8710: 1-12.
- Bickerton, I.B. & Pierce, S.M. 1988. Report No. 33: Krom (CMS 45), Seekoei (CMS 46) and Kabeljous (CMS 47). In: Heydorn, A.E.F. & Morant, P.D. (eds), Estuaries of the Cape. Part II. Synopses of Available Information on Individual Systems. CSIR Research Report No. 432: 109 pp.

- Bickerton, I.B. & Zoutendyk, P. 1990. Ecological problems in the Seekoei estuary and future biological requirements. CSIR Report EMA-C 9070: 15 pp.
- Bills, I.R. 2000. The sea bream, Acanthopagrus berda. Ichthos No. 63, 1-3.
- Binning, K. & Baird, D. 2001. Survey of heavy metals in the sediments of the Swartkops River Estuary, Port Elizabeth, South Africa. Water SA 27(4): 461-466.
- Birch, G.F. 1976. Surficial sediments of Saldanha Bay and Langebaan Lagoon. Transactions of the Geological Society of South Africa 79(3): 293-300.
- Birch, G.F., du Plessis, A. & Willis, J.P. 1978. Offshore and on land geological and geophysical investigations in the Wilderness lakes region. Transactions of the Geological Society of South Africa 81: 339-352.
- Bitou Municipality. 2008. Keurbooms Estuary Rapid Reserve Determination study (Version 2) Draft Technical Report. CSIR Report No. CSIR/NRE/ECO/ER/2008/0086/C.
- Blaber, S.J.M. 1973a. The ecology of juvenile *Rhabdosargus holubi* (Steindachner)(Teleostei: Sparidae). PhD thesis, Rhodes University, Grahamstown.
- Blaber, S.J.M. 1973b. Temperature and salinity tolerance of juvenile *Rhabdosargus holubi* (Steindachner) (Teleostei: Sparidae). Journal of Fish Biology 5: 593-598.
- Blaber, S.J.M. 1973c. Population size and mortality of the marine teleost *Rhabdosargus holubi* (Pisces: Sparidae) in a closed estuary. Marine Biology 21: 219-225.
- Blaber, S.J.M. 1974a. The population structure and growth of juvenile *Rhabdosargus holubi* (Steindachner) (Teleostei: Sparidae) in a closed estuary. Journal of Fish Biology 6: 455-460.
- Blaber, S.J.M. 1974b. Field studies of the diet of *Rhabdosargus holubi* (Pisces: Teleostei: Sparidae). Journal of Zoology, London 173: 407-417.
- Blaber, S.J.M. 1974c. Osmoregulation in juvenile *Rhabdosargus holubi* (Steindachner) (Teleostei: Sparidae). Journal of Fish Biology 6: 797-800.
- Blaber, S.J.M. 1975a. Lipid content and condition in an estuarine teleost Zoologica Africana 10: 63-73.
- Blaber, S.J.M. 1975b. The shedding of gill-raker filaments in grey mullet (Mugilidae). South African Journal of Science 71: 377.
- Blaber, S.J.M. 1976a. The food and feeding ecology of Mugilidae in the St Lucia lake system. Biological Journal of the Linnean Society 8: 267-277.
- Blaber, S.J.M. 1976b. The food and feeding ecology of mullet in the St Lucia Lake system. In: Heydorn, A.E.F. (ed.), Proceedings of the St Lucia Scientific Advisory Council Workshop Meeting Charters Creek 15-17 February 1976. Paper 13: 12 pp. Natal Parks, Game and Fish Preservation Board, Pietermaritzburg.
- Blaber, S.J.M. 1977. The feeding ecology and relative abundance of mullet (Mugilidae) in Natal and Pondoland estuaries. Biological Journal of the Linnean Society 9: 259-275.
- Blaber, S.J.M. 1978. Fishes of the Kosi system. Lammergeyer 24: 28-41.
- Blaber, S.J.M. 1979. The biology of filter feeding teleosts in Lake St Lucia, Zululand. Journal of Fish Biology 15: 37-59.
- Blaber, S.J.M. 1980a. The estuarine fishes of Maputaland. In: Bruton, M.N. & Cooper, K.H. (eds), Studies on the Ecology of Maputaland, pp. 198-203. Rhodes University, Grahamstown and Wildlife Society, Durban.

- Blaber, S.J.M. 1980b. The functioning of estuaries in southern Africa. In: Walker, C. (ed.), Proceedings of an International Symposium on Habitats and their Influence on Wildlife, pp. 26-34. Endangered Wildlife TruSt
- Blaber, S.J.M. 1981a. An unusual mass mortality of *Clarias gariepinus* in the Mkuze River at Lake St Lucia. Lammergeyer 31: 43.
- Blaber, S.J.M. 1981b. The zoogeographical affinities of estuarine fishes in south-east Africa. South African Journal of Science 77: 305-307.
- Blaber, S.J.M. 1982a. The ecology of *Sphyraena barracuda* (Osteichthyes: Perciformes) in the Kosi system with notes on other Natal estuaries. South African Journal of Zoology 17: 171-176.
- Blaber, S.J.M. 1982b. Studies of the ecology of fishes in Indo-Pacific estuaries with particular reference to south east Africa. D.Sc. thesis, University of Natal, Pietermaritzburg.
- Blaber, S.J.M. 1982c. Fish research at St Lucia. In: Taylor, R.H. (ed.), St Lucia Research Review, pp. 125-143. Natal Parks Board, Pietermaritzburg.
- Blaber, S.J.M. 1983. Synthesis of symposium session: estuaries. In: Selected proceedings of the 5th National Oceanographic Symposium 24-28 January 1983, Rhodes University, Grahamstown. South African Journal of Science 79: 241-246.
- Blaber, S.J.M. 1984. The diet, food selectivity and niche of *Rhabdosargus sarba* (Teleostei: Sparidae) in Natal estuaries. South African Journal of Zoology 19: 241-246.
- Blaber, S.J.M. 1985. The ecology of fishes of estuaries and lagoons of the Indo-Pacific with particular reference to southeast Africa. In: Yanez-Aráñcibia, A. (ed.), Fish Community Ecology in Estuaries and Coastal Lagoons, pp. 247-266. Universidad Nacional Autónoma de México, México.
- Blaber, S.J.M. 1987. Factors affecting recruitment and survival of mugilids in estuaries and coastal waters of southern Africa. American Fisheries Society Symposium 1: 507-518.
- Blaber, S.J.M. 1991. Deep sea, estuarine and freshwater fishes: life history strategies and ecological boundaries. Southern African Journal of Aquatic Sciences 17: 2-11.
- Blaber, S.J.M. 1997. Fish and fisheries of tropical estuaries. In: Fish and Fisheries Series 22, Chapman & Hall, London. 367 pp.
- Blaber, S.J.M. 2000. Tropical estuarine fishes. Ecology, exploitation and conservation. In: Fish and Aquatic Resources Series 7, Blackwell Science, Oxford. 372 pp.
- Blaber, S.J.M. & Cyrus, D.P. 1981. A revised checklist and further notes on the fishes of the Kosi system. Lammergeyer No. 31: 5-14.
- Blaber, S.J.M. & Cyrus, D.P. 1983. The biology of Carangidae (Teleostei) in Natal estuaries. Journal of Fish Biology 22: 173-188.
- Blaber, S.J.M., Cyrus D.P. & Whitfield, A.K. 1981. The influence of zooplankton food resources on the morphology of the estuarine clupeid *Gilchristella aestuarius* (Gilchrist, 1914). Environmental Biology of Fishes 6: 351-355.
- Blaber, S.J.M., Hay, D.G., Cyrus, D.P. & Martin, T.J. 1984. The ecology of two degraded estuaries on the north coast of Natal, South Africa. South African Journal of Zoology 19: 224-240.
- Blaber, S.J.M., Hill, B.J.& Forbes, A.T. 1974. Infratidal zonation in a deep South African estuary. Marine Biology 28: 333-337.
- Blaber, S.J.M., Kure, N.F., Jackson, S. & Cyrus, D.P. 1983. The benthos of South lake, St Lucia following a period of stable salinities. South African Journal of Zoology 18: 311-319.

- Blaber, S.J.M. & Raynor, N. 1979. Occurrence of *Daphnia pulex* in Lake St Lucia. South African Journal of Science 75: 87.
- Blaber, S.J.M. & Whitfield, A.K. 1976. Large scale mortality of fish at St Lucia. South African Journal of Science 72: 218.
- Blaber, S.J.M. & Whitfield, A.K. 1977a. The feeding ecology of juvenile mullet (Mugilidae) in south-east African estuaries. Biological Journal of the Linnean Society 9: 277-284.
- Blaber, S.J.M. & Whitfield, A.K. 1977b. The biology of the burrowing goby *Croilia mossambica* Smith (Teleostei, Gobiidae). Environmental Biology of Fishes 1: 197-204.
- Blackler, J.M. 2002. The ichthyofaunal assemblage of the Little Lagoon (Durban Bay: KwaZulu-Natal), with emphasis on the feeding ecology of three demersal fish species. MSc thesis, University of Natal, Durban. 91 pp.
- Blok, T.J. 1976. Lake St Lucia reclamation schemes: engineering progress and proposals. In: Heydorn, A.E.F. (ed.), Proceedings of the St Lucia Scientific Advisory Council Workshop Meeting Charters Creek 15-17 February 1976. Paper 21: 16 pp. Natal Parks, Game and Fish Preservation Board, Pietermaritzburg.
- Bohlweki SSI Environmental. 2008a. Estuary Management Plan for the Breede River Estuary. Report prepared for CapeNature and the C.A.P.E. Estuaries Management Programme: 28 pp.
- Bohlweki SSI Environmental. 2008b. Situation Assessment Report for the Breede River Estuary. Report prepared for CapeNature and the C.A.P.E. Estuaries Management Programme: 49 pp.
- Bok, A.H. 1979. The distribution and ecology of two mullet species in some freshwater rivers in the eastern Cape, South Africa. Journal of the Limnological Society of Southern Africa 5: 97-102.
- Bok, A.H. 1980. Freshwater mullet in the eastern Cape. The Eastern Cape Naturalist No. 69: 12-14.
- Bok, A.H. 1983. The demography, breeding biology and management of two mullet species (Pisces: Mugilidae) in the eastern Cape, South Africa. PhD thesis, Rhodes University, Grahamstown.
- Bok, A.H. 1984a. Extensive culture of two mullet species in freshwater impoundments in the eastern Cape. South African Journal of Zoology 9: 31-36.
- Bok, A.H. 1984b. Freshwater mullet in the eastern Cape A strong case for fish ladders. The Naturalist 28(3): 31-35.
- Bok, A.H. 1988. Estuarine fishes. In: Lubke, R.A., Gess, F.W. & Bruton, M.N. (eds), A Field Guide to the Eastern Cape Coast, pp. 153-163. Wildlife Society of Southern Africa, Grahamstown.
- Bok, A.H. 1989. Rearing of artificially spawned southern mullet. South African Journal of Wildlife Research 19: 31-34.
- Bok, A.H. & Jongbloed, H. 1987. A preliminary study on induced spawning of southern mullet. South African Journal of Wildlife Research 17: 82-85.
- Boltt, G. & Heeg, J. 1975. The osmoregulatory ability of three grapsoid crab species in relation to their penetration of an estuarine system. Zoologica Africana 10: 167-182.
- Boltt, R.E. 1975. The benthos of some southern African lakes. Part 5: The recovery of the benthic fauna of St Lucia following a period of excessively high salinity. Transactions of the Royal Society of South Africa 41: 295-323.
- Boltt, R.E. & Allanson, B.R. 1975. The benthos of some southern African lakes. Part 3: The benthic fauna of Lake Nhlange, Kwazulu, South Africa. Transactions of the Royal Society of South Africa 41: 241-261.

- Bond, C. 1973. Exploring a watery wilderness. African Wildlife 27(3): 114-119.
- Bonde, V. 1940. Report on a marine biological survey of St Lucia Estuary, St Lucia Lake and the Umfolozi River, Zululand. Directorate of Sea Fisheries, Cape Town. Unpublished report: 17 pp.
- Borja, A., Bricker, S.B., Dauer, D.M., Demetriades, N.T., Ferrera, J.G., Forbes, A.T., Hutchings, P., Jia, X., Kenchington, R., Marques, J.C. & Zhu, C. 2008. Overview of integrative tools and methods in assessing ecological integrity in estuarine and coastal systems worldwide. Marine Pollution Bulletin 56(9): 1519-1537.
- Bornman, T.G. 2002. Freshwater requirements of supratidal and floodplain salt marsh on the West Coast, South Africa. PhD thesis, Nelson Mandela Metropolitan University, Port Elizabeth.
- Bornman, T.G. & Adams, J.B. 2010. Response of a hypersaline salt marsh to a large flood and rainfall event along the west coast of southern Africa. Estuarine, Coastal and Shelf Science 87: 378-386.
- Bornman, T.G., Adams, J.B. & Bate, G.C. 2002. Freshwater requirements of a semi-arid supratidal and floodplain salt marsh. Estuaries 25(6B):1394-1405.
- Bornman, T.G., Adams, J.B. & Bate, G.C. 2003. The influence of floodplain geohydrology on the distribution of *Sarcocornia pillansii* in the Olifants Estuary on the West Coast, South Africa. Journal of Arid Environments 56: 603-625.
- Bornman, T.G., Adams, J.B. & Bezuidenhout, C. 2004. Adaptations of salt marsh to semi-arid environments and management implications for the Orange River mouth: anthropogenic effects on arid systems. Transactions of the Royal Society of South Africa 59: 125-131.
- Bornman, T.G. & Klages, N.T.W. 2004. Upgrade of Kenton-on-Sea/Bushmans River mouth bulk water supply. IECM, Nelson Mandela Metropolitan University, Report C84.
- Boroto, R.A. 1995. The applicability of the Mike 11 one dimensional modelling system for unsteady flows and water quality to South African estuaries. Masters thesis, University of Stellenbosch, Stellenbosch.
- Boshoff, A.F. & Palmer, N.G. 1983. Aspects of the biology and ecology of the osprey in the Cape Province, South Africa. Ostrich 54: 189-204.
- Boshoff, A.F. & Palmer, N.G. 1988. Notes on the abundance, breeding and prey of fish eagles in the southern Cape Province. Bontebok No. 6: 20-25.
- Boshoff, A.F. & Palmer, N.G. 1991. Monthly count and breeding data for some waterbirds in the Wilderness-Sedgefield Lakes Complex, Southern Cape Province. Bontebok No. 7: 36-39.
- Boshoff, A.F., Palmer, N.G. & Piper, S.E. 1991a. Spatial and temporal abundance of waterbirds in the southern Cape Province. Part 1: diving and surface predators. Ostrich 62: 156-177.
- Boshoff, A.F., Palmer, N.G. & Piper, S.E. 1991b. Spatial and temporal abundance of waterbirds in the southern Cape Province. Part 2: waterfowl. Ostrich 62: 178-196.
- Boshoff, A.F., Palmer, N.G. & Piper, S.E. 1991c. Spatial and temporal abundance of waterbirds in the southern Cape Province. Part 3: wading birds. Ostrich 62: 197-214.
- Boshoff, A.F. & Piper, S.E. 1992. Temporal and spatial variation in community indices of waterbirds at a coastal wetland, southern Cape Province. South African Journal of Wildlife Research 22: 17-25.
- Boshoff, A.F. & Piper, S.E. 1993. An ordination study of the waterbird community of a coastal wetland, Southern Cape Province. South African Journal of Wildlife Research 23: 17-25.
- Boucher, C. & Jarman, M.L. 1977. The vegetation of the Langebaan area, South Africa. Transaction of the Royal Society of South Africa 42(3-4): 241 272.

- Bourgeois, M.M.A. 1948. A study of the two estuaries of the Cape Peninsula. MSc thesis, University of Cape Town, Rondebosch.
- Bowd, R., Breen, C., Hay, D., Kotze, D. & Mander, M. 2012. An approach to estuary-based economic empowerment with a particular focus on the Eastern Cape Wild Coast. WRC Report No. 1705/1/11: 143 pp.
- Bowd, R., Quinn, N, Kotze, D.C., Hay, D. G., & Mander, M. 2012. The identification of potential resilient estuary-based enterprises to encourage economic empowerment in South Africa: A toolkit approach. Ecology and Society 17(3): 15.
- Bowker, M.B. & Downs, C.T. 2008. The status of habitats of great white and pink-backed pelicans in northeastern KwaZulu-Natal, South Africa: a review. African Zoology 43(1): 90-98.
- Bownes, S.J. & Perissinotto, R. 2012. Community structure and composition of meiofauna over a sea-induced mouth-breaching event in St Lucia Estuary, South Africa. Marine Ecology Progress Series 463: 105-126.
- Boyd, A.J., Barwell, L. & Taljaard, S. 2000. Report on the National Estuaries Workshop, 3-5 May 2000, Port Elizabeth, South Africa. Department of Environmental Affairs, Branch Oceans and Coasts, Cape Town. Marine and Coastal Management Implementation Workshops, Report No. 2.
- Boyd, A., Bate, G., Pauw, J., Mitchell, S. & Weston, B. 2001. Research and management of South Africa's estuaries: The supporting institutions. SA Waterbulletin 27(6): 9-12.
- Branch, E.B. 1986. Arsenic in estuarine sediments, and its availability to benthic prawns. MSc thesis, University of Port Elizabeth, Port Elizabeth.
- Branch, G.M. 1976. Notes on the conservation of the Umngazana estuary. South African Journal of Science 72: 363-364.
- Branch, G.M., Bally, R., Bennett, B., De Decker, H.P., Fromme, G.A.W., Hëyl, C.W. & Willis, J.P. 1985. Synopsis of the impact of artificially opening the mouth of the Bot River estuary: Implications for management. Transactions of the Royal Society of South Africa 45: 465-483.
- Branch, G.M. & Branch, M.L. 1981. The living shores of southern Africa. C. Struik, Cape Town: 272 pp.
- Branch, G.M. & Day, J.A. 1984. Ecology of southern African estuaries: Part XIII. The Palmiet river estuary in the south-western Cape. South African Journal of Zoology 19: 63-77.
- Branch, G.M., Griffiths, C.L., Branch, M.L. & Beckley, L.E. 1994. Two oceans. A guide to the marine life of southern Africa. David Philip, Cape Town: 360 pp.
- Branch, G.M. & Grindley, J.R. 1979. Ecology of southern African estuaries Part XI. Mngazana: A mangrove estuary in the Transkei. South African Journal of Zoology 14: 149-170.
- Branch, G.M. & Pringle, A. 1987. The impact of the sand prawn *Callianassa kraussi* Stebbing on sediment turnover and on bacteria, meiofauna and benthic microflora. Journal of Experimental Marine Biology and Ecology 107: 219-235.
- Breen, C.M. 2001. Introduction. In: Breen, C.M. & McKenzie, M. (eds), Managing Estuaries in South Africa. An introduction. Institute of Natural Resources, Pietermaritzburg.
- Breen, C., Adams J., Batchelor, A., Cowley, P., Marnewick, G., McGwynne, L., McKenzie, M., Ngulube, P., Paterson, A., Sihlophe, N., Taljaard, S., Turpie, J., Uys, A., van Niekerk, L. & Wood, A. 2004a. Towards the conservation and sustainable use of Eastern Cape estuaries. Water Research Commission Report TT 237/04: 35 pp.
- Breen, C., Adams J., Batchelor, A., Cowley, P., Marnewick, G., McGwynne, L., McKenzie, M., Ngulube, P., Paterson, A., Sihlophe, N., Taljaard, S., Turpie, J., Uys, A., van Niekerk, L., Wood, A., Lamberth, S.,

- Boyd, A. & Morant, P. 2004b. Eastern Cape estuaries management research programme. Volumes I and II. Water Research Commission Report No. 1246/1/04.
- Breen, C.M., Everson, C. & Rogers, K. 1976a. Ecological studies on *Sporobolus virginicus* (L.) Kunth with particular reference to Lake St Lucia. In: Heydorn, A.E.F. (ed.), Proceedings of the St Lucia Scientific Advisory Council Workshop Meeting Charters Creek 15-17 February 1976. Paper 11: 13 pp. Natal Parks, Game and Fish Preservation Board, Pietermaritzburg.
- Breen, C.M., Everson, C. & Rogers, K. 1976b. Ecological studies on *Sporobolus virginicus* (L.) Kunth with particular reference to salinity and inundation. Hydrobiologia 54: 135-140.
- Breen, C.M., Harrison, T.D. & Quinn, N. 2001. Assessing the state of an estuary. In: Breen, C.M. & McKenzie, M. (eds), Managing Estuaries in South Africa. An Introduction, pp. 40-49. Institute of Natural Resources, Pietermaritzburg.
- Breen, C.M. & Hill, B.J. 1969. A mass mortality of mangroves in the Kosi estuary. Transactions of the Royal Society of South Africa 38: 285-303.
- Breen, C.M. & McKenzie, M. (eds) 2001. Managing Estuaries in South Africa. An introduction. Institute of Natural Resources, Pietermaritzburg: 66 pp.
- Brijlal, N. 2005. The environmental and health status of the Mngeni Estuary in KwaZulu-Natal, South Africa. MSc thesis, University of KwaZulu-Natal, Durban.
- Broekhuysen, G.J. 1955. The breeding and growth of *Hymenosoma orbiculare* Desm. (Crustacea, Brachyura). Annals of the South African Museum 41: 313-343.
- Broekhuysen, G.J. & Taylor, H. 1959. The ecology of South African estuaries. Part 8. Kosi Bay estuary system. Annals of the South African Museum 44: 279-296.
- Brown, A.C. 1953. A preliminary investigation of the ecology of the larger Kleinmond estuary, Bathurst District. MSc thesis, Rhodes University, Grahamstown.
- Brown, A.C. 1958. The ecology of South African estuaries. Part 9: Notes on the estuary of the Orange River. Transactions of the Royal Society of South Africa 35: 463-473.
- Brown, A.C. 1958. Report on the Tanaidacean Crustacea of Langebaan Lagoon and Saldanha Bay, on the West Coast of South Africa. Journal of Natural History Series 13 1(7): 453-458.
- Brown, C. 1969. St Lucia repairing the artery. Lantern December Issue: 48-51.
- Brown, D.S. 1971. Ecology of Gastropoda in a South African mangrove swamp. Proceedings of the Malacological Society of London 39: 263-279.
- Brown A.C., Davies, B.R., Day, J.A. & Gardner, A.J.C. 1991. Chemical pollution loading of False Bay. Transactions of the Royal Society of South Africa 47(4/5): 703-716.
- Brownlie, S.F. 1988. Restoration of degraded estuaries. Environmental Evaluation Unit, University of Cape Town, Report 8/88/32: 144 pp.
- Bruton, M.N. 1975. The Sodwana mangroves. Natal Wildlife 16(12): 14-15.
- Bruton, M.N. 1976. Sodwana Bay for the rare, the peculiar, the unexpected. African Wildlife 30(3): 36-39.
- Bruton, M.N. 1980. An outline of the ecology of the Mgobezeleni lake system at Sodwana, with emphasis on the mangrove community. In: Bruton, M.N. & Cooper, K.H. (eds), Studies on the Ecology of Maputaland, pp. 408-426. Rhodes University, Grahamstown and Wildlife Society, Durban.
- Bruton, M.N. 1985. The effects of suspensoids on fish. Hydrobiologia 125: 221-241.

- Bruton, M.N. 1993. First record of Ambassis productus from endorheic Lake Sibaya. Lammergeyer 42: 18-20.
- Bruton, M.N. 1996a. Threatened fishes of the world: *Hypseolotris dayi* Smith, 1950 (Eleotridae). Environmental Biology of Fishes 46: 184.
- Bruton, M.N. 1996b. Threatened fishes of the world: *Taenioides jacksoni* Smith, 1943 (Gobiidae). Environmental Biology of Fishes 47: 327.
- Bruton, M.N. & Appleton, C.C. 1975. Survey of Mgobezeleni lake-system in Zululand, with a note on the effect of a bridge on the mangrove swamp. Transactions of the Royal Society of South Africa 41: 283-294.
- Bruton, M.N., Bok, A.H. & Davies, M.T.T. 1987. Life history styles of diadromous fishes in inland waters of Southern Africa. American Fisheries Society Symposium 1: 104-121.
- Bruwer, C. 1989a. A statement on the water environment of the Hartenbos Estuary. Department of Water Affairs, Pretoria, Unpublished Report: 35 pp.
- Bruwer, C. 1989b. A statement on the water environment of the Hartenbos Estuary. DWAF, Pretoria, Unpublished Report 1: 104-121.
- Burlando, C. 2005. Negotiating conservation and development in a South African World Heritage Site. MSc thesis, Centre for Transdisciplinary Environmental Research, Stockholm University, Sweden.
- Burns, M.E.R., du Plessis, M.A. & Verwoerd, D.J. 1988. Report No. 39: Quko (CSE 56). In: Heydorn, A.E.F. & Morant, P.D. (eds), Estuaries of the Cape. Part II. Synopses of Available Information on Individual Systems. CSIR Research Report No. 438: 62 pp.
- Burns, M.L. & Heydorn, A.E.F. 1988. An evaluation of the effects of the construction of a viaduct across the tidal flats in the vicinity of the White Bridge, Knysna. CSIR Report EMA/C 8899.
- Bursey, M.L. & Wooldridge, T.H. 2002. Diversity of benthic macrofauna of the flood-tidal delta of the Nahoon Estuary and adjacent beach, South Africa. African Zoology 37(2): 231-246.
- Bursey, M.L. & Wooldridge, T.H. 2003. Physical factors regulating macrobenthic community structure on a South African estuarine flood-tidal delta. African Journal of Marine Science 25: 263-274.
- Burton, A.J. 1960. A quantitative assessment of the effect of factory effluent upon littoral and estuarine faunas at Umkomaas, Natal. South African Journal of Science 56: 163-166.
- Buthelezi, P.P. 2003. Invertebrate plankton assemblages in the surf zones on the St Lucia and Mhlatuze estuaries, KwaZulu-Natal, South Africa. MSc thesis, University of Zululand, KwaDlangezwa.
- Butler, A.C., Sibbald, R.R. & Gardner, B.D. 1983. Gas chromatographic analysis indicates decrease in chlorinated hydrocarbon levels in northern Zululand. 79: 162-163.
- Butler, V. & Steinke, T.D. 1976. Ultrastructural studies on *Avicennia marina* propagules. Proceedings of the Electron Microscope Society of Southern Africa 6: 67-68.
- Butzer, K.W. & Helgren, D.M. 1972. Late Cenozoic evolution of the Cape coast between Knysna and Cape St Francis, South Africa. Quarternary Research 2: 143-169.
- Buxton, C.D. & Kok, H.M. 1983. Notes on the diet of *Rhabdosargus holubi* (Steindachner) and *Rhabdosargus globiceps* (Cuvier) in the marine environment. South African Journal of Zoology. 18: 406-408.
- Byren, B.A. 1984. The effect of burrowing, by the sand prawn *Callianassa kraussi* Stebbing, on the sediment of the Palmiet River Estuary, southern Cape. Zoology Department, University of Cape Town. Unpublished Report.
- Byren, B.A. & Davies, B.R. 1986. The influence of invertebrates on the breakdown of *Potamogeton pectinatus* L. in a coastal marina (Zandvlei, South Africa). Hydrobiologia 137: 141-151.

- Byren, B.A. & Davies, B.R. 1989. The effect of stream regulation on the physico-chemical properties of the Palmiet River, South Africa. Regulated Rivers: Research & Management 3(1): 107-121.
- Callaghan, R.K. 2001. Spatial and temporal distribution of the Peracarid community on an estuarine flood-tidal delta. MSc thesis, Nelson Mandela Metropolitan University, Port Elizabeth.
- Callow, S. 1995. Aspects of heavy metal concentrations in Natal estuarine sediments. MSc thesis, University of Natal, Durban.
- Cambray, J.A. & Bok, A.H. 1989. Early development of artificially spawned southern mullet *Liza richardsonii* (Smith, 1846). South African Journal of Zoology 24: 193-198.
- Cameron-Dow, S. 1974. Land surveying joins the battle for St Lucia. Natal University News 16: 4-5.
- Campbell, E.E., Knoop, W.T.& Bate, G.C. 1991. A comparison of phytoplankton biomass and primary production in three east Cape estuaries, South Africa. South African Journal of Science 87: 259-264.
- Campbell, G.D. & Allanson, B.R. 1952. The fishes of the 1947, 1948 and 1949 scientific investigations of the Kosi area, organised by the Natal Society for the Preservation of Wild Life and Natural Resorts. Natal Society for the Preservation of Wild Life and Natural Resorts 1(4): 13-20.
- Carrasco, N.K. 2011. Zooplankton dynamics and ecophysiology in the St Lucia Estuary, with emphasis on the dominant mysid, Mesopodopsis Africana. PhD thesis, University of KwaZulu-Natal, Durban: 121 pp.
- Carrasco, N.K. & Perissinotto, R. 2010a. Spatial and temporal variations in the diet of the mysid *Mesopodopsis africana* in the St Lucia Estuary (South Africa). Marine Ecology Progress Series 417: 127-138.
- Carrasco, N.K. & Perissinotto, R. 2010b. In situ feeding rates and grazing impact of *Mesopodopsis africana* O. Tattersal in the St Lucia Estuary, South Africa. Journal of Experimental Marine Biology and Ecology 396: 61-68.
- Carrasco, N.K. & Perissinotto, R. 2011a. The comparative diet of the dominant zooplankton species in the St Lucia Estuary, South Africa. Journal of Plankton Research 33: 479-490.
- Carrasco, N.K. & Perissinotto, R. 2011b. Temperature and salinity tolerance of *Mesopodopsis africana* O. Tattersall in the freshwater-deprived St Lucia Estuary, South Africa. Journal of Experimental Marine Biology and Ecology 399: 93-100.
- Carrasco, N.K., Perissinotto, R. & Nel, H.A. 2012. Diet of selected fish species in the freshwater-deprived St Lucia Estuary, South Africa. Marine Biology Research 8: 701-714.
- Carrasco, N.K. & Perissinotto, R. 2012. Development of a halotolerant community in the St Lucia Estuary (South Africa) during a hypersaline phase. PloS ONE 7(1, e29927): 1-14.
- Carrasco, N.K., Perissinotto, R. & Miranda, N.A.F. 2007. Effects of silt loading on the feeding and mortality of the mysid *Mesopodopsis africana* in the St Lucia Estuary, South Africa. Journal of Experimental Marine Biology and Ecology 352: 152-164.
- Carrasco, N.K., Perissinotto, R. & Pillay, D. 2010. Zooplankton of the St Lucia Estuary during the current drought cycle: a comparison between open- and closed-mouth conditions. Marine Ecology Progress Series 399: 157-171.
- Carter, R.A. 1983. Report No. 21: Breë (CSW 22). In: Heydorn, A.E.F. & Grindley, J.R. (eds), Estuaries of the Cape. Part II. Synopses of Available Information on Individual Systems. CSIR Research Report No. 420: 58 pp.
- Carter, R.A. & Brownlie, S. 1990. Report No. 34: Kafferkuils (CSW 24) and Duiwenhoks (CSW 23). In: Heydorn, A.E.F. & Morant, P.D. (eds), Estuaries of the Cape. Part II. Synopses of Available Information on Individual Systems. CSIR Research Report No. 433: 86 pp.

- Cape Town City Council. 1990. Zeekoevlei user assessment survey. Town Planning Branch, Cape Town. 43 pp.
- Cerff, E.C. 1986. Salinity and temperature responses in *Callianassa kraussi* (Crustacea: Decapoda: Thalassinidea). MSc thesis, University of Natal, Durban.
- Champion, H.F.B. 1976. Recent prawn research at St Lucia with notes on the bait fishery. In: Heydorn, A.E.F. (ed.), Proceedings of the St Lucia Scientific Advisory Council Workshop Meeting Charters Creek 15-17 February 1976. Paper 14: 20 pp. Natal Parks, Game and Fish Preservation Board, Pietermaritzburg.
- Champion, H.F.B. 1988. The attainment of maturity in male *Penaeus indicus*. South African Journal of Zoology 23: 314-319.
- Chater, S.A. & van der Elst, R.P. 1995. A checklist of the fishes of Lake Nhlabane, Zululand. Lammergeyer 43: 24-28
- Chew, J.A. & Bowen, P.N. 1971. The water resources of the coastal areas of northern Natal and Zululand. Natal Town and Regional Planning Commission Report No. 17.
- Chiazzari, W.L. 1952. The ornithological importance of St Lucia: some recent records and observations. Natal Society for the Preservation of Wildlife 1(4): 2-6.
- Childs, A-R. 2006. Movement patterns of spotted grunter, *Pomadasys commersonnii* (Haemulidae), in a highly turbid South African estuary. MSc thesis, Rhodes University, Grahamstown.
- Childs, A-R., Cowley, P.D., Næsje, T.F., Booth, A.J., Potts, W.M., Thorstad, E.B. & Økland, F. 2008a. Estuarine use by spotted grunter *Pomadasys commersonnii* in a South African estuary, as determined by acoustic telemetry. African Journal of Marine Science 30(1): 123-132.
- Childs, A-R., Cowley, P.D., Næsje, T.F., Booth, A.J., Potts, W.M., Thorstad, E.B. & Økland, F. 2008b. Do environmental factors influence the movement of an estuarine fish? A case study using acoustic telemetry. Estuarine, Coastal and Shelf Science 78: 227-236.
- Childs, A-R., Cowley, P.D., Næsje, T.F., Booth, A.J., Potts, W.M., Thorstad, E.B. & Økland, F. 2008c. Home range of an estuarine-dependent fishery species *Pomadasys commersonnii* in a South African estuary. Fisheries Management and Ecology 15: 441-448.
- Chmelik, F.B., van Loggerenberg, B.J. & Grindley, J.R. 1975. Economic model for estuarine valuation. Department of Planning and the Environment, Pretoria. Bulletin No. 2.
- Cholnoky, B.J. 1968. Die diatomeen assoziationen der Santa-Lucia-Lagune in Natal (Sud-Afrika). Botanica Marina 11 (Supplement): 1-121.
- Chunnet, E.P. 1965. Siltation problems in the Knysna lagoon. CSIR Report MEG 353: 25 pp.
- Chunnet, E.P. 1972. A report on further siltation studies of the Wilderness lakes system. Report to the Outeniqua Trust by Hydroconsultants, Pretoria: 38 pp.
- Churchill, J.G. 2004. An investigation into the captive spawning, egg characteristics and egg quality of the mud crab (*Scylla serrata*) in South Africa. MSc thesis, Rhodes University, Grahamstown.
- Christain, R.R., Baird, D., Luzckovich, J., Johnson, J.C., Scharler, U.M. & Ulanowicz, R.E. 2005. Chapter 3. Role of network analysis in comparative ecosystem ecology of estuaries. In: Belgrano, A., Scharler, U.M., Dunne, J. & Ulanowicz, R.E. (eds), Aquatic Foodwebs: An Ecosystem Approach, pp. 25-40. Oxford University Press, Oxford.
- Christie, N.D. 1981. Primary production in Langebaan lagoon. In: Day, J.H. (ed.), Estuarine Ecology with Particular Reference to Southern Africa, pp. 101-116. A.A. Balkema, Cape Town.

- Christie, N.D. & Moldan, A. 1977. Distribution of benthic macrofauna in Langebaan lagoon. Transactions of the Royal Society of South Africa 42: 273-284.
- Chubb, E.C. 1943. Record of nesting of skimmer at St Lucia. Ostrich August Issue: 111-112.
- Civil Engineering Contractor. 1982. New dredging technique for Zeekoevlei. Civil Engeering Contractor, October Edition: 61-65.
- Claassen, P.E. 1985. The conflict between coastal conservation and coastal development in the Rooi-Els-Bot River estuary region. Suid-Afrikaanse Tydskrif vir Natuurwetenskap en Tegnologie 4: 104-110.
- Clarke, B.C. 1989. Report No. 37: Palmiet (CSW 12). In: Heydorn, A.E.F. & Morant, P.D. (eds), Estuaries of the Cape. Part II. Synopses of Available Information on Individual Systems. CSIR Research Report No. 436: 82 pp.
- Clark, B.M. 1997. Variation in surf-zone fish community structure across a wave-exposure gradient. Estuarine, Coastal and Shelf Science 44: 659-674.
- Clark, B.M. (ed.). 2007. Berg River baseline monitoring programme: Final report. Volume 3: Berg River Estuary. Anchor Environmental Consultants cc & the Freshwater Consulting Group for the Department of Water Affairs & Forestry (DWAF), PWMA 19-G10-00-1907.
- Clark, B.M., Bennett, B.A. & Lamberth, S.J. 1994. A comparison of the ichthyofaunas of two estuaries and their adjacent surf zones, with an assessment of the effects of beach-seining on the nursery function of estuaries for fish. South African Journal of Marine Science 14: 121-131.
- Clark, B.M., Hutchings, K. & Lamberth, S.J. 2009. Long-term variations in composition and abundance of fish in the Berg Estuary, South Africa. Transactions of the Royal Society of South Africa 64(2): 238-258.
- Cliff, S. 1983. An environmental study of the Lourens River estuary. MSc thesis, University of Cape Town, Rondebosch.
- Cliff, S. & Grindley, J.R. 1982. Report No. 17: Lourens (CSW 7). In: Heydorn, A.E.F. & Grindley, J.R. (eds), Estuaries of the Cape. Part II. Synopses of Available Information on Individual Systems. CSIR Research Report No. 416: 39 pp.
- Cloete, A. 1992. Coastal marinas in perspective. The Naturalist 36(3): 27-31.
- Cloete, A. 1993. Comparative assessment of ichthyofauna in three marinas. MSc thesis, University of Port Elizabeth, Port Elizabeth.
- Cloete, A. 1994. The fishes of Marina Glades. Ichthos 43: 3-4.
- Coastal & Environmental Services. 2007. Knysna Estuary Management Plan Volume 1: Situation Assessment. Report prepared for CapeNature and the C.A.P.E. Estuaries Management Programme. CES, Grahamstown: 58 pp.
- Coastal & Environmental Services. 2009. Mtentu Estuary Management Plan. Volume 1: Situation Assessment. Prepared for Eastern Cape Parks, Bhisho. CES, Grahamstown: 61 pp.
- Coastal & Environmental Services. 2010. Draft scoping report: Qolora fish farming zone, Wild Coast Prepared for the Department of Agriculture, Forestry and Fisheries: Marine and Coastal Management. CES, Grahamstown: 71 pp.
- Cockcroft, A.C. & du Preez, H.H. 1989. Nitrogen and energy loss via nonfaecal and faecal excretion in the marine teleost *Lithognathus lithognathus*. Marine Biology 101: 419-425.
- Cockcroft, A.C. & Tomalin, B.J. 1987. Subtidal distribution of *Callianassa kraussi* and *C. gilchristi* in Algoa Bay. South African Journal of Zoology 22: 308-310.

- Cockcroft, V.G. 1978. Ecology of *Cerithidea decollata* (Linn.)(Gastropoda: Prosobranchiata) in Bayhead mangroves. MSc thesis, University of Natal, Durban.
- Cockcroft, V.G. & Forbes, A.T. 1981a. Temperature and humidity in a South African mangrove swamp. South African Journal of Science 77: 41-42.
- Cockcroft, V.G. & Forbes, A.T. 1981b. Tidal activity rhythms in the mangrove snail *Cerithidea decollata* (Linn.)(Gastropoda: Prosobranchia: Cerithiidae). South African Journal of Zoology 16: 5-9.
- Cockroft, V.G. & Forbes, A.T. 1981c. Growth, mortality and longevity of *Cerithidea decollata* (Linn.) (Gastropoda: Prosobranchia) from Bayhead mangrove, Durban Bay. Veliger 23: 300-308.
- Coetzee, D.J. 1981a. Analysis of the gut contents of the needlefish, *Hyporhamphus knysnaensis* (Smith), from Rondevlei, southern Cape. South African Journal of Zoology 16: 14-20.
- Coetzee, D.J. 1981b. Zooplankton distribution in relation to environmental conditions in the Swartvlei system, southern Cape. Journal of the Limnological Society of Southern Africa 7: 5-12.
- Coetzee, D.J. 1982a. Stomach content analyses of *Gilchristella aestuarius* and *Hepsetia breviceps* from the Swartvlei system and Groenvlei, southern Cape. South African Journal of Zoology 17: 59-66.
- Coetzee, D.J. 1982b. Stomach content analysis of the leervis, *Lichia amia* (L.), from the Swartvlei system, southern Cape. South African Journal of Zoology 17: 177-181.
- Coetzee, D.J. 1983. Zooplankton and environmental conditions in a southern Cape coastal lake system. Journal of the Limnological Society of Southern Africa 9: 1-11.
- Coetzee, D.J. 1985. Zooplankton and some environmental conditions in the Bot River estuary. Transactions of the Royal Society of South Africa 45: 363-378.
- Coetzee, D.J. 1988. Collections of freshwater shrimps along the southern coast of South Africa. South African Journal of Zoology 23: 59-62.
- Coetzee, D.J. 1989. The effect of salinity on egg hatching and early development in the Cape river shrimp. South African Journal of Wildlife Research 19: 107-111.
- Coetzee, D.J. 1991. Effect of a weir on the distribution of *Palaemon capensis* (de Man) in the Palmiet River, southwestern Cape. Bontebok No. 7: 16-21.
- Coetzee, D.J. & Palmer, N.G. 1982. Algemene fisiese en chemiese toestande in Eilandvlei, Langvlei en Rondevlei gedurende 1978. Bontebok No. 2: 9-12.
- Coetzee, D.J. & Pool, R.C. 1985. Stomach content analysis of the sea barbel *Galeichthyes feliceps* (Valenciennes in C & V), from the Swartvlei system, southern Cape. South African Journal of Zoology 20: 33-37.
- Coetzee, D.J. & Pool, R.C. 1986. Fluctuations in some physico-chemical conditions in Kleinriviersvlei, a southwestern Cape coastal lagoon. Bontebok 5: 24-30.
- Coetzee, D.J. & Pool, R.C. 1991. Diet of the larger fish species in the Breede River estuary, with emphasis on the prey species *Palaemon capensis*. Bontebok No. 7: 27-35.
- Coetzee, J.C. 1995. Classification of South African estuaries based on plant communities. MSc thesis, University of Port Elizabeth, Port Elizabeth.
- Coetzee, J.C., Adams, J.B. & Bate, G.C. 1996. A botanical importance rating system for estuaries. Journal of Coastal Conservation 2: 131-138.
- Coetzee, J.C., Adams, J.B. & Bate, G.C. 1997. A botanical importance rating of selected Cape estuaries. Water SA 23: 81-93.

- Coetzee, P.S. 1986. Diet composition and breeding cycle of blacktail, *Diplodus sargus capensis* (Pisces: Sparidae), caught off St Croix Island, Algoa Bay, South Africa. South African Journal of Zoology 21: 237-243.
- Collings, S. 2007. Ecological and economic consequences of rehabilitating the Umfolozi flood plain for the restoration of freshwater supplies to Lake St Lucia. BSc Honours Project, Department of Environmental Science, Rhodes University, Grahamstown.
- Colloty, B.M. 1997. Study of riparian vegetation along the Keiskamma River and estuary. MSc thesis, University of Port Elizabeth, Port Elizabeth.
- Colloty, B.M. 2000. Botanical importance of estuaries of the former Ciskei/Transkei region. PhD thesis, Department of Botany, University of Port Elizabeth: 202 pp.
- Colloty, B.M., Adams, J.B. & Bate, G.C. 2000. The use of a botanical importance rating to assess changes in the flora of the Swartkops estuary over time. Water SA 26: 171-180.
- Colloty, B.M., Adams, J.B. & Bate, G.C. 2001. The botanical importance rating of the estuaries in former Ciskei/Transkei. WRC Report TT 160/01: 118 pp. + Appendices.
- Colloty, B.M., Adams, J.B. & Bate, G.C. 2002. Classification of estuaries in the Ciskei and Transkei regions based on physical and botanical characteristics. South African Journal of Botany 68: 312-321.
- Combrink, S. 1994. The zooplankton of Zeekoevlei and Princess Vlei (Western Cape) A preliminary assessment. Water SA 20(4): 299-306.
- Compton, J.S. 2001. Holocene sea-level fluctuations inferred from the evolution of depositional environments of the southern Langebaan Lagoon salt marsh, South Africa. The Holocene 11(4): 395-405.
- Comrie-Grieg, J. 1984. The impact of tropical cyclone Demoina. African Wildlife 38: 91-95.
- Connell, A.D. 1974. Mysidacea of the Mtentu River estuary. Zoologica Africana 9: 147-159.
- Connell, A.D. 1981. The taxonomy and distribution of some calanoid copepods in South African east coast estuaries. Annals of the Natal Museum 42: 489-500.
- Connell, A.D. 1996. Sea fishes spawning pelagic eggs in the St Lucia estuary. South African Journal of Zoology 31: 37-41.
- Connell, A.D. & Airey, D.D. 1979. Life-cycle bioassays using two estuarine amphipods, *Grandidierella lutosa* and *G. lignorum*, to determine detrimental sublethal levels of marine pollutants. South African Journal of Science 75: 313-314.
- Connell, A.D. & Grindley, J.R. 1974. Two new species of *Acartia* from South African estuaries. Annals of the South African Museum 65: 89-97.
- Connell, A.D., McClurg, T.P., Gardner, B.D., Stanton, R.C., Ujfalusi, M.J. & Engelbrecht, E. 1978a. 1. The Buffalo estuary East London. National Marine Pollution Surveys. East Coast Section. NIWR/CSIR Durban Annual Report, pp. 13-26.
- Connell, A.D., McClurg, T.P., Gardner, B.D., Stanton, R.C., Ujfalusi, M.J. & Engelbrecht, E. 1978b. 2. Bashee estuary. National Marine Pollution Surveys. East Coast Section. NIWR/CSIR Durban Annual Report, pp. 27-28.
- Connell, A.D., McClurg, T.P., Gardner, B.D., Stanton, R.C., Ujfalusi, M.J. & Engelbrecht, E. 1978c. 3. Umgababa estuary. National Marine Pollution Surveys. East Coast Section. NIWR/CSIR Durban Annual Report, pp. 29-34.

- Connell, A.D., McClurg, T.P., Gardner, B.D., Stanton, R.C., Ujfalusi, M.J. & Engelbrecht, E. 1978d. 4. Umzimvubu estuary, Port St Johns. National Marine Pollution Surveys. East Coast Section. NIWR/CSIR Durban Annual Report, pp. 35-51.
- Connell, A.D., McClurg, T.P., Gardner, B.D., Stanton, R.C., Ujfalusi, M.J. & Engelbrecht, E. 1978e. 5. The Mngazana estuary. National Marine Pollution Surveys. East Coast Section. NIWR/CSIR Durban Annual Report, pp. 53-64.
- Connell, A.D., McClurg, T.P., Gardner, B.D., Stanton, R.C., Engelbrecht, E. & Ujfalusi, M.J. 1979a. 1. The Durban Bay Complex. National Marine Pollution Surveys. East Coast Section. NIWR/CSIR Durban Annual Report, pp. 5-18.
- Connell, A.D., McClurg, T.P., Gardner, B.D., Stanton, R.C., Engelbrecht, E. & Ujfalusi, M.J. 1979b. 2. The St Lucia estuary. National Marine Pollution Surveys. East Coast Section. NIWR/CSIR Durban Annual Report, pp. 19-33.
- Connell, A.D., McClurg, T.P., Stanton, R.C., Ujfalusi, M.J., Engelbrecht, E. & Pearce, Z.N. 1980a. 1. The Mtentu, Umzimvubu, Mngazana and Bashee estuaries. National Marine Pollution Surveys. East Coast Section. NIWR/CSIR Durban Annual Report, pp. 1-10 & 13 tables, 4 figures and 5 plates.
- Connell, A.D., McClurg, T.P., Stanton, R.C., Ujfalusi, M.J., Engelbrecht, E. & Pearce, Z.N. 1980b. 2. The Siyayi estuary, Mtunzini. National Marine Pollution Surveys. East Coast Section. NIWR/CSIR Durban Annual Report, pp. 1-3 & 1 figure and 4 tables.
- Connell, A.D., McClurg, T.P., Stanton, R.C., Gardner, B.D., Engelbrecht, E. & Pearce, Z.N. 1981a. I. The Buffalo estuary, East London. National Marine Pollution Surveys. East Coast Section. NIWR/CSIR Durban Annual Report, pp. 1-4 & 1 figure and 10 tables.
- Connell, A.D., McClurg, T.P., Stanton, R.C., Gardner, B.D., Engelbrecht, E. & Pearce, Z.N. 1981b. II. The Bashee estuary. National Marine Pollution Surveys. East Coast Section. NIWR/CSIR Durban Annual Report, pp. 1-4 & 1 figure and 1 table.
- Connell, A.D., McClurg, T.P., Stanton, R.C., Gardner, B.D., Engelbrecht, E. & Pearce, Z.N. 1981c. III. The Umgababa estuary. National Marine Pollution Surveys. East Coast Section. NIWR/CSIR Durban Annual Report, pp. 1-2 & 2 figures and 4 tables.
- Connell, A.D., McClurg, T.P., Turner, W.D., Gardner, B.D., Carter, J.E. & Gertenbach, W.J.N. 1975a. 2. Richards Bay. (c) The Southern Bay Conservation area before dredging of the new mouth to the southern bay in November 1974. CSIR Natal Annual Report, pp. 228-250.
- Connell, A.D., McClurg, T.P., Turner, W.D., Gardner, B.D., Carter, J.E. & Gertenbach, W.J.N. 1975b. 7. The Umzimkulu estuary. CSIR Natal Annual Report, pp. 457-479.
- Connell, A.D., McClurg, T.P., Turner, W.D., Gardner, B.D., Carter, J.E., Ujfalusi, M.J. & Engelbrecht, E. 1976a. I. The Swartkops estuary. NIWR/CSIR Durban Annual Report, pp. 15-33.
- Connell, A.D., McClurg, T.P., Turner, W.D., Gardner, B.D., Carter, J.E., Ujfalusi, M.J. & Engelbrecht, E. 1976b. II. The Bashee estuary. NIWR/CSIR Durban Annual Report, pp. 34-56.
- Connell, A.D., McClurg, T.P., Turner, W.D., Gardner, B.D., Carter, J.E., Ujfalusi, M.J. & Engelbrecht, E. 1976c. III. Richards Bay Southern Sanctuary. NIWR/CSIR Durban Annual Report, pp. 57-66.
- Connell, A.D., McClurg, T.P., Turner, W.D., Gardner, B.D., Carter, J.E., Ujfalusi, M.J. & Engelbrecht, E. 1976d. IV. Bashee Swartkops repeat surveys. NIWR/CSIR Durban Annual Report, pp. 67-83.
- Connell, A.D., McClurg, T.P., Turner, W.D., Gardner, B.D., Carter, J.E., Ujfalusi, M.J. & Engelbrecht, E. 1976e. V. Umgababa estuary. NIWR/CSIR Durban Annual Report, pp. 85-101.
- Connell, A.D., McClurg, T.P., Turner, W.D., Gardner, B.D., Carter, J.E., Ujfalusi, M.J. & Engelbrecht, E. 1976f. VI. The Kosi Bay estuarine lakes. NIWR/CSIR Durban Annual Report, pp. 102-125.

- Connell, A.D., McClurg, T.P., Turner, W.D., Gardner, B.D., Carter, J.E., Ujfalusi, M.J. & Engelbrecht, E. 1976g. VII. Richards Bay Harbour November 1976. NIWR/CSIR Durban Annual Report, pp. 126-146.
- Connell, A.D. & Robertson, W. 1986. Recent records of megalopae of the crab *Varuna litterata* (Fabr.) entering Natal estuaries. South African Journal of Zoology 21: 184-185.
- Cooper, J. 1976. The ornithological importance of Verlorenvlei and its value as a nature reserve. Percy FitzPatrick Institute of African Ornithology, University of Cape Town, Rondebosch. Unpublished Memorandum.
- Cooper, J.A.G. 1986. Sedimentation in the Mgeni Estuary, Natal, South Africa. MSc thesis, University of Natal, Durban: 210 pp.
- Cooper, J.A.G. 1987a. Texture and composition of sediments in the Mgeni estuary. Petros 13: 15-29.
- Cooper, J.A.G. 1987b. Sedimentation in Mhlanga lagoon, Natal north coast, University of Natal, Durban, S.E.A.L. Report 4: 1-39.
- Cooper, J.A.G. 1988. Sedimentary environments and facies of the subtropical Mgeni estuary, south-east Africa. Geological Journal 23: 59-73.
- Cooper, J.A.G. 1989. Fairweather versus flood sedimentation in Mhlanga lagoon, Natal: implications for environmental management. South African Journal of Geology 92: 279-294.
- Cooper, J.A.G. 1990. Ephemeral stream-mouth bars at flood-breach river-mouths: comparison with ebb-tidal deltas at barrier inlets. Marine Geology 95: 57-70.
- Cooper, J.A.G. 1991. Sedimentary models and geomorphological classification of river mouths on a subtropical, wave-dominated coast, Natal, South Africa. PhD thesis, University of Natal, Durban.
- Cooper, J.A.G. 1993a. Sedimentation in the cliff-bound, microtidal Mtamvuna estuary, South Africa. Marine Geology 112: 237-256.
- Cooper, J.A.G. 1993b. Sedimentary processes in the river-dominated Mvoti estuary, South Africa. Geomorphology 9: 271-300.
- Cooper, J.A.G. 1994a. Sedimentation in a river-dominated estuary. Sedimentology 40: 979-1017.
- Cooper, J.A.G. 1994b. Lagoons and microtidal coasts. In: Carter, R.W.G. & Woodroffe, C. (eds), Coastal Evolution, pp. 219-265. Cambridge University Press, Cambridge.
- Cooper, J.A.G. 2001. Geomorphological variability among microtidal estuaries from the wave-dominated South African coast. Geomorphology 40: 99-122.
- Cooper, J., Brooke, R.K., Cyrus, D.P., Martin, A.P., Taylor, R.H. & Williams, A.J. 1992. Distribution, population size and conservation of the Caspian tern *Sterna caspia* in southern Africa. Ostrich 63: 58-67.
- Cooper, J.A.G. & Harrison, T.D. 1992. Effects of nesting activities of *Oreochromis mossambicus* (Pisces: Cichlidae) on bank stability in small lagoons. South African Journal of Science 88: 398-401.
- Cooper, J.A.G., Harrison, T.D. & Ramm, A.E.L. 1995. The role of estuaries in large marine ecosystems: examples from the Natal coast, South Africa. In: Okemwa, E., Ntiba, M.J. & Sherman, K. (eds), Status and Future of Large Marine Ecosystems of the Indian Ocean, pp. 92-100. IUCN, Gland, Switzerland.
- Cooper, J.A.G., Harrison, T.D., Ramm, A.E.L. & Singh, R.A. 1992. Biological health of South African estuaries. Part 1. Tugela to Mtamvuna 1991. Report by Watertek, CSIR, to the Department of Environment Affairs, Pretoria.

- Cooper, J.A.G., Harrison, T.D., Ramm, A.E.L. & Singh, R.A. 1993a. Refinement, enhancement and application of the Estuarine Health Index to Natal's estuaries, Tugela-Mtamvuna. Executive Report, Department of Environment Affairs, Pretoria.
- Cooper, J.A.G., Harrison, T.D., Ramm, A.E.L. & Singh, R.A. 1993b. Refinement, enhancement and application of the Estuarine Health Index to Natal's estuaries, Tugela-Mtamvuna. Technical Report, Department of Environment Affairs, Pretoria.
- Cooper, J.A.G. & Mason, T.R. 1985. Barrier washover fans in the Beachwood mangrove area, Durban, South Africa: cause, morphology and environmental effect. Journal of Shoreline Management 2: 23-67.
- Cooper, J.A.G. & Mason, T. 1986. Subaerial washover fans in the Beachwood mangrove area, Durban. Department of Geology & Applied Geology, University of Natal, Durban, S.E.A.L. Report 1: 23 pp.
- Cooper, J.A.G. & Mason, T.R. 1987. Sedimentation in the Mgeni estuary. Department of Geology & Applied Geology, University of Natal, Durban, S.E.A.L. Report 2: 1-97.
- Cooper, J.A.G., Mason, T.R., Reddering, J.S.V. & Illenberger, W.K. 1990. Geomorphological effects of catastrophic fluvial flooding on a small subtropical estuary. Earth Surface Processes and Landforms 15: 25-41.
- Cooper, J.A.G. & McMillan, I.K. 1987. Foraminifera of the Mgeni estuary, Durban and their sedimentological significance. South African Journal of Geology 90: 489-498.
- Cooper, J.A.G., Ramm, A.E.L. & Harrison, T.D. 1992. How healthy are SA's estuaries? Conserva (November/December): 10-12.
- Cooper, J.A.G., Ramm, A.E.L. & Harrison, T.D. 1994a. The Estuarine Health Index: a new approach to scientific information transfer. Ocean & Coastal Management 25: 103-141.
- Cooper, J.A.G., Ramm, A.E.L. & Harrison, T.D. 1994b. Scientific information transfer in coastal zone management. In: Whitmarsh, D. (ed.), Management Techniques in the Coastal Zone, pp. 333-344. Centre for Coastal Zone Management, University of Portsmouth, Portsmouth.
- Cooper, J. & Summers, R.W. 1976. Conservation of coastal habitats of waders in the south western Cape, South Africa. Biological Conservation 10: 239-247.
- Cooper, J., Summers, R.W. & Pringle, J.S. 1976. Conservation of coastal habitats of waders in the south-western Cape, South Africa. Biological Conservation 10(4): 239–247.
- Cooper, J.A.G., Wright, C.I. & Mason, T.R. 1999. Geomorphology and sedimentology. In: Allanson, B.R. & Baird, D. (eds), Estuaries of South Africa, pp. 5-25. Cambridge University Press, Cambridge.
- Cooper, K.H. 1968. A report on mangroves in South Africa. Wildlife Society, Natal Field Work Section Project Report 9: 1-9.
- Cooper, K.H. 1970. How St Lucia estuary could be saved. African Wildlife 24: 293-298.
- Copley, G.J. 2009. Shifts in environmental policy making discourses: The management of the St Lucia Estuary mouth. MSc thesis, School of Environmental Sciences, University of KwaZulu-Natal, Durban.
- Council for Scientific and Industrial Research. 1972. New estuary for the Richards Bay lagoon: a preliminary investigation. National Mechanical Engineering Research Institute Contract Report ME 1143/1: 1-24.
- Council for Scientific and Industrial Research. 1974. Proposed Braamekraal Marina, Knysna model studies. CSIR Report C/SEA 746.
- Council for Scientific and Industrial Research. 1975. Hydrographic survey of Sedgefield lagoon. CSIR Report C/SEA 7513: 9 pp.

- Council for Scientific and Industrial Research. 1976. Knysna lagoon model investigation. CSIR Report C/SEA 7609: 43 pp.
- Council for Scientific and Industrial Research. 1980. Effect of the proposed Hangklip Dam on the Palmiet River mouth. CSIR Report C/SEA 8048: 1-26.
- Council for Scientific and Industrial Research. 1981a. Wilderness Report No. 1. Evaluation of prototype data and the application of a numerical model to the Wilderness lakes and Touw River floodplain. CSIR Report C/SEA 8113.
- Council for Scientific and Industrial Research. 1981b. Hydrological/hydraulic study of Natal estuaries. Mzumbe NS 26. National Research Institute for Oceanology, Council for Scientific and Industrial Research, Stellenbosch, Data Report No. 5: 13 pp.
- Council for Scientific and Industrial Research. 1982a. Wilderness Report No. 2. Evaluation of prototype flood conditions and the application of the numerical model to conditions when the estuary mouth was opened. CSIR Report C/SEA 8255.
- Council for Scientific and Industrial Research. 1982b. Hydrological/hydraulic study of Natal estuaries. uMgababa NS 45. National Research Institute for Oceanology, Council for Scientific and Industrial Research, Stellenbosch, Data Report No. 9: 6 pp.
- Council for Scientific and Industrial Research. 1983a. Hydrological/hydraulic study of Cape estuaries. The Sondags estuary. National Research Institute for Oceanology, Stellenbosch, CSIR memorandum 8303.
- Council for Scientific and Industrial Research. 1983b. The effect of the Mvumase Project on the Tugela estuary and adjacent coastline. CSIR Report C/SEA 8251.
- Council for Scientific and Industrial Research. 1984-1986. Hydrological/hydraulic study of Cape estuaries. Sediment Dynamics Division, National Research Institute for Oceanology, Stellenbosch, CSIR Reports D/8401, 8407, 8502, 8602, 8603.
- Council for Scientific and Industrial Research. 1984a. Kaaimans River estuary: evaluation of infill to estuary from road widening of national route N2. CSIR Report, Stellenbosch, C/SEA 8441: 15 pp.
- Council for Scientific and Industrial Research. 1984b. The Kromme estuary. CSIR Report, Stellenbosch, C/SEA 8454: 21 pp.
- Council for Scientific and Industrial Research. 1984c. Effect of the Inanda Dam on the Mgeni estuary and adjacent coastline. CSIR Report C/SEA 8426.
- Council for Scientific and Industrial Research. 1985a. Freshwater requirements of the Orange River estuary. National Research Institute for Oceanology, Stellenbosch, CSIR Report C/SEA 8533.
- Council for Scientific and Industrial Research. 1985b. Nahoon estuary: removal of sand. NRIO, Stellenbosch, Report OX/CSE 44/1.
- Council for Scientific and Industrial Research. 1985c. The Mdloti Estuary. Status Report No. 15: 14 pp.
- Council for Scientific and Industrial Research. 1988a. Dynamics of the Klein River with reference to the artificial breaching of the estuary mouth. CSIR Report EMA-C 8891: 16 pp. + Appendix.
- Council for Scientific and Industrial Research. 1988b. An evaluation of the effects of the construction of a viaduct across the tidal flats in the vicinity of the White Bridge, Knysna. Prepared for Scott & De Waal Incorporated. CSIR Report EMA/C 8899.
- Council for Scientific and Industrial Research. 1989. Report on the investigation of siltation in the Green Hole, Knysna and technical evaluation of remedial measures. Prepared for the National Parks Board of Trustees, Coastal Areas. CSIR Report EMA/C 8920.

- Council for Scientific and Industrial Research. 1990a. Preliminary assessment of the potential for freshwater extraction from the Olifants estuary. CSIR Report EMA-C 9049: 17 pp. + Appendix.
- Council for Scientific and Industrial Research. 1990b. Hydrological/hydraulic study of Natal estuaries: Data Report No 28: Umhlangankulu NS 8. CSIR Report EMA-D9002.
- Council for Scientific and Industrial Research. 1992. Sedimentation in the Kromme Estuary: Data Report. Presented by the Kromme River Steering Committee. CSIR Report EMA-D9108.
- Council for Scientific and Industrial Research. 2009. Development of the Estuarine Management Plan for Verlorenvlei: Situation assessment (Final Draft). Report prepared for CapeNature and the C.A.P.E. Estuaries Management Programme: 18 pp.
- Council for the Environment. 1989. A policy for coastal zone management in the Republic of South Africa. Part 1. Principles and objectives. Council for the Environment, Pretoria: 11 pp.
- Council for the Environment. 1991. Estuaries, wetlands and coastal lakes. In: A policy for coastal zone management in the Republic of South Africa. Part 2. Guidelines for coastal land-use. Council for the Environment, Pretoria: 31-40.
- Cowan, G.I. 1995. South Africa and the Ramsar Convention. In: Cowan, G.I. (ed.), Wetlands of South Africa, pp. 1-20. Department of Environmental Affairs and Tourism, Pretoria.
- Coward, B.D. 1981. A review of the geology of the Cape West coast (Orange River to Berg River). CSIR Report T/SEA: 71 pp.
- Cowley, P.D. 1998. Fish population dynamics in a temporarily open/closed South African estuary. PhD thesis, Rhodes University, Grahamstown.
- Cowley, P.D. 2000. Jumping moonfish: a courtship dance or a feeding frenzy. Ichthos No. 63: 7.
- Cowley, P.D., Kerwath, S.E., Childs, A-R., Thorstad, E.B., Økland, F. & Næsje, T.F. 2008. Estuarine habitat use in juvenile dusky kob *Argyrosomus japonicus* (Sciaenidae), with implications for management. African Journal of Marine Science 30(2), 247-253.
- Cowley, P.D. & Whitfield, A.K. 2001a. Ichthyofaunal characteristics of a typical temporarily open/closed estuary on the southeast coast of South Africa. Ichthyological Bulletin of the J.L.B. Smith Institute of Ichthyology 71: 1-19.
- Cowley, P.D. & Whitfield, A.K. 2001b. Fish population size estimates from a small intermittently open estuary in South Africa, based on mark-recapture techniques. Marine and Freshwater Research 52: 283-290.
- Cowley, P.D. & Whitfield, A.K. 2002. Biomass and production estimates of a fish community in a small South African estuary. Journal of Fish Biology 61 (Supplement A), 74-89.
- Cowley, P.D., Whitfield, A.K. & Bell, K.N.I. 2001. The surf zone ichthyoplankton adjacent to an intermittently open estuary, with evidence of recruitment during marine overwash events. Estuarine, Coastal and Shelf Science 52(3), 339-348.
- Cowley, P.D., Whitfield, A.K. & Hecht, T. 1998. Estuarine mariculture in South Africa. Strategic options for development and management. South African Network for Coastal and Oceanic Research Occasional Report No.4: 80 pp.
- Cowley, P.D., Wood, A.D., Corroyer, B., Nsubuga, Y. & Chalmers, R. 2003. Protocols contributing to the management of estuaries in South Africa, with a particular emphasis on the Eastern Cape Province. Volume 3. Project C: A survey of fishery resource utilization on four Eastern Cape estuaries (Great Fish, West Kleinemonde, East Kleinemonde & Kowie). Supplementary Report C5: 129-165.
- Cowling, R. & McKenzie, B. 1979. The conservation status of the Keiskamma River mouth region. The Eastern Cape Naturalist No. 66: 28-30.

- Crass, R.S. 1960. Report on a visit to St Lucia: 2 6 October 1956. Natal Parks Board, Pietermaritzburg, Unpublished report: 4 pp.
- Crass, R.S. 1970. Management problems at St Lucia lake. African Wildlife 24: 36-48.
- Crass, R.S. 1976. A historical review of the St Lucia system and its management problems. In: Heydorn, A.E.F. (ed.), Proceedings of the St Lucia Scientific Advisory Council Workshop Meeting Charters Creek 15-17 February 1976. Paper 1: 7 pp. Natal Parks, Game and Fish Preservation Board, Pietermaritzburg.
- Crass, R.S. 1978. Lake St Lucia its value, management and problems. Arena 1(3): 23-25.
- Cretchley, R. 1996. Exploitation of the bait organism *Upogebia africana* (Crustacea: Anomura) in the Knysna estuary. MSc thesis, Rhodes University, Grahamstown.
- Crosby, H.M. 1993. The influence of marina design on water quality a comparative study of three marinas on the eastern Cape coast MSc thesis, University of Port Elizabeth, Port Elizabeth.
- Crowther, J. 1987. Basic physical geography/hydro data for "estuaries" of the southern Cape (CMS 0-50). National Research Institute for Oceanography, Stellenbosch. CSIR Report D8706.
- Crowther, J. 1988a. Sediment redistribution in the Uilkraals estuary as a consequence of human disturbance. MSc thesis, Department of Environmental and Geographical Science, University of Cape Town, Rondebosch.
- Crowther, J. 1988b. Basic physical geography/hydro data for "estuaries" of the Western Cape (CW 1-32). CSIR Data Report D8802.
- Crowther, J. & Grange, N. 1994. Environmental impact assessment of land use options for Thesen Island, Knysna. CSIR Report EMAS-C94070.
- CSIR Environmental Services. 1993a. Environmental impact assessment, eastern shores of Lake St Lucia (Kingsa/Tojan lease area). Volume 1 (Parts 1 and 2). Specialist reports and comments on the specialist reports. CSIR, Pretoria.
- CSIR Environmental Services. 1993b. Environmental impact assessment, eastern shores of Lake St Lucia (Kingsa/Tojan lease area). Volume 2. Reports on the key issues. CSIR, Pretoria.
- CSIR Environmental Services. 1993c. Environmental impact assessment, eastern shores of Lake St Lucia (Kingsa/Tojan lease area). Volume 3. Environmental impact report. CSIR, Pretoria.
- CSIR Environmental Services. 1994. Environmental impact assessment of land use options for Thesen Island, Knysna. Draft scoping document. CSIR Report EMAS-C 94085/A: 1-40.
- Curtin, R., Aquadro, D., Hill, R. & Upsher, S. 1975. Management proposal for Zeekoeivlei. School of Environmental Studies, University of Cape Town, Rondebosch.
- Cyrus, D.P. 1980. The biology of Gerridae Bleeker, 1859 (Teleostei) in Natal estuaries. MSc thesis, University of Natal, Pietermaritzburg.
- Cyrus, D.P. 1984. The influence of turbidity on fish distribution in Natal estuaries. 202 pages. PhD thesis, University of Natal, Pietermaritzburg.
- Cyrus, D.P. 1988a. Episodic events and estuaries: Effects of cyclonic flushing on the benthic fauna and diet of *Solea bleekeri* (Teleostei) in Lake St Lucia on the south-eastern Coast of Africa. Journal of Fish Biology 33 (Supplement A): 1-7.
- Cyrus, D.P. 1988b. Turbidity and other physical factors in Natal estuarine systems. Part 1: Selected estuaries. Journal of the Limnological Society of Southern Africa 14: 60-71.
- Cyrus, D.P. 1988c. Turbidity and other physical factors in Natal estuarine systems. Part 2: Estuarine lakes. Journal of the Limnological Society of Southern Africa 14: 72-81.

- Cyrus, D.P. 1989. The Lake St Lucia system A research assessment. Southern African Journal of Aquatic Sciences 15: 3-27.
- Cyrus, D.P. 1991a. The biology of *Solea bleekeri* (Teleostei) in Lake St Lucia on the south east coast of Africa. Netherlands Journal of Sea Research 27: 209-216.
- Cyrus, D.P. 1991b. The reproductive biology of *Solea bleekeri* (Teleostei) in Lake St Lucia on the south east coast of Africa. South African Journal of Marine Science 10: 45-51.
- Cyrus, D.P. 1991c. Fish conservation in South African estuaries: pressures, problems and prospects. Southern African Journal of Aquatic Sciences 17: 19-27.
- Cyrus, D.P. 1992. Turbidity gradients in two Indo-Pacific estuaries and their influence on fish distribution. Southern African Journal of Aquatic Sciences 18: 51-63.
- Cyrus, D.P. 1998/99a The state of knowledge of water quality and major biotic components of the Mhlathuze Estuary. Southern African Journal of Aquatic Sciences 24: 84-85.
- Cyrus, D.P. 1998/99b. A review of the aquatic avifauna of the Mhlathuze Estuary. Southern African Journal of Aquatic Sciences 24: 130-140.
- Cyrus, D.P. 2001. A preliminary assessment of the impacts on estuarine associated fauna resulting from an intrabasin transfer and fresh water abstraction from aquatic systems in the Richards Bay area of KwaZulu-Natal, South Africa. African Journal of Aquatic Science 26: 115-120.
- Cyrus, D.P. 2002. Estuarine fish and the Environmental Reserve: A look at how the new Water Act aims to retain biodiversity of this faunal group in South Africa. Journal of Fish Biology 61: 272.
- Cyrus, D.P. & Blaber, S.J.M. 1982a. Species identification, distribution and abundance of Gerreidae (Teleostei) Bleeker, 1859 in the estuaries of Natal. South African Journal of Zoology 17: 105-116.
- Cyrus, D.P. & Blaber, S.J.M. 1982b. Mouthpart structure and function and the feeding mechanisms of *Gerres* (Teleostei). South African Journal of Zoology 17: 117-121.
- Cyrus, D.P. & Blaber, S.J.M. 1983a. Diet of *Gerres* fry in the Kosi system. South African Journal of Zoology 18: 403-406.
- Cyrus, D.P. & Blaber, S.J.M. 1983b. The food and feeding ecology of Gerreidae, Bleeker 1859, in the estuaries of Natal. Journal of Fish Biology 22: 373-393.
- Cyrus, D.P. & Blaber, S.J.M. 1984a. The reproductive biology of *Gerres* in Natal estuaries. Journal of Fish Biology 24: 491-504.
- Cyrus, D.P. & Blaber, S.J.M. 1984b. Predation and sources of mortality of Gerreidae Bleeker, 1859 (Teleostei), in Natal estuaries with special reference to the Kosi system. Lammergeyer 32: 14-20.
- Cyrus, D.P. & Blaber, S.J.M. 1984c. The feeding ecology of Gerreidae (Teleostei) in the Kosi system, with special reference to their seasonal diet. Lammergeyer 32: 35-49.
- Cyrus, D.P. & Blaber, S.J.M. 1987a. The influence of turbidity on juvenile marine fish in the estuaries of Natal, South Africa. Continental Shelf Research 7: 1411-1416.
- Cyrus, D.P. & Blaber, S.J.M. 1987b. The influence of turbidity on juvenile marine fishes in estuaries. Part 1. Field studies at Lake St Lucia on the southeastern coast of Africa. Journal of Experimental Marine Biology and Ecology 109: 53-70.
- Cyrus, D.P. & Blaber, S.J.M. 1987c. The influence of turbidity on juvenile marine fishes in estuaries. Part 2. Laboratory studies, comparisons with field data and conclusions. Journal of Experimental Marine Biology and Ecology 109: 71-91.
- Cyrus, D.P. & Blaber, S.J.M. 1988. The potential effects of dredging activities and increased silt load on the St Lucia system, with special reference to turbidity and the estuarine fauna. Water SA 14: 43-47.

- Cyrus, D.P. & Forbes, A.T. 1996. Preliminary results on the role of KwaZulu-Natal harbours as nursery grounds for juveniles of selected marine organisms which utilize estuaries. South African Journal of Wildlife Research 26(1): 26-33.
- Cyrus, D.P., Jerling, H.L., Owen, R.K. & Vivier, L. 2008a. Ecological impacts of a short-term diversion of the Umfolozi/Umsunduze Estuary into the St Lucia system. Coastal Research Unit of Zululand, Investigational Report No. 123: 14 pp.
- Cyrus, D.P., MacKay, C.F. & Weerts, S.P. 2008b. Intrusion of beach-disposed dredger spoil into the Mhlathuze Estuary, South Africa, and its impact on *Zostera capensis*. African Journal of Aquatic Science 33(3): 223-231.
- Cyrus, D., Jerling, H., MacKay, F. & Vivier, L. 2011. Lake St Lucia, Africa's largest estuarine lake in crisis: Combined effects of mouth closure, low levels and hypersalinity. South African Journal of Science 107(3/4): 1-13.
- Cyrus, D.P. & MacKay, C.F. 2007. The environmental reserve and its role in retaining the diversity of birds at the Thukela Estuary. Ostrich 78(3): 621-631.
- Cyrus, D.P. & Martin, T.J. 1988. Distribution and abundance of the benthos in the sediments of Lake Cubhu: a freshwater coastal lake in Zululand, South Africa. Journal of the Limnological Society of Southern Africa 14: 93-101.
- Cyrus, D.P. & Martin, T.J. 1991. The importance of estuaries in the life histories of flatfish species on the southern coast of Africa. Netherlands Journal of Sea Research 27: 255-260.
- Cyrus, D.P. & McLean, S. 1994. Water temperature and the reproductive success of Caspian terns *Sterna caspia* at Lake St Lucia, southeastern coast of Africa. Marine Ornithology 22: 193-203.
- Cyrus, D.P. & McLean, S. 1996. Water temperature and the 1987 fish kill at Lake St Lucia on the south eastern coast of Africa. Southern African Journal of Aquatic Sciences 22: 105-110.
- Cyrus, D.P. & Vivier, L. 2006a. Status of the estuarine fish fauna in the St Lucia estuarine system, South Africa, after 30 months of mouth closure. African Journal of Aquatic Science 31(1): 71-81.
- Cyrus, D.P. & Vivier, L. 2006b. Fish breeding in, and juvenile recruitment to, the St Lucia estuarine system under conditions of extended mouth closure and low lake levels. African Journal of Aquatic Science 31(1): 83-87.
- Cyrus, D.P., Vivier, L. & Jerling, H.L. 2010a. Effect of hypersaline and low lake conditions on ecological functioning of St Lucia estuarine system, South Africa: An overview 2002-2008. Estuarine, Coastal and Shelf Science 86: 535-542.
- Cyrus, D.P., Vivier, L., Owen, R.K. & Jerling, H.L. 2010b. Ecological status and role of the Mfolozi-Msunduzi estuarine system within the iSimangaliso Wetland Park, a World Heritage Site on the south-east coast of South Africa. African Journal of Aquatic Science 35(2): 109-116.
- Cyrus, D.P., Wellmann, E.C. & Martin, T.J. 1993. Diet and reproductive activity of the estuarine roundherring *Gilchristella aestuaria* in Cubhu, a freshwater coastal lake in northern Natal, South Africa. Southern African Journal of Aquatic Sciences 19: 3-13.
- Cyrus, D.P. & Wepener, V. 1997. Dune mining and the Nhlabane system: can biodiversity and the nursery function be maintained? Southern African Journal of Aquatic Sciences 23: 103-113.
- Cyrus, D.P., Wepener, V., MacKay, C.F., Cilliers, P.M., Weerts, S.P. & Viljoen, A. 2000. The effects of intrabasin transfer on the hydrochemistry, benthic invertebrates and ichthyofauna of the Mhlathuze Estuary and Lake Nsezi. Water Research Commission Report No. 722/1/99: 252 pp.
- Daly, M., Perissinotto, R., Laird, M., Dyer, D. & Todaro, A. 2012. Description and ecology of a new species of *Edwardsia* de Quatrefages, 1842 (Anthozoa, Actiniaria) from the St Lucia Estuary, South Africa. Marine Biology Research 8: 233-245.

- Damstra, K.StJ. 1980. The ecology of the Onrus Lagoon. Habitat Working Group, University of Cape Town, Cape Town: 54 pp.
- Daniel, C. 1992. The use of garden forks vs prawn pumps to extract bait organisms from estuarine mudflats. The Naturalist 36(3): 22-24.
- Daniel, C. 1994a. Death by digging: the effect of bait digging on the African mudprawn *Upogebia africana* in the Swartkops estuary. Ichthos 41: 15-16.
- Daniel, C. 1994b. A comparative assessment of gill net and angler's catches in the Swartkops and Sundays estuaries, Eastern Cape. MSc thesis, University of Port Elizabeth, Port Elizabeth.
- Dardis, G. & Plumstead, E.E. 1988. Mudball genesis in a subtropical estuarine environment Mbashe River mouth, Transkei, southern Africa. In: Dardis, G.F. & Moon, B.P. (ed.), Geomorphological studies in southern Africa. Balkema, Rotterdam.
- Das, S.K., Routh, J, Roychoudhury, A.N. & Val Klump, J.V. 2007. Provenance and depositional history of trace metals, major ions and organic matter in Zeekoevlei: An urban lake in South Africa. Applied Geochemistry.
- Das, S.K., Routh, J. & Roychoudhury, A.N. 2008a. Sources and historic changes in polycyclic aromatic hydrocarbon input in a shallow lake, Zeekoevlei, South Africa. Organic Geochemistry 39(8): 1109-1112.
- Das, S.K., Routh, J, Roychoudhury, A.N. & Val Klump, J. 2008b. Elemental (C, N, H and P) and stable isotope (δ¹⁵N and δ¹³C) signatures in sediments from Zeekoevlei, South Africa: a record of human intervention in the lake. Journal of Paleolimnology 39(3): 349-360.
- Das, S.K., Routh, J., Roychoudhury, A.N. & Val Klump, J. 2008c. Major and trace element geochemistry in Zeekoevlei, South Africa: A lacustrine record of present and past processes. Applied Geochemistry 23(8): 2496-2511.
- Das, S.K., Routh, J. & Roychoudhury, A.N. 2009a. Biomarker evidence of macrophyte and plankton community changes in Zeekoevlei, a shallow lake in South Africa. Journal of Paleolimnology 419(3): 507-521.
- Das, S.K., Routh, J., Roychoudhury, A.N., Val Klump, J. & Ranjan, R.K. 2009b. Phosphorus dynamics in shallow eutrophic lakes: an example from Zeekoevlei, South Africa. Hydrobiologia 619(1): 55-66.
- Davey, J.E. 1975. Note on the mechanism of pollen release in *Bruguiera gymnorrhiza*. South African Journal of Botany 41: 269-272.
- David, R.A. 2006. A study of trace metals in estuarine sediment on the KwaZulu-Natal coast MSc thesis, University of KwaZulu-Natal, Durban.
- Davies, B.R. 1980. The identification of the mytilids *Musculus virgiliae* Barnard, *Arcuatula capensis* (Krauss) and *Brachiodontes variabilis* Krauss, with corrections to the literature and a note on their distribution. Transactions of the Royal Society of South Africa 44: 225-236.
- Davies, B.R. 1982a. Interim management and research recommendations for Sandvlei. Unpublished report prepared for the Cape Town City Council: 7 pp.
- Davies, B.R. 1982b. Studies on the zoobenthos of some southern Cape coastal lakes. Spatial and temporal changes in the benthos of Swartvlei, South Africa, in relation to changes in the submerged littoral macrophyte community. Journal of the Limnological Society of Southern Africa 8: 33-45.
- Davies, B.R. 1983. Report on reed removal at Zeekoevlei and commentary on aerial photographs (1968 and 1980) showing the development of emergent and submerged vegetation in the vlei. Vleis Management Group of the Cape Town City Council, Unpublished Report No. 6: 7 pp.
- Davies, B.R. 1984. The zoobenthos of the Touw River floodplain. Part 1. The benthos of the Wilderness lagoon, Touw River and the Serpentine, and the effects of submerged plant cutting. Journal of the Limnological Society of southern Africa 10: 76-78.

- Davies, B.R. 1987. Report on the likely limnological impacts of the proposed dam (Jakkalskraal Project) on the Piesang River and its estuary. Ninham Shand, Consulting Engineers, Cape Town: 11 pp.
- Davies, B.R. & Day, J.A. 1986. The biology and conservation of South Africa's vanishing waters. University of Cape Town, Rondebosch.
- Davies, B.R. & Stewart, B.A. 1984. A note on salinity and oxygen stratification in the Marina Da Gama, Zandvlei. Journal of the Limnological Society of Southern Africa 10: 76-78.
- Davies, B.R., Stuart, V. & de Villiers, M. 1989. The filtration activity of a serpulid polychaete population [*Ficopomatus enigmaticus* (Fauvel)] and its effects on water quality in a coastal marina. Estuarine, Coastal and Shelf Science 29: 613-620.
- Davies, D.H. 1964. The miocene shark fauna of the southern St Lucia area. Oceanographic Research Institute Investigational Report No. 10.
- Davies, H.A. 1987. Factors affecting the distribution of zooplankton in Knysna estuary, South Africa. MSc thesis, University of Cape Town, Rondebosch.
- Davis, J.A., van Blerk, L.L., Kirby, R. & Hecht, T. 2003. Genetic variation in the mud crab *Scylla serrata* (Forskål, 1775) (Crustacea: Portunidae) in South African estuaries. African Zoology 38(2): 343-350.
- Day, J.A. 2000. Marine and estuarine studies in South Africa: an historical perspective. Transactions of the Royal Society of South Africa 55(2): 101-105.
- Day, J.H. 1951. The ecology of South African estuaries. Part 1. A review of estuarine conditions in general. Transactions of the Royal Society of South Africa 33: 53-91.
- Day, J.H. 1952. The ecology of South African estuaries. Natal Society for the Preservation of Wildlife 1(2): 5-8.
- Day, J.H. 1959. The biology of Langebaan Lagoon: a study of the effect of shelter from wave action. Transactions of the Royal Society of South Africa 35: 475-547.
- Day, J.H. 1964. The origin and distribution of estuarine animals in South Africa. In: Davis, D.H.S. (ed.), Ecological Studies in Southern Africa. Monographia Biologicae 24: 159-173.
- Day, J.H. 1967. The biology of Knysna estuary, South Africa. In: Lauff, G.H. (ed.), Estuaries, pp. 397-407. American Association for the Advancement of Science, Washington.
- Day, J.H. 1974a. The ecology of the Morrumbene Estuary, Moçambique. Transactions of the Royal Society of South Africa 41(1): 43-97.
- Day, J.H. 1974b. A guide to marine life on South African shores. A.A. Balkema, Cape Town: 300 pp.
- Day, J.H. 1980. What is an estuary? South African Journal of Science 76: 198.
- Day, J.H. 1981a. The nature, origin and classification of estuaries. In: Day, J.H. (ed.), Estuarine Ecology with Particular Reference to Southern Africa, pp. 1-6. A.A. Balkema, Cape Town.
- Day, J.H. 1981b. Coastal hydrodynamics, sediment transport and inlet stability. In: Day, J.H. (ed.), Estuarine Ecology with Particular Reference to Southern Africa, pp. 7-26. A.A. Balkema, Cape Town.
- Day, J.H. 1981c. Estuarine currents, salinities and temperatures. In: Day, J.H. (ed.), Estuarine Ecology with Particular Reference to Southern Africa, pp. 27-44. A.A. Balkema, Cape Town.
- Day, J.H. 1981d. Estuarine sediments, turbidity and the penetration of light. In: Day, J.H. (ed.), Estuarine Ecology with Particular Reference to Southern Africa, pp. 45-56. A.A. Balkema, Cape Town.
- Day, J.H. 1981e. The chemistry and fertility of estuaries. In: Day, J.H (ed.), Estuarine Ecology with Particular Reference to Southern Africa, pp. 57-76. A.A. Balkema, Cape Town.

- Day, J.H. 1981f. The estuarine flora. In: Day, J.H. (ed.), Estuarine Ecology with Particular Reference to Southern Africa, pp. 77-100. A.A. Balkema, Cape Town.
- Day, J.H. 1981g. The estuarine fauna. In: Day, J.H. (ed.), Estuarine Ecology with Particular Reference to Southern Africa, pp. 147-178. A.A. Balkema, Cape Town.
- Day, J.H. 1981h. Summaries of current knowledge of 43 estuaries in southern Africa. In: Day, J.H. (ed.), Estuarine Ecology with Particular Reference to Southern Africa, pp. 251-330. A.A. Balkema, Cape Town.
- Day, J.H., Blaber, S.J.M. & Wallace, J.H. 1981. Estuarine fishes. In: Day, J.H. (ed.), Estuarine Ecology with Particular Reference to Southern Africa, pp. 197-221. A.A. Balkema, Cape Town.
- Day, J.H. & Grindley, J.R. 1981a. The estuarine ecosystem and environmental constraints. In: Day, J.H. (ed.), Estuarine Ecology with Particular Reference to Southern Africa, pp. 345-372. A.A. Balkema, Cape Town.
- Day, J.H. & Grindley, J.R. 1981b. The management of estuaries. In: Day, J.H. (ed.), Estuarine Ecology with Particular Reference to Southern Africa, pp. 373-397. A.A. Balkema, Cape Town.
- Day, J.H., Millard, N.A.H. & Broekhuysen, G.J. 1954. The ecology of South African estuaries. Part 4: The St Lucia system. Transactions of the Royal Society of South Africa 34: 129-156.
- Day, J.H., Millard, N.A.H. & Harrison, A.D. 1952. The ecology of South African estuaries. Part 3. Knysna: A clear open estuary. Transactions of the Royal Society of South Africa 33: 367-413.
- Day, J.H. & Morgans, J.F.C. 1956. The ecology of South African estuaries. Part 7: The biology of Durban Bay. Annals of the Natal Museum 13: 259-312.
- Dayimani, V.T. 2002. Population structure and utilisation of mangroves in the Mngazana estuary. MSc thesis, Nelson Mandela Metropolitan University, Port Elizabeth.
- Deacon, N. & Hecht, T. 1995. Observations on the thermoregulatory behaviour of juvenile spotted grunter, *Pomadasys commersonnii* (Haemulidae: Pisces). Journal of Applied Ichthyology 11: 100-110.
- Deacon, N. & Hecht, T. 1996. The effect of temperature and photoperiod on the growth of juvenile spotted grunter *Pomadasys commersonnii* (Haemulidae: Pisces). South African Journal of Marine Science 17: 55-60.
- Deale, M. 2010. Recovery dynamics of zooplankton following a mouth-breaching event in the temporarily-open Mdloti Estuary. MSc thesis, University of KwaZulu-Natal, Durban: 84 pp.
- Deale, M., Perissinotto, R. & Carrasco, N.K. 2013. Recovery dynamics of zooplankton following a mouth-breaching event in the temporarily-open Mdloti Estuary, South Africa. African Journal of Aquatic Sciences. In press.
- De Decker, H.P. 1986. Contributions to the ecology of the benthic macrofauna of the Bot River estuary. MSc thesis, University of Cape Town, Rondebosch.
- De Decker, H.P. 1987. Breaching the mouth of the Bot River estuary, South Africa: impact on its benthic macrofaunal communities. Transactions of the Royal Society of South Africa 46: 231-250.
- De Decker, H.P. 1989. Report No. 40: Klein (CSW 16). In: Heydorn, A.E.F. & Morant, P.D. (eds), Estuaries of the Cape. Part II. Synopses of Available Information on Individual Systems. CSIR Research Report No. 439: 87 pp.
- De Decker, H.P. & Bally, R. 1985. The benthic macrofauna of the Bot River estuary, South Africa, with a note on its meiofauna. Transactions of the Royal Society of South Africa 45: 379-396.
- De Decker, H.P. & Bennett, B.A. 1985. A comparison of the physiological condition of the southern mullet *Liza richardsoni* (Smith), in a closed estuary and the sea. Transactions of the Royal Society of South Africa 45: 427-436.

- de Freitas, A.J. 1980. The Penaeoidea of southeast Africa. PhD thesis, University of the Witwatersrand, Johannesburg: 480 pp.
- de Freitas, A.J. 1986. Selection of nursery areas by six southeast African Penaeidae. Estuarine, Coastal and Shelf Science 23: 901-908.
- de Keyser, J.M.N. 1987. Growth of the Pacific oyster *Crassostrea gigas* (Mollusca: Bivalvia) in the blue hole (Swartkops estuary) Port Elizabeth, South Africa. MSc thesis, University of Port Elizabeth, Port Elizabeth.
- de Kock, A.C. 1985. Polychlorinated biphenyls and organochloride compounds in marine and estuarine systems. MSc thesis, University of Port Elizabeth, Port Elizabeth.
- de Kock, A.C. & Lord, D. 1988. Kinetics of the uptake and elimination of polychlorinated biphenols by an estuarine fish species *Rhabdosargus holubi* after aqueous exposure. Chemosphere 17: 2381-2390.
- de Villiers, C.J. 1990. Aspects of the biology of the infaunal bivalve mollusc *Solen cylindraceus* (Hanley) in the Kariega estuary. PhD thesis, Rhodes University, Grahamstown: 187 pp.
- de Villiers, C.J. & Allanson, B.R. 1988. Efficiency of particle retention in *Solen cylindraceus* (Hanley)(Mollusca: Bivalvia). Estuarine, Coastal and Shelf Science 26: 421-428.
- de Villiers, C.J. & Allanson, B.R. 1989. Osmotic properties of an infaunal estuarine bivalve *Solen cylindraceus* (Hanley). Journal of Molluscan Studies 55: 45-51.
- de Villiers, C.J., Allanson, B.R. & Hodgson, A.N. 1989. The effect of temperature on the filtration rate of *Solen cylindraceus* (Hanley)(Mollusca: Bivalvia). South African Journal of Zoology 24: 11-17.
- de Villiers, C.J. & Hodgson, A.N. 1993. The filtration and feeding physiology of the infaunal estuarine bivalve *Solen cylindraceus* Hanley 1843. Journal of Experimental Marine Biology and Ecology 167: 127-142.
- de Villiers, C.J., Hodgson, A.N. & Allanson, B.R. 1989. The effect of temperature on the filtration rate and distribution of *Solen cylindraceus* (Hanley). In: Ryland, J.S. & Tyler, P.A. (eds), Reproduction, Genetics and Distributions of Marine Organisms, pp. 459-465. Olsen & Olsen, Denmark.
- de Villiers, C.J., Hodgson, A.N. & Forbes, A.T. 1999. Studies on estuarine macroinvertebrates. In: Allanson, B.R. & Baird, D. (eds), Estuaries of South Africa, pp. 167-207. Cambridge University Press, Cambridge.
- de Villiers, L. 1988. Sedimentation changes in the Breede River estuary. MSc thesis, University of Cape Town, Rondebosch.
- de Wet, P.S. 1988. Aspects of the feeding ecology of *Rhabdosargus holubi* in the Swartkops estuary. MSc thesis, University of Port Elizabeth, Port Elizabeth.
- de Wet, P.S. & Marais, J.F.K. 1990. Stomach content analysis of juvenile Cape stumpnose *Rhabdosargus holubi* in the Swartkops estuary, South Africa. South African Journal of Marine Science 9: 127-133.
- Demetriades, N.T. 1990. Some aspects of the population dynamics of the commercially important Natal penaeid prawns. MSc thesis, University of Natal, Durban.
- Dent, M. & Breen, C.M. 2001. Becoming involved in estuary management. In: Breen, C.M. & McKenzie, M. (eds), Managing Estuaries in South Africa. An introduction, pp. 32-39. Institute of Natural Resources, Pietermaritzburg.
- Department of Constitutional Development & Planning. 1983. Knysna-Wilderness-Plettenberg Bay Guide Plan. Government Printer, Pretoria: 99 pp.
- Department of Planning. 1970. Riviermonde, strandmere en vleie. Vol. 4. Knysna-Wilderness meerkompleks. Department of Planning, Pretoria: 97 pp.
- Department of Planning. 1971. Investigation into the utilization of river mouths, lagoons and vleis in the Republic of South Africa. Department of Planning, Pretoria.

- Department of Water Affairs. 1978. St Lucia Lake: cross sections. Hydrographic Survey, Division of Planning Services Report.
- Department of Water Affairs. 1984. St Lucia Lake: cross sections. Hydrographic Survey, Division of Planning Services Report.
- Department of Water Affairs. 1985. St Lucia Lake: capacity determination. Directorate Survey Services, Department of Water Affairs, Report No. SW300/09/H002.
- Department of Water Affairs & Forestry. 1994a. Plettenberg Bay coastal catchment study. Department of Water Affairs & Forestry, Pretoria.
- Department of Water Affairs & Forestry. 1994b. Algoa reconnaissance flow assessment work session. Department of Water Affairs & Forestry, Pretoria.
- Department of Water Affairs and Forestry. 2000. Resource Directed Measures for the Mtata and adjacent estuaries. Prepared by J.B. Adams of NMMU for the Department of Water Affairs and Forestry, Pretoria.
- Department of Water Affairs and Forestry. 2001. Amatola Water Resource System: Environmental water requirements: Intermediate determination of resource directed measures for the Nahoon Estuary. Prepared by S. Taljaard of the CSIR for the Department of Water Affairs and Forestry, Pretoria. CSIR Report ENV-S-C 2001-064.
- Department of Water Affairs and Forestry. 2002. Rapid Determination of Resource Directed Measures of the Mdloti Estuary (including preliminary estimates of capping flows for Mdloti and Mhlanga Estuaries). Specialist report prepared by the CSIR for the Department of Water Affairs and Forestry.
- Department of Water Affairs and Forestry. 2003a. Preliminary Ecological Reserve Determinations for estuaries: Determination of the Preliminary Ecological Reserve on a Rapid level for the Orange River Estuary. Prepared by S Taljaard of the CSIR for the Department of Water Affairs and Forestry, Pretoria. CSIR Report ENV-S-C 2003-113.
- Department of Water Affairs and Forestry. 2003b. Intermediate Determination of Resource Directed Measures for the Breede River Estuary. Prepared by S. Taljaard of the CSIR as part of the Breede River Basin Study. DWAF Report No. PH 00/00/1102: 294 pp.
- Department of Water Affairs and Forestry. 2003c. Intermediate Determination of Resource Directed Measures for the Breede River Estuary. Prepared by S Taljaard of CSIR as part of the Breede River Basin Study. DWAF Report PH 00/00/1102.
- Department of Water Affairs and Forestry. 2003d. Ecological Reserve Determination on a Rapid level for the Tsitsikamma Estuary (including preliminary assessments on other estuaries in K80 Tertiary Catchment). Prepared by S Taljaard of CSIR for the Department of Water Affairs and Forestry, Pretoria.
- Department of Water Affairs and Forestry. 2003e. Determination of the Preliminary Ecological Reserve on a Rapid level for the Mhlanga Estuary. Prepared by S. Taljaard of the CSIR for the Department of Water Affairs and Forestry, Pretoria. CSIR Report ENV-S-C 2003-082.
- Department of Water Affairs and Forestry. 2004a. Thukela Estuarine Flow Requirements Report Reserve determination study Thukela River System (Volume 1). DWAF Report PBV 000-00-10308.
- Department of Water Affairs and Forestry. 2004b. Thukela Estuarine Flow Requirements Report Reserve Determination study Thukela River System (Volume 2). DWAF Report PBV 000-00-10308.
- Department of Water Affairs and Forestry. 2004c. Determination of the Preliminary Ecological Reserve on a Rapid level for the St Lucia estuary. Prepared by L van Niekerk of the CSIR for the Department of Water Affairs and Forestry, Pretoria.
- Department of Water Affairs and Forestry. 2006a. Kromme/Seekoei catchments Reserve Determination study Technical component. Kromme Estuary. DWAF Report RDM/K90/04/CON/0605.

- Department of Water Affairs and Forestry. 2006b. Kromme/Seekoei catchments Reserve Determination study Technical component. Seekoei Estuary. DWAF Report RDM/K90/04/CON/0705.
- Department of Water Affairs and Forestry. 2006c. Kromme/Seekoei catchments Reserve Determination study Technical component. Monitoring Report: Estuaries. DWAF Report RDM/K90/00/CON/0805.
- Department of Water Affairs and Forestry. 2006d. Determination of the Preliminary Ecological Reserve on the Rapid level for the Siyaya Estuary. Prepared by NT Demetriades of Marine and Estuarine Research for Department of Water Affairs and Forestry.
- Department of Water Affairs and Forestry. 2007a. Matjies Estuary Rapid Reserve Determination study Technical Report. Prepared by NMMU for DWAF, Pretoria.
- Department of Water Affairs and Forestry. 2007b. Sout Estuary Intermediate Reserve Determination study Technical Report. Prepared by NMMU for DWAF, Pretoria.
- Department of Water Affairs and Forestry. 2008a. Reserve determination studies for selected surface water, groundwater, estuaries and wetlands in the Outeniqua (Groot Brak and other water resources, excluding wetlands) catchment. Ecological water requirements studies Estuarine RDM Report Volume 3: Maalgate, Gwaing, Kaaimans and Noetsie Assessment. DWAF Report RDM/K40 K50/00/CON/0307.
- Department of Water Affairs and Forestry. 2008b. Ecological water requirements study: Intermediate level: Sundays Estuary Templates. Prepared by T. Wooldridge & JB Adams of NMMU for the Department of Water Affairs and Forestry, Pretoria.
- Department of Water Affairs and Forestry. 2009a. Reserve determination studies for selected surface water, groundwater, estuaries and wetlands in the Outeniqua (Groot Brak and other water resources, excluding wetlands) catchment. Ecological water requirements studies Estuarine RDM Report: Goukamma Assessment. DWAF Report RDM/K10 K30: K40E/00/CON/0407.
- Department of Water Affairs and Forestry. 2009b. Reserve determination studies for selected surface water, groundwater, estuaries and wetlands in the Outeniqua (Groot Brak and other water resources, excluding wetlands) catchment: Ecological water requirements studies Estuarine RDM Report: Groot Brak Assessment. Pretoria. Dept. of Water Affairs and Forestry, Report RDM/K10 K30: K40E/00/CON/0307.
- Deyzel, H.P. 2004. The zooplankton and hyperbenthos of the Mngazana estuary, with particular reference to two tidal creeks. MSc thesis, Department of Zoology, University of Port Elizabeth, Port Elizabeth.
- Dick, R.I. 1990. Zeekoevlei sediments: Physical characteristics and inter-relations with overlying water. Zeekoevlei Working Group of the Inland Waters Management Team, Cape Town City Council, Unpublished Report.
- Dicken, M. 2010. The ichthyofauna of the Port of Ngqura, South Africa. African Journal of Marine Science 32(3): 491-499.
- Dimopoulos, G. 2005. Applying the contingent valuation method to value fresh water inflows into the Knysna, Great Brak and Little Brak estuaries. Masters thesis, Nelson Mandela Metropolitan University, Port Elizabeth.
- Dinkele, B. 1977. Problems at St Lucia. Stywe Lyne/Tight Lines 18(3): 31.
- Donnelly, F.A. 1981. The schistosomiasis transmission potential of brackish waters. MSc thesis, University of Natal, Pietermaritzburg.
- Donnelly, F.A., Appleton, C.C., Begg, G. & Schutte, C. 1984. Bilharzia transmission in Natal's estuaries and lagoons: fact or fiction? South African Journal of Science 80: 455-460.
- Draper, J.R. 1965. St Lucia barren wilderness or nature reserve? Animals 7(10): 271-272.
- Drennan, P.M. 1986. Aspects of salt excretion in some species of *Avicennia*. PhD thesis, University of Natal, Durban.

- Driver, A., Maze, K., Rouget, M., Lombard, A., Nel, J., Turpie, J., Cowling, R., Desmet, P., Goodman, P., Harris, J., Jonas, Z., Reyers, B., Sink, K., Strauss, T. 2005. National Spatial Biodiversity Assessment 2004: priorities for biodiversity conservation in South Africa. Strelitzia 17. South African National Biodiversity Institute, Pretoria: 45 pp.
- Dundas, A. 1994. Comparative analysis of fish abundance and diversity in three semi-enclosed estuaries in the Eastern Cape. MSc thesis, University of Port Elizabeth, Port Elizabeth.
- du Preez, H.H. 1987. Laboratory studies on the oxygen consumption of the marine teleost, *Lichia amia* (Linnaeus, 1758). Comparative Biochemistry and Physiology 88A: 523-532.
- du Preez, H.H. & Cockroft, A.C. 1988a. Nonfaecal and faecal losses of *Pomadasys commersonni* (Teleostei: Pomadasyidae) feeding on the surf clam, *Donax serra*. Comparative Biochemistry and Physiology 90A (1): 63-70.
- du Preez, H.H. & Cockroft, A.C. 1988b. Nonfaecal and faecal losses of the marine teleost, *Lichia amia* (Linnaeus, 1758), feeding on live southern mullet, *Liza richardsonii* (Smith, 1846). Comparative Biochemistry and Physiology 90A (1): 71-77.
- du Preez, H.H., McLachlan, A. & Marais, J.F.K. 1986a. Oxygen consumption of a shallow water teleost, the spotted grunter *Pomadasys commersonni* (Lacepede, 1802). Comparative Biochemistry and Physiology 84A: 61-70.
- du Preez, H.H., Strydom, W. & Winter, P.E.D. 1986b. Oxygen consumption of two marine teleosts, *Lithognathus mormyrus* (Linnaeus, 1758) and *Lithognathus lithognathus* (Cuvier, 1830)(Teleostei: Sparidae). Comparative Biochemistry and Physiology 85A: 313-331.
- du Preez, M. & Hosking, S.G. 2010. Estimating the recreational value of freshwater inflows into the Klein and Kwelera estuaries: An application of the zonal travel cost method. Water SA 36(5): 553-562.
- Dutton, T.P. 1964. St Lucia: gem of the north coast Lantern March Issue: 11-19.
- Dutton, P. 2004. St Lucia (rising). African Wildlife 58(2): 17.
- Duvenage, I.R. 1983. Getyrivieroppervlaktes van sommige getyriviere aan die Kaapse kus. National Research Institute for Oceanology, Stellenbosch, internal report: 6 pp. + 167 figs.
- Duvenage, I.R. & Morant, P.D. 1984. Report No. 31: Keurbooms/Bitou system (CMS 19) Piesang (CMS 18). In: Heydorn, A.E.F. & Grindley, J.R. (eds), Estuaries of the Cape. Part II. Synopses of Available Information on Individual Systems. CSIR Research Report No. 430: 64 pp.
- Dye, A.H. 1977. An ecophysiological study of the benthic meiofauna of the Swartkops estuary. MSc thesis, University of Port Elizabeth, Port Elizabeth.
- Dye, A.H. 1978a. An ecophysiological study of the meiofauna of the Swartkops estuary. 1. The sampling sites: Physical and chemical features. Zoologica Africana 13: 1-18.
- Dye, A.H. 1978b. Epibenthic algal production in the Swartkops estuary. Zoologica Africana 13: 157-158.
- Dye, A.H. 1978c. Seasonal fluctuations in the vertical distribution of meiofauna in the Swartkops estuary. Zoologica Africana 13: 207-212.
- Dye, A.H. 1979. Aspects of the ecology of the meiofauna in Mngazana estuary, Transkei. South African Journal of Zoology 14: 67-73.
- Dye, A.H. 1983a. Oxygen consumption by sediments in a southern African mangrove swamp. Estuarine, Coastal and Shelf Science 17: 473-478.
- Dye, A.H. 1983b. Composition and seasonal fluctuations of meiofauna in a southern African mangrove estuary. Marine Biology 73: 165-170.

- Dye, A.H. 1983c. Vertical and horizontal distribution of meiofauna in mangrove sediments in Transkei, southern Africa. Estuarine, Coastal and Shelf Science 16: 591-598.
- Dye, A.H., Erasmus, T. & Furstenburg, J.P. 1978. An ecophysiological study of the benthic meiofauna of the Swartkops estuary. 3. Partition of benthic oxygen consumption and the relative importance of the meiofuana. Zoologica Africana 13: 187-200.
- Dye, A.H. & Furstenburg, J.P. 1978. An ecophysiological study of the meiofauna of the Swartkops estuary. 2. The meiofauna: Composition, distribution, seasonal fluctuation and biomass. Zoologica Africana 13: 19-32.
- Dye, A.H. & Furstenberg, J.P. 1981. Estuarine meiofauna. In: Day, J.H. (ed.), Estuarine Ecology with Particular Reference to Southern Africa, pp. 179-186. A.A. Balkema, Cape Town.
- Dye, A.H. & Lasiak, T.A. 1986. Assimilation efficiencies of fiddler crabs and deposit -feeding gastropods from tropical mangrove sediments. Comparative Biochemistry and Physiology 87A: 341-344.
- Dyer, D.C., Perissinotto, R. & Carrasco, N.K. 2013. Dietary variation in the Mozambique tilapia (*Oreochromis mossambicus*) in the St Lucia Estuary: a stable isotope approach. Marine Ecology Progress Series 476: 199-214.
- Eagle, G.A. & Bartlett, P.D. 1984. Preliminary chemical studies in four Cape estuaries. CSIR Report T/SEA 8307: 46 pp.
- Edgcumbe, D.J. 1980. Some preliminary observations on the submerged aquatic *Zostera capensis* Setchell. Journal of South African Botany 46: 53-66.
- Edwards, K.Z. 1969. The Swartkops survey. Eastern Cape Naturalist 37: 14-16.
- Edwards, R. & Moll, E.J. 1972. The Beachwood mangroves and their present status and a plan for their conservation. Wildlife Society of South Africa, Natal Field Work Section Project Report 21: 1-12.
- Ellender, B.R., Taylor, G.C. & Weyl, O.L.F. 2012. Validation of growth zone deposition rate in otoliths and scales of flathead mullet *Mugil cephalus* and mullet *Myxus capensis* from fish of known age. African Journal of Marine Science 34(3): 455-458.
- Ellender, B.R., Weyl, O.L.F., Shanyengange, M.K. & Cowley, P.D. 2008. Juvenile population dynamics of *Oreochromis mossambicus* in an intermittently open estuary at the limit of its natural distribution. African Zoology 43(2): 277-283.
- Elliott, M., Whitfield, A.K., Potter, I.C., Blaber, S.J.M., Cyrus, D.P., Nordlie, F.G. & Harrison, T.D. 2007. The guild approach to categorizing estuarine fish assemblages in estuaries: a global review. Fish and Fisheries 8: 241-268.
- Els, S.F. 1982. Distribution and abundance of two crab species on the Swartkops estuary saltmarshes and the energetics of the *Sesarma catenata* population. MSc thesis, University of Port Elizabeth, Port Elizabeth.
- EMATEK. 1990. Great Brak River environmental study with reference to a management plan for the Wolwedans Dam. CSIR Report EMA-C9036.
- EMATEK. 1992. Great Brak estuary management programme. Report on the monitoring results for the period April 1990 to March 1992. Department of Water Affairs & Forestry, Pretoria.
- Emmerson, W.D. 1983. Tidal exchange of two decapod larvae *Palaemon pacificus* (Caridea) and *Upogebia africana* (Thalassinidae) between the Swartkops River estuary and adjacent coastal waters. South African Journal of Zoology 18: 326-330.
- Emmerson, W.D. 1985a. The nutrient status of the Swartkops River estuary, eastern Cape. Water SA 11: 189-198.
- Emmerson, W.D. 1985b. Fecundity, laboratory rearing and larval growth of *Palaemon pacificus* (Stimpson)(Decapoda, Palaemonidae). Crustaceana 49: 277-289.

- Emmerson, W.D. 1985c. Seasonal abundance, growth and production of *Palaemon pacificus* (Stimpson) in eastern Cape tidal pools. South African Journal of Zoology 20: 221-231.
- Emmerson, W.D. 1986. The ecology of *Palaemon pacificus* (Stimpson) associated with *Zostera capensis* Setchell. Transactions of the Royal Society of South Africa 46: 79-97.
- Emmerson, W.D. 1987. Tidal migration and feeding of the shrimp *Palaemon pacificus* (Stimpson). South African Journal of Science 83: 413-416.
- Emmerson, W.D. 1988. Estuaries in the Transkei: their past, present and future. South African National Scientific Programmes Report No. 155: 19-27.
- Emmerson, W.D. 1989. The nutrient status of the Sundays River estuary, South Africa. Water Research 23: 1059-1067.
- Emmerson, W.D. 1990. The effect of temperature and season on the aerial oxygen consumption of *Urca urvillei* (H. Milne Edwards)(Decapoda: Ocypodidae). Journal of Thermal Biology 15: 41-46.
- Emmerson, W.D. 1994. A note on three uncommon southern African grapsids, *Helice leachi* Hess, 1865, *Sesarma (Sesarma) longipes* Krauss, 1843 and *Sesarma (Sesarma) smithi* H. Milne Edwards. Crustaceana 67(3): 316-323.
- Emmerson, W.D. 2005. The nutrient status of Mngazana, a warm temperate mangrove estuary in the Transkei, Eastern Cape, South Africa. Wetlands Ecology and Management 13: 405-418.
- Emmerson, W.D. & Alexander, M.D. 1986. Shell utilization and morphometrics of the hermit crab *Diogenes brevirostris* Stimpson. South African Journal of Zoology 21: 211-216.
- Emmerson, W.D., Cannicci, S. & Porri, F. 1986. New records for *Parasesarma leptosoma* (Hilgendorf, 1869) (Crustacea: Decapoda: Brachyura: Sesarmidae) from mangroves in Mozambique and South Africa. African Zoology 38(2): 351-355.
- Emmerson, W.D. & Erasmus, T. 1987. The nutrient status of the Kromme River estuary, South Africa. Hydrobiologia 148: 87-96.
- Emmerson, W.D. & McGwynne, L.E. 1992. Feeding and assimilation of mangrove leaves by the crab *Sesarma meinerti* de Man in relation to leaf-litter production in Mngazana, a warm-temperate southern African mangrove swamp. Journal of Experimental Biology and Ecology 157: 41-53.
- Emmerson, W.D. & Ndenze, T.T. 2007. Mangrove tree specificity and conservation implications of the arboreal crab *Parasesarma leptosoma* at Mngazana, a mangrove estuary in the Eastern Cape, South Africa. Wetlands Ecology and Management 15: 13-25.
- Emmerson, W.D., Watling, H.R. & Watling, R.J. 1982. Community analyses in the Kromme and Swartkops estuaries and in the Algoa Bay region. University of Port Elizabeth, Zoology Department Report No. 16: 1-128.
- Enviro-Fish Africa (Pty) Ltd. 2007. Gamtoos Estuarine Management Plan. Vol. 1: Situation assessment. Report prepared for CapeNature and C.A.P.E. Estuaries Management Programme: 58 pp.
- Enviro-Fish Africa (Pty) Ltd. 2008a. Gouritz Estuarine Management Plan. Vol. 1: Situation assessment. Report prepared for CapeNature and C.A.P.E. Estuaries Management Programme: 81 pp.
- Enviro-Fish Africa (Pty) Ltd. 2008b. Gamtoos Estuarine Management Plan. Vol. 2: Draft Estuarine Management Plan. Report prepared for CapeNature and C.A.P.E. Estuaries Management Programme: 45 pp.
- Enviro-Fish Africa (Pty) Ltd. 2009. Swartkops Integrated Environmental Management Plan. Vol. 1: Situation assessment. Report prepared for Nelson Mandela Bay Municipality: 85 pp.
- Environmental Advisory Services. 1990a. Nhlabane wetland study. EAS Investigational Report No. 34: 28 pp.

- Environmental Advisory Services. 1990b. Victoria embankment waterfront project: environmental investigations. EAS Investigational Report No. 35: 67 pp.
- Environmental Advisory Services. 1990c. Preliminary EIA of N2 crossing of Mhlungwa lagoon. EAS Investigational Report No. 38: 57 pp.
- Environmental Advisory Services. 1991a. Environmental evaluation of Hyde Park (Blythedale Beach). Investigational Report No. 45: 25 pp.
- Environmental Advisory Services. 1991b. Preliminary environmental evaluation of the Mzamba-Mtentu region. Investigational Report No. 48: 17 pp.
- Environmental Advisory Services. 1992a. Red data book species of the Hawaan forest and its immediate surrounds. Investigational Report No. 53: 13 pp.
- Environmental Advisory Services. 1992b. The effects of an increased discharge of treated sewage effluent into the Little Manzimtoti lagoon. Investigational Report No. 57: 20 pp.
- Environmental Advisory Services. 1993. Initial assessment of the potential EIA of constructing berths 605 and 606 at the port of Richards Bay. Investigational Report No. 63: 54 pp.
- Environmental Advisory Services. 1996. An environmental review of the Master Plan for the Port of Richards Bay. EAS Investigational Report No. 89: 62 pp.
- Esterhuysen, K. 1982. The Seekoei estuary: example of disrupted sedimentary ecology. University of Port Elizabeth, Rosie Report No. 5: 92 pp.
- Esterhuysen, K. 1983. Sedimentary ecology of Seekoei estuary. The Naturalist 27(2): 6-11.
- Esterhuysen, K. & Reddering, J.S.V.1985. Sedimentation in the Nahoon estuary. University of Port Elizabeth, ROSIE Report No. 10: 1-98.
- Esterhuysen, K. & Rust, I.C. 1987. Channel migration in the lower Swartkops estuary. South African Journal of Science 83: 521-525.
- Every, B. 1970. The birds of the Coega river mouth. Eastern Cape Naturalist No. 40: 22-23.
- Every, B. 1973. Wintering waders on the Swartkops River. Bee-eater 24(3): 7.
- Fairall, N. 1981. A study of the bioenergetics of the red-knobbed coot *Fulica cristata* on a South African estuarine lake. South African Journal of Wildlife Research 11: 1-4.
- Fairhurst, L., Attwood, C.G., Durholtz, M.D. & Moloney, C.L. 2007. Life history of the steentjie *Spondyliosoma emarginatum* (Cuvier 1830) in Langebaan Lagoon, South Africa. African Journal of Marine Science 29(1): 79–92.
- Farrant, J.M. 1986. Some studies on the recalcitrant behaviour of propagules of *Avicennia marina*. MSc thesis, University of Natal, Durban.
- Farrant, J.M., Berjak, P. & Pammenter, N.W. 1987. Ecological significance of three-phase production of roots during germination and establishment of the recalcitrant propagules of *Avicennia marina*. South African Journal of Science 83: 236-237.
- Fearnhead, E.A. & Fabian, B.C. 1971. The ultrastructure of the gill of *Monodactylus argenteus* (a euryhaline teleost fish) with particular reference to morphological changes associated with changes in salinity. Oceanographic Research Institute Investigational Report No. 26: 1-39.
- Feely, J.M. 1958a. List of birds recorded in the area of the St Lucia Lake (checklist). Natal Parks Board, Pietermaritzburg, Unpublished Report: 8 pp.
- Feely, J.M. 1958b. The bird breeding colonies of Lake St Lucia, Zululand; July 1957 November 1958. Natal Parks Board, Pietermaritzburg, Unpublished Report: 6 pp.

- Feely, J.M. 1962. Observations on the breeding of the white pelican, *Pelecanus onocrotalus*, at Lake St Lucia, Zululand, during 1957 and 1958. Lammergeyer 2: 10-20.
- Fielding, P.J. 1989. St Lucia prawns: Biology and management of prawn stocks at St Lucia and Richards Bay. Unpublished Report: 25 pp.
- Fielding, P.J. 2007. Management Plan for the artisanal harvesting of fish using traditional fish traps in the Kosi Lake system in KwaZulu-Natal. Prepared by Ezemvelo KZN Wildlife & Fielding, P.J. for the Department of Environmental Affairs and Forestry, Marine and Coastal Management, Cape Town. Unpublished Report: 25 pp.
- Fielding, P.J., Damstra, K.StJ. & Branch, G.M. 1988. Benthic diatom biomass, production and sediment chlorophyll in Langebaan lagoon, South Africa. Estuarine, Coastal and Shelf Science 27: 413-426.
- Fielding, P.J., Forbes, A.T. & Demetriades, N.T. 1991. Chlorophyll concentrations and suspended particulate loads in St Lucia, a turbid estuary on the east coast of South Africa. South African Journal of Marine Science 11: 491-498.
- Fielding, P.J., Forbes, A.T., Mander, J., Taylor, R.H. & Demetriades, N.T. 1990. Prawns, salinities and lake levels in St Lucia, northern Natal. South African Journal of Science 86: 252-255.
- Fijen, A.P.M. 1995a. Wilderness lakes catchment, Touw and Duiwe rivers, water management strategy. Volume 2: water resources. Department of Water Affairs and Forestry, Pretoria: 57 pp.
- Fijen, A.P.M. 1995b. Wilderness lakes catchment, Touw and Duiwe rivers, water management strategy. Volume 3: water quality. Department of Water Affairs and Forestry, Pretoria: 52 pp.
- Fijen, A.P.M. 1995c. Swartvlei Lake catchment, Diep, Klein-Wolwe, Hoëkraal and Karatara rivers, water management strategy. Volume 2: water resources. Department of Water Affairs and Forestry, Pretoria: 47 pp.
- Fijen, A.P.M. 1995d. Swartvlei Lake catchment, Diep, Klein-Wolwe, Hoëkraal and Karatara rivers, water management strategy. Volume 3: water quality. Department of Water Affairs and Forestry, Pretoria: 51 pp.
- Fijen, A.P.M. & Kapp, J.F. 1995a. Wilderness, Swartvlei and Groenvlei lakes catchment, water management strategy. Introduction and orientation. Department of Water Affairs and Forestry, Pretoria: 16 pp.
- Fijen, A.P.M. & Kapp, J.F. 1995b. Wilderness lakes catchment, Touw and Duiwe rivers, water management strategy. Volume 1: present situation. Department of Water Affairs and Forestry, Pretoria: 116 pp.
- Fijen, A.P.M. & Kapp, J.F. 1995c. Swartvlei Lake catchment, Diep, Klein-Wolwe, Hoëkraal and Karatara rivers, water management strategy. Volume 1: present situation. Department of Water Affairs and Forestry, Pretoria: 115 pp.
- Fijen, A.P.M. & Kapp, J.F. 1995d. Wilderness, Swartvlei and Groenvlei lakes catchment, water management strategy. Proposed water management strategy, objectives and goals. Department of Water Affairs and Forestry, Pretoria: 40 pp.
- Fijen, A.P.M. & van Zyl, F. 1995a. Wilderness lakes catchment, Touw and Duiwe rivers, water management strategy. Data report. Department of Water Affairs and Forestry, Pretoria.
- Fijen, A.P.M. & van Zyl, F. 1995b. Swartvlei Lake catchment, Diep, Klein-Wolwe, Hoëkraal and Karatara rivers, water management strategy. Data report. Department of Water Affairs and Forestry, Pretoria.
- Flemming, B.W. 1977a. Distribution of recent sediments in Saldanha Bay and Langebaan Lagoon. Transactions of the Royal Society of South Africa 42(3-4): 317-340.
- Flemming, B.W. 1977b. Langebaan lagoon: a mixed carbonate-siliciclastic tidal environment in a semi-arid climate. Sedimentary Geology 18(1-3): 61–95.

- Forbes, A.T. 1973. An unusual abbreviated larval life in the estuarine burrowing prawn *Callianassa kraussi* (Crustacea: Decapoda: Thalassinidea) Marine Biology 22: 361-365.
- Forbes, A.T. 1974. Osmotic and ionic regulation in *Callianassa kraussi* Stebbing (Crustacea: Decapoda: Thalassinidea). Journal of Experimental Marine Biology and Ecology 16:301-311.
- Forbes, A.T. 1977. Breeding and growth of the burrowing prawn *Callianassa kraussi* Stebbing (Crustacea: Decapoda: Thalassinidea). Zoologica Africana 12: 149-161.
- Forbes, A.T. 1978. Maintenance of the non-breeding population of the estuarine prawn *Callianassa kraussi* (Crustacea: Anomura: Thalassinidea) Zoologica Africana 13: 33-40.
- Forbes, A.T. 1979a. Distribution and status of the burrowing sandprawn in the Kosi lakes system. Lammergeyer 27: 41-45.
- Forbes, A.T. 1982a. Recruitment of post-larval penaeid prawns to the St Lucia system. In: Bowmaker, A.P., van der Zee, D. & Ridder, J.H. (eds), Marine Research in Natal. South African National Scientific Programmes Report No. 139: 87.
- Forbes, A.T. 1982b. Benthic studies: Part 1: Results of grab sampling. In: Taylor, R.H. (ed.), St Lucia Research Review, pp.108-111. Natal Parks Board, Pietermaritzburg.
- Forbes, A.T. 1982c. Benthic studies: Part 2: Macro-benthos. In: Taylor, R.H. (ed.), St Lucia Research Review, pp. 112-124. Natal Parks Board, Pietermaritzburg.
- Forbes, A.T. 1982d. The role of detritus and micro-organisms in the St Lucia system. In: Taylor, R.H. (ed.), St Lucia Research Review, pp. 57-59. Natal Parks Board, Pietermaritzburg.
- Forbes, A.T. 1989. Mysid shrimps (Crustacea: Mysidacea) in the St Lucia Narrows before and after Cyclone Demoina. Lammergeyer 40: 21-29.
- Forbes, A.T. & Allanson, B.R. 1970. Ecology of the Sundays Estuary. 1. Water chemistry. Hydrobiologia 36: 479-488.
- Forbes, A.T. & Benfield, M.C. 1985. Aspects of the penaeid prawn fisheries in Natal. South African Journal of Science 81: 430-431.
- Forbes, A.T. & Benfield, M.C. 1986a. Penaeid prawns in the St Lucia Lake system: post larval recruitment and the bait fishery. South African Journal of Zoology 21: 224-228.
- Forbes, A.T. & Benfield, M.C. 1986b. Tidal behaviour of post-larval penaeid prawns (Crustacea: Decapoda: Penaeidae) in a southeast African estuary. Journal of Experimental Marine Biology and Ecology 102: 23-34.
- Forbes, A.T., Breen, C.M., Goodman, P.S. & Taylor, R.H. 1987. The Lake St Lucia research programme. Natal Parks Board, Pietermaritzburg, St Lucia Research Series No. 1: 1-33.
- Forbes, A.T. & Cyrus, D.P. 1991. Recruitment and origin of penaeid prawn postlarvae in two south-east African estuaries. Estuarine, Coastal and Shelf Science 33: 281-289.
- Forbes, A.T. & Cyrus, D.P. 1992. Impact of a major cyclone on a southeast African estuarine lake system. Netherlands Journal of Sea Research 30: 265-272.
- Forbes, A.T. & Cyrus, D.P. 1993. Biological effects of salinity gradient reversals in a southeast African estuarine lake. Netherlands Journal of Aquatic Ecology 27: 265-272.
- Forbes, A.T., Demetriades, N.T., Benzie, J.A.H. & Ballment, E. 1999. Allozyme frequencies indicate little geographic variation stocks of giant tiger prawn *Penaeus monodon* in the south-west Indian Ocean. South African Journal of Marine Science 21: 271-277.

- Forbes, A.T., Demetriades, N.T. & Cyrus, D.P. 1996. Biological significance of harbours as coastal environments in KwaZulu-Natal, South Africa. Aquatic Conservation: Marine and Freshwater Ecosystems 6:331-341.
- Forbes, A.T. & Hay, D.G. 1988. Effects of a major cyclone on the abundance and larval recruitment of the portunid crab *Scylla serrata* (Forskal) in the St Lucia Estuary, Natal, South Africa. South African Journal of Marine Science 7: 219-225.
- Forbes, A.T. & Hill, B.J. 1969. The physiological ability of a marine crab *Hymenosoma orbiculare* Desm., to live in a subtropical freshwater lake. Transactions of the Royal Society of Southern Africa 38: 271-283.
- Forbes, A.T., Niedinger, S. & Demetriades, N. 1994. Recruitment and utilisation of nursery grounds by penaeid prawn postlarvae in Natal, South Africa. In: Dyer, K.R. & Orth, R.J. (eds), Changes in Fluxes in Estuaries: Implications from Science to Management, pp. 379-384. Olsen & Olsen, Fredensborg, Denmark.
- Forbes, V.R. 1998. Recreational and resource utilization of Eastern Cape estuaries and development towards a management strategy. MSc thesis, University of Port Elizabeth, Port Elizabeth.
- Forrest, G.W. 1969a. Some bird notes from St Lucia. Lammergeyer 3: 89-91.
- Forrest, G.W. 1969b. The dying lake. Natal Wildlife 10(4): 16-19.
- Fourie, H.O. 1976. Metals in organisms from Saldanha Bay and Langebaan Lagoon prior to industrialization. South African Journal of Science 72(4):110-113.
- Fowles, B.K. & Archibald, C.G. 1987. Zooplankton and estuarine (benthic) fauna in Lake Mzingazi, a freshwater coastal lake of Natal. Journal of the Limnological Society of Southern Africa. 13: 66-74.
- Franceschini, G.F., McMillan, I.K. & Compton, J.S. 2005. Foraminifera of Langebaan Lagoon salt marsh and their application to the interpretation of late Pleistocene depositional environments at Monwabisi, False Bay coast, South Africa. South African Journal of Geology 108(2): 285-296.
- Fromme, G.A.W. 1985a. The dynamics of the mouth channel at Verlorenvlei (Western Cape). CSIR Report T/SEA 8516.
- Fromme, G.A.W. 1985b. The dynamics of Hout Bay estuary and beach. CSIR Research Report T/SEA 8508.
- Fromme, G.A.W. 1985c. The hydrology of the Bot River estuary. Transactions of the Royal Society of South Africa 45: 305-316.
- Fromme, G.A.W. 1985d. The dynamics of the Piesang estuary. CSIR Report T/SEA 8517.
- Fromme, G.A.W. 1985e. The dynamics of the Keurbooms-Bitou estuary. CSIR Report T/SEA 8511.
- Fromme, G.A.W. 1986a. Botriviervlei-Kleinmond surveys. CSIR Research Report T/SEA 8604.
- Fromme, G.A.W. 1986b. Dynamics of the Boknes, Boesmans, Kariega and Kasuka estuaries. CSIR Report T/SEA 8616.
- Fromme, G.A.W. 1988. Dynamics of the Swartkops estuary. CSIR Report EMA/T 8804.
- Fromme, G.A.W. 1989. The dynamics of the Duiwenhoks and Kafferkuils estuaries. CSIR Report EMA/T 8901.
- Fromme, G.A.W. & Badenhorst, P. 1987. The dynamics of the estuaries in St Francis Bay (Kromme, Seekoei and Kabeljous). CSIR Report T/SEA 8707: 39 pp.
- Froneman, P.W. 2000. Preliminary study of the food web structure of two contrasting estuaries along the Eastern Cape coast. African Journal of Aquatic Science 25: 13-22.
- Froneman, P.W. 2001a. Seasonal changes in zooplankton biomass and grazing in a temperate estuary, South Africa. Estuarine, Coastal and Shelf Science 52: 543-553.

- Froneman, P.W. 2001b. Feeding ecology of the mysid, *Mesopodopsis wooldridgei*, in a temperate estuary along the eastern seaboard of South Africa. Journal of Plankton Research 23: 999-1008.
- Froneman, P.W. 2001c. Stable isotope (δ^{13} C) composition of the food web of the temperate Kariega estuary (Eastern Cape). African Journal of Aquatic Science 26(1): 49-56.
- Froneman, P.W. 2002a. Food web structure in three contrasting estuaries using stable carbon isotope (δ^{13} C) analysis. African Journal of Aquatic Science 27(2): 107-115.
- Froneman, P.W. 2002b. Seasonal changes in selected physico-chemical and biological variables in the temporarily open/closed Kasouga estuary, Eastern Cape, South Africa. African Journal of Aquatic Science 27(2): 117-123.
- Froneman, P.W. 2002c. Response of the biology to three different hydrological phases in the temporarily open/closed Kasouga estuary. Estuarine, Coastal and Shelf Science 55: 535-546.
- Froneman, P.W. 2002d. Trophic cascading in an oligotrophic temperate estuary, South Africa. Journal of Plankton Research 24: 809-816.
- Froneman, P.W. 2004a. Food web dynamics in a temperate temporarily open/closed estuary (South Africa). Estuarine, Coastal and Shelf Science 59: 87-95.
- Froneman, P.W. 2004b. Zooplankton community structure and biomass in a southern African temporarily open/closed estuary. Estuarine, Coastal and Shelf Science 60: 125-132.
- Froneman, P.W. 2004c. In situ grazing rates of the copepods, *Pseudodiaptomus hessei* and *Acartia longipatella*, in a temperate temporarily open/closed Eastern Cape estuary. South African Journal of Science 100: 577-583.
- Froneman, P.W. 2006a. Population demographics of *Palaemon peringueyi* (Macpherson 1990) (Decapoda: Palaemonidae) in a small intermittently open Eastern Cape estuary. African Journal of Aquatic Science 31(2): 197-203.
- Froneman, P.W. 2006b. The importance of phytoplankton size in mediating trophic interactions in a temperate southern African estuary. Estuarine, Coastal and Shelf Science 70: 693-700.
- Froneman, P.W., Blake, J. & Hulley, P. 2011. Aspects of the biology and population dynamics of piscivorous birds in the intermittently open Riet River estuary, Eastern Cape, South Africa. African Journal of Aquatic Science 36(1): 101-107.
- Froneman, P.W. & McQuaid, C.D. 1997. Preliminary investigation of the ecological role of microzooplankton in the Kariega Estuary, South Africa. Estuarine, Coastal and Shelf Science 45: 689-695.
- Froneman, P.W. & Vorwerk, P. 2003. Predation impacts of juvenile *Gilchristella aestuaria* (Clupeidae) and *Atherina breviceps* (Atherinidae) on the zooplankton in the temperate Kariega estuary, South Africa. African Journal of Aquatic Science 28(1): 35-41.
- Fuggle, R.F. 1977. A review of a symposium on research in the natural sciences at Saldanha Bay and Langebaan Lagoon. Transactions of the Royal Society of South Africa 42(3-4): 211-214.
- Gaigher, C.M. 1984. The effects of bridge building on the bloodworm population in the Uilkraal River estuary. The Naturalist 28(1): 16-18.
- Gaigher, C.M. 1985. Wetlands. Cape Department of Nature and Environmental Conservation, Cape Conservation Series 6: 24 pp.
- Gaigher, I.G. & Thorne, S.C. 1979. The relative densities and length compositions of fish in the Sandvlei estuarine lake, Muizenberg, Western Cape. Cape Department of Nature & Environmental Conservation Report: 1-27.

- Gaillard, T.R.M.G. & Huizinga, P. 1988. Hydrodynamic model study of the Kariega and Great Fish estuaries. CSIR Report EMA/T 8801: 1-46.
- Gama, P.T. 2008. Phytoplankton chlorophyll *a* concentration and community structure in two temporarily open/closed estuaries in the Eastern Cape, South Africa. PhD thesis, Nelson Mandela Metro University, Port Elizabeth.
- Gama, P.T., Adams, J.B., Schael, D.M. & Skinner, T. 2005. Phytoplankton chlorophyll *a* concentration and community structure of two temporarily open/closed estuaries. WRC Report No. 1255/1/05: 91 pp.
- Garcia Rodriguez, F.D. 1994. The determination and distribution of microbenthic chlorophyll-[alpha] in selected South Cape estuaries. MSc thesis, University of Port Elizabeth, Port Elizabeth.
- Garden, S. 2008. Wetland geomorphology and floodplain dynamics on the hydrologically variable Mfolozi River, KwaZulu-Natal, South Africa. Unpublished PhD thesis, School of Environmental Science, University of KwaZulu-Natal, Durban, South Africa.
- Garden, S.E. & Garland, G.G. 2005. Spit development in the Mdloti River estuary, KwaZulu-Natal. South African Journal of Geology 108(2): 257-270.
- Gardner, B.D. & Archibald, C.G.M. 1992. Catchment development impacts on river and estuarine systems. Natal Town and Regional Planning Report Vol. 78.
- Gardner, B.D., Connell, A.D., Eagle, G.A., Moldan, A.G. & Watling, R.J. 1985. South African marine pollution survey report 1979-1982. S.A. National Scientific Programmes Report No. 115: 81 pp.
- Gardner, B.D., Eagle, G.A., Oliff, W.D., Connell, A.D., Moldan, A.G.S., Watling, R.J. & Orren, M.J. 1983. South African marine pollution survey report 1976-1979. South African National Scientific Programmes Report No. 73.
- Garland, G., Moleko, L. 2000. Geomorphological impacts of Inanda Dam on the Mgeni Estuary, north of Durban, South Africa. Bulletin of Engineering Geology and Environment 59(2): 119-26.
- Garland, I. 1944. Skimmers again nesting and other birds observed at Lake St Lucia. Ostrich (March Issue): 75-76
- Garratt, P.A. 1993. Spawning of riverbream, *Acanthopagrus berda*, in Kosi estuary. South African Journal of Zoology 28: 26-31.
- Geldenhuys, N.D. 1979. Guidelines for the future utilization of Knysna estuary. Department of Environmental Planning and Energy, Pretoria, Unpublished report: 11 pp.
- Genade, A.B. & Hirst, A.L. 1986. 'n Perdjie van 'n ander kleur. Custos 15(9): 34-36.
- Gerber, H. 1992. Population structure, growth, mortality and feeding ecology of two species of the family Gobiidae (Pisces) and two species of the family Clinidae (Pisces) in the Bushmans Estuary, Eastern Cape. MSc thesis, University of Port Elizabeth, Port Elizabeth.
- Gess, R. 1995. Unlocking Grahamstown's past an upper Devonian estuary. The Naturalist 39(1): 20-25.
- Giffen, M.H. 1963. Contributions to the diatom Flora of South Africa. I. Diatoms of the estuaries of the eastern Cape Province. Hydrobiologia 21: 201-265.
- Giffen, M. H. 2009. An account of the littoral diatoms from Langebaan, Saldanha Bay, Cape Province, South Africa. Botanica Marina 18(2): 71–96.
- Gilchrist, J.D.F. 1918. Report on nettings in the Zwartkops River. Union of South Africa Marine Biological Report 4: 56-72.
- Glen, R.P. 1980. The nanoplankton of the Swartkops estuary, Port Elizabeth. MSc thesis, University of the Witwatersrand, Johannesburg.

- Glennie, L.J. 2001. An environmental history of the Mgeni River estuary: A study of human and natural impacts over time. MA thesis, University of KwaZulu-Natal, Durban.
- Goeck, B.C. 2005. A comparative study of benthic nutrient fluxes in the intertidal sediments of estuarine ecosystems. PhD thesis, Nelson Mandela Metropolitan University, Port Elizabeth.
- Gordon, N. 2006. Epiphytes of the St Lucia estuary and their response to water level and salinity changes. MSc thesis, Nelson Mandela Metropolitan University, Port Elizabeth.
- Gordon, N., Adams, J.B. & Bate, G.C. 2008. Epiphytes of the St Lucia Estuary and their response to water level and salinity changes during a severe drought. Aquatic Botany 88: 66-76.
- Gordon, N, F Garcia-Rodriguez and JB Adams. 2012. Paleolimnology of a coastal lake on the Southern Cape coast of South Africa: Sediment geochemistry and diatom distribution. Journal African Earth Sciences 75: 14-24.
- Görgens, A.H.M. & Hughes, D.A. 1982. An analysis of medium and long duration extreme rainfalls in the southern Cape coastal lakes region for the purposes of flood hydrograph generation. Water SA 8: 16-22.
- Govender N., Smit, A.J. & Perissinotto, R. 2011. Trophic functioning of the St Lucia estuarine lake during a drought phase assessed using stable isotopes. Estuarine, Coastal and Shelf Science 93: 87-97.
- Graham, M.A. 1994. Association of juveniles of four fish species with sandbanks in Durban Bay, KwaZulu-Natal. MSc thesis, University of Natal, Durban. 91 pp.
- Grange, N. 1992. The influence of contrasting freshwater inflows on the feeding ecology and food resources of zooplankton in two eastern Cape estuaries, South Africa. PhD thesis, Rhodes University, Grahamstown.
- Grange, N. & Allanson, B.R. 1994. The Knysna Basin Project. Report to Southern African Nature Foundation, Stellenbosch: 49 pp.
- Grange, N. & Allanson, B.R. 1995. The influence of freshwater inflow on the nature, amount and distribution of seston in estuaries of the Eastern Cape, South Africa. Estuarine, Coastal and Shelf Science 40: 403-420.
- Grange, N. & Cretchley, R. 1995. A preliminary investigation of the reproductive behaviour of the Knysna seahorse, *Hippocampus capensis* Boulenger, 1900. Southern African Journal of Aquatic Sciences 21: 103-104.
- Grange, N., Scott, P.J. & O'Keeffe, J.H. 1992. Water quality monitoring of the Kowie River estuary at Port Alfred A report to the Municipality of Port Alfred. Institute for Water Research, Rhodes University, Grahamstown.
- Grange, N., Whitfield, A.K., de Villiers, C.J. & Allanson, B.R. 2000. The response of two South African east coast estuaries to altered river flow regimes. Aquatic Conservation: Marine and Freshwater Ecosystems 10: 155-177.
- Grant, W.L. 2007. Community structure and feeding ecology of the ichthyofauna of the Mngazana and Mngazi estuaries, Port St Johns, South Africa. MSc thesis, Nelson Mandela Metropolitan University, Port Elizabeth.
- Gray, R.R.W. 2001. Water flow structure, sedimentary dynamics and bedform movement within the Lower Kowie Estuary. MSc thesis, University of Port Elizabeth, Port Elizabeth.
- Griffiths, M.H. 1996. Life history of the dusky kob *Argyrosomus japonicus* (Sciaenidae) off the east coast of South Africa. South African Journal of Marine Science 17: 135-154.
- Griffiths, M.H. & Hecht, T. 1995. Age and growth of dusky kob *Argyrosomus japonicus* (Sciaenidae) based on otoliths. South African Journal of Marine Science 16: 119-128.
- Grindley, J.R. 1959. Birds of the Orange River estuary. Ostrich 30: 127-129.

- Grindley, J.R. 1964. Effect of low-salinity water on the vertical migration of estuarine plankton. Nature, London 203: 781-782.
- Grindley, J.R. 1965. Studies in the plankton of estuaries with supplementary papers in marine biology. PhD thesis, University of Cape Town, Rondebosch.
- Grindley, J.R. 1972. The vertical migration behaviour of estuarine plankton. Zoologica Africana 7: 13-20.
- Grindley, J.R. 1973. Estuaries of the Garden route threatened by proposed highway. The Naturalist 50: 9-12.
- Grindley, J.R. 1974. Estuaries: an endangered habitat. African Wildlife 28(1): 23-26.
- Grindley, J.R. 1976. Zooplankton of St Lucia. In: Heydorn, A.E.F. (ed.), Proceedings of the St Lucia Scientific Advisory Council Workshop Meeting Charters Creek 15-17 February 1976. Paper 12: 7 pp. Natal Parks, Game and Fish Preservation Board, Pietermaritzburg.
- Grindley, J.R. 1976. Report on ecology of Knysna estuary and proposed Braamekraal Marina. School for Environmental Studies, University of Cape Town, Unpublished report: 123 pp.
- Grindley, J.R. 1977. The zooplankton of Langebaan lagoon and Saldanha Bay. Transactions of the Royal Society of South Africa 42: 341-370.
- Grindley, J.R. 1980. Conservation of the habitats of estuarine invertebrates. In: Walker, C. (ed.), Proceedings of an International Symposium on Habitats and their Influence on Wildlife, pp. 35-43. Endangered Wildlife Trust
- Grindley, J.R. 1981. Estuarine plankton. In: Day, J.H. (ed.), Estuarine Ecology with Particular Reference to Southern Africa, pp. 117-146. A.A. Balkema, Cape Town.
- Grindley, J.R. 1982. Report No. 16: Eerste (CSW 6). In: Heydorn, A.E.F. & Grindley, J.R. (eds), Estuaries of the Cape. Part II. Synopses of Available Information on Individual Systems. CSIR Research Report No. 415: 51 pp.
- Grindley, J.R. 1982. The role of zooplankton in the St Lucia estuary system. In: Taylor, R.H. (ed.), St Lucia Research Review, pp. 88-107. Natal Parks Board, Pietermaritzburg.
- Grindley, J.R. 1985. Report No. 30: Knysna (CMS 13). In: Heydorn, A.E.F. & Grindley, J.R. (eds), Estuaries of the Cape. Part II. Synopses of Available Information on Individual Systems. CSIR Research Report No. 429: 82 pp.
- Grindley, J.R. 1986. An assessment of the ecological consequences of the proposed road adjoining Knysna lagoon. Environmental Evaluation Unit, University of Cape Town, Report No. 4/86/77.
- Grindley, J.R. & Cooper, K.H. 1979. Proposals for the establishment of estuarine reserves for South Africa. Unpublished report, Wildlife Society of South Africa, Durban.
- Grindley, J.R. & Dudley, S. 1988. Report No. 28: Rietvlei (CW 24) and Diep (CW 25). In: Heydorn, A.E.F. & Morant, P.D. (eds), Estuaries of the Cape. Part II. Synopses of Available Information on Individual Systems. CSIR Research Report No. 427: 90 pp.
- Grindley, J. & Eagle, G.A. 1978. Environmental effects of the discharge of sewage effluent into Knysna estuary. University of Cape Town, School of Environmental Studies. Unpublished report: 62 pp.
- Grindley, J.R. & Heydorn, A.E.F. 1970. Red water and associated phenomena in St Lucia. South African Journal of Science 67: 210-213.
- Grindley, J.R. & Heydorn, A.E.F. 1979. Mans impact on estuarine environments. South African Journal of Science 75: 554-560.
- Grindley, J.R. & Snow, C.S. 1983. Environmental effects of the discharge of sewage effluent into Knysna lagoon. School of Environmental Studies, University of Cape Town, Rondebosch, Unpublished report: 55 pp.

- Grindley, J.R. & von Schirnding, Y. 1983. Features of some sandy estuary systems. In: McLachlan, A. & Erasmus, T. (eds), Sandy beaches as ecosystems, pp. 747-748. W. Junk, The Hague.
- Grindley, J.R. & Wooldridge, T. 1974. The plankton of Richards Bay. Hydrobiological Bulletin 8: 201-212.
- Grindley, S.A. 1988. Report No. 29: Hout Bay (CW 27). In: Heydorn, A.E.F. & Morant, P.D. (eds), Estuaries of the Cape. Part II. Synopses of Available Information on Individual Systems. CSIR Research Report No. 428: 76 pp.
- Grobbler, N.G. 1987. Sedimentary environments of Mdloti, uMgababa and Lovu lagoons, Natal, South Africa. MSc thesis, University of Natal, Durban.
- Grobbler, N.G., Mason, T.R. & Cooper, J.A.G. 1987. Sedimentology of Mtati lagoon. University of Natal, Durban, S.E.A.L. Report 3: 1-43.
- Grobbler, N.G., Mason, T.R. & Cooper, J.A.G. 1988. uMgababa lagoon: pre- and post-flood sedimentology. University of Natal, Durban, S.E.A.L. Report 5: 1-48.
- Grobler, N.J., Christison, K.W., Olivier, P.A.S. & van As, J.G. 2003. Observations on the development of *Udonella caligorum* Johnston, 1835 (Mongenea: Polyonchoinea) on a parasitic copepod species of *Caligulus* (Copepoda: Caligidae), collected from Lake St Lucia, South Africa. African Zoology 38(2): 393-396.
- Grobler, N.J. & Cyrus, D.P. 2003. Tissue-burrowing copepod parasites of *Hilsa kelee*. Journal of the South African Veterinary Association 74(3): 98.
- Grobler, N.J., van As, N.J. & Cyrus, D.P. 2003. *Caligus* parasites collected from marine and estuarine fish in KwaZulu-Natal, South Africa. Journal of the South African Veterinary Association 74(3): 89.
- Guastella, L.A-M. 1994. A quantitative assessment of recreational angling in Durban harbour, South Africa. South African Journal of Marine Science 14: 187-203.
- Guillet, A. & Furness, R.W. 1985. Energy requirements of a great white pelican (*Pelecanus onocrotalus*) population and its impact on fish stocks. Journal of Zoology, London 205: 573-583.
- Gundry, J.M. 1985. Salt resistance in pre- and post-abscised propagules of *Bruguiera gymnorrhiza*. MSc thesis, University of Natal, Durban.
- Gyedu-Ababio, T.K. 2002. Ecotoxicological studies on the meiofauna of two estuarine ecosystems in the Eastern Cape, South Africa. PhD thesis, University of Port Elizabeth, Port Elizabeth.
- Gyedu-Ababio, T.K. 2011. Pollution status of two river estuaries in the Eastern Cape, South Africa, based on benthic meiofauna analyses. Journal of Water Resource and Protection 3: 473-486.
- Gyedu-Ababio, T.K. & Baird, D. 2006. Response of meiofauna and nematode communities to increased levels of contaminants in a laboratory microcosm experiment. Ecotoxicology and Environmental Safety 63(3): 443-450.
- Gyedu-Ababio, T.K., Furstenberg, J.P., Baird, D. & Vanreusel, A. 1999. Nematodes as indicators of pollution: a case study from the Swartkops River system, South Africa. Hydrobiologia 397: 155-169.
- Haigh, E.H. & Whitfield, A.K. 1993. Larval development of *Gilchristella aestuaria* (Gilchrist, 1914)(Pisces: Clupeidae) from southern Africa. South African Journal of Zoology 28: 168-172.
- Hall, C.M. 1985. Some aspects of the ecological structure of a segmented barrier lagoon system with particular reference to the distribution of fishes. MSc thesis, Rhodes University, Grahamstown.
- Hall, C.M., Whitfield, A.K. & Allanson, B.R. 1987. Recruitment, diversity and the influence of constrictions on the distribution of fishes in the Wilderness lakes system, South Africa. South African Journal of Zoology 22: 163-169.

- Hamman, K.C.D. & Gaigher, C.M. 1979. Freshwater and estuarine fish of the Cape Province. Cape Department of Nature and Environmental Conservation, Unpublished report: 15 pp.
- Hamman, K.C.D., Heard, H.E. & Thorne, S.C. 1977. Fish population structures in Seekoevlei Cape Peninsula as determined by seine and gill nets. C.P.A. Nature and Environmental Conservation. Research Report-Freshwaters: 6-23.
- Hanekom, N.M. 1980. A study of two thalassinid prawns in the non-*Spartina* regions of the Swartkops estuary. PhD thesis, University of Port Elizabeth, Port Elizabeth.
- Hanekom, N. 1982. An ecological study of the *Zostera* beds in the Kromme estuary. University of Port Elizabeth, Zoology Department Report No. 18: 1-163.
- Hanekom, N. 1986. Growth and somatic production estimates of *Dosinia hepatica* (Lamark)(Mollusca: Bivalvia) in the Swartkops estuary, South Africa. South African Journal of Zoology 21: 325-330.
- Hanekom, N. 1989. A note on the effects of a flood of medium intensity on macrobenthos of soft substrata in the Swartkops estuary, South Africa. South African Journal of Marine Science 8: 349-355.
- Hanekom, N. & Baird, D. 1984. Fish community structures in *Zostera* and non-*Zostera* regions of the Kromme estuary, St Francis Bay. South African Journal of Zoology 19: 295-301.
- Hanekom, N.M. & Baird, D. 1987. Oxygen consumption of *Callianassa kraussi* Stebbing (Thalassinidae, Decapoda, Crustacea) in relation to various environmental conditions. South African Journal of Zoology 22: 183-189.
- Hanekom, N. & Baird, D. 1988. Distribution and variations in seasonal biomass of eelgrass *Zostera capensis* in the Kromme estuary, St Francis Bay, South Africa. South African Journal of Marine Science 7: 51-59.
- Hanekom, N. & Baird, D. 1992. Growth, production and consumption of the thalassinid prawn *Upogebia africana* (Ortmann) in the Swartkops estuary. South African Journal of Zoology 27: 130-139.
- Hanekom, N., Baird, D. & Erasmus, T. 1988. A quantitative study to assess standing biomasses of macrobenthos in soft substrata of the Swartkops estuary, South Africa. South African Journal of Marine Science 6: 163-174.
- Hanekom, N. & Erasmus, T. 1988. Variations in size compositions of populations of *Upogebia africana* (Ortmann) (Decapoda:Crustacea) within the Swartkops estuary and possible influencing factors. South African Journal of Zoology 23: 259-265.
- Hanekom, N. & Erasmus, T. 1989. Determinations of the reproductive output of a thalassinid prawn *Upogebia africana* (Ortmann) in the Swartkops estuary. South African Journal of Zoology 24: 244-250.
- Hanekom, N. & Nel, P. 2002. Invasion of sandflats in Langebaan Lagoon, South Africa, by the alien mussel *Mytilus galloprovincialis*: size, composition and decline of the populations. African Zoology 37(2): 197-208.
- Hanekom, N. & Russell, I.A. 1991. The distribution and abundance of *Echinodiscus bisperforatus* (Leske) in the Knysna estuary. National Parks Board, Wilderness. Unpublished report.
- Harding, W.R. 1990a. Bathymetry and sediment volume of Zeekoevlei. Zeekoevlei Working Group of the Inland Waters Management Team, Scientific Services Branch, Cape Town City Council. Unpublished Report: 7 pp.
- Harding, W.R. 1990b. Composition of sediments in Zeekoevlei. Cape Town City Council, Unpublished Report CB6/V2.2.2: 4 pp.
- Harding, W.R. 1990c. Interim report on primary production in Zeekoevlei. Zeekoevlei Working Group of the Inland Waters Management Team. Scientific Services Branch, Cape Town City Council, Unpublished Report: 6 pp.

- Harding, W.R. 1990d. Seepage into Zeekoevlei from the Cape Flats tertiary treatment ponds (August 1990). Cape Town City Council, Unpublished Report CB6/V2.2.2: 4 pp.
- Harding, W.R. 1992a. Zeekoevlei-water chemistry and phytoplankton periodicity. Water SA 18(4): 237-246.
- Harding, W.R. 1993. Fecal coliform densities and water quality criteria in three coastal recreational lakes in the SW Cape, South Africa. Water SA 19(3): 235-246.
- Harding, W.R. 1994. Water quality trends and the influence of salinity in a highly regulated estuary near Cape Town, South Africa. South African Journal of Science 90: 240-246.
- Harding, W.R. 1997. Phytoplankton primary production in a shallow, well- mixed, hypertrophic South African lake. Hydrobiologia 344(1-3): 87-102.
- Harding, W.R. & Quick, A.J.R. 1992. Management options for shallow hypertrophic lakes, with particular reference to Zeekoevlei, Cape Town. South African Journal of Aquatic Science 18(1-2): 3-19.
- Harding, W.R. & Wright, S. 1999. Initial findings regarding changes in phyto- and zooplankton composition and abundance following the temporary drawdown and refilling of a shallow, hypertrophic South African coastal lake. Lake and Reservoir Management 15(1): 47-53.
- Harebottle, D.M. & Underhill, L.G. 2006. The Artic connection: monitoring coastal waders in South Africa a case study. In: Boere, G.C., Galbraith, C.A. & Stroud, D.A. (eds), Waterbirds Around the World, pp. 138-139. The Stationery Office, Edinburgh, UK.
- Harman, M.A.J., Blaber, S.J.M. & Cyrus, D.P. 1982. The biology and taxonomic status of an estuarine population of *Pranesus pinguis* (Lacepede) (Teleostei: Atherinidae) in south east Africa. South African Journal of Zoology 17: 15-23.
- Harris, J.M., Seiderer, L.J. & Lucas, M.I. 1991. Gut microflora of two saltmarsh detritivore thalassinid prawns *Upogebia africana* and *Callianassa kraussi*. Microbial Ecology 21: 277-296.
- Harris, S.A. 1991. Bioenergetics and growth of white steenbras, *Lithognathus lithognathus*, under culture conditions. MSc thesis, University of Cape Town, Cape Town.
- Harris, S.A. 1996. Larval fish assemblages of selected estuarine and coastal systems in KwaZulu-Natal, South Africa. PhD thesis, University of Zululand, KwaDlangezwa.
- Harris, S.A., Bennett, B.A. & Branch, G.M. 1988. An assessment of the role of the sand shark *Rhinobatos annulatus* as a predator in Langebaan lagoon. South African Journal of Marine Science 7: 153-160.
- Harris, S.A. & Cyrus, D.P. 1994. Utilization of the St Lucia estuary by larval fish. In: Fourth Indo-Pacific Fish Conference Proceedings, Faculty of Fisheries, Kasetart University, Thailand, pp. 410-425.
- Harris, S.A. & Cyrus, D.P. 1995. Occurrence of fish larvae in the St Lucia Estuary, KwaZulu-Natal, South Africa. South Africa Journal of Marine Science 16: 333-350.
- Harris, S.A. & Cyrus, D.P. 1996. Larval and juvenile fishes in the surf zone adjacent to the St Lucia Estuary mouth, KwaZulu-Natal, South Africa. Marine and Freshwater Research 47: 465-482.
- Harris, S.A. & Cyrus, D.P. 1997. Composition, abundance and seasonality of larval fish in Richards Bay harbour, KwaZulu-Natal, South Africa. Southern African Journal of Aquatic Sciences 23: 56-78.
- Harris, S.A. & Cyrus, D.P. 1999. Composition, abundance and seasonality of fish larvae in the mouth of Durban Harbour, KwaZulu-Natal, South Africa. South African Journal of Marine Science 21: 19-39.
- Harris, S.A. & Cyrus, D.P. 2000. Comparison of larval fish assemblages in three large estuarine systems, KwaZulu-Natal, South Africa. Marine Biology 137: 527-541.
- Harris, S.A., Cyrus, D.P. & Forbes, A.T. 1995. The larval fish assemblage at the mouth of the Kosi Estuary, KwaZulu-Natal, South Africa. South African Journal of Marine Science 16: 351-364.

- Harrison, T.D. 1991. A note on the diet and feeding selectivity of juvenile riverbream, *Acanthopagrus berda* (Forskal, 1775), in a subtropical mangrove creek. South African Journal of Zoology 26: 36-42.
- Harrison, T.D. 1993. Ecology of the ichthyofauna in three temporarily open/closed estuaries on the Natal coast MSc thesis, Rhodes University, Grahamstown.
- Harrison, T.D. 1997a. A preliminary survey of coastal river systems on the South African west coast, Orange River Groot Berg, with particular reference to the fish fauna. Transactions of the Royal Society of South Africa 52: 277-321.
- Harrison, T.D. 1997b. A preliminary survey of coastal river systems on the South African west coast, Cape Columbine Cape Point, with particular reference to the fish fauna. Transactions of the Royal Society of South Africa 52: 323-344.
- Harrison, T.D. 1998. A preliminary survey of the coastal river systems of False Bay, south-west coast of South Africa, with particular reference to the fish fauna. Transactions of the Royal Society of South Africa 53: 1-31.
- Harrison, T.D. 1999a. A preliminary survey of the estuaries on the south-west coast of South Africa, Cape Hangklip-Cape Agulhas, with particular reference to the fish fauna. Transactions of the Royal Society of South Africa 54: 257-283.
- Harrison, T.D. 1999b. A preliminary survey of the estuaries on the south coast of South Africa, Cape Agulhas-Cape St Blaize, with particular reference to the fish fauna. Transactions of the Royal Society of South Africa 54: 285-310.
- Harrison, T.D. 2001. Length-weight relationships of fishes from South African estuaries. Journal of Applied Ichthyology 17: 46-48.
- Harrison, T.D. 2002. Preliminary assessment of the biogeography of fishes in South African estuaries. Marine and Freshwater Research 53: 479-490.
- Harrison, T.D. 2003. Biogeography and community structure of fishes in South African estuaries. PhD thesis, Rhodes University, Grahamstown. 193 pp.
- Harrison, T.D. 2004. Physico-chemical characteristics of South African estuaries in relation to the zoogeography of the region. Estuarine, Coastal and Shelf Science 61: 73-87.
- Harrison, T.D. 2005. Ichthyofauna of South African estuaries in relation to the zoogeography of the region. Smithiana Bulletin 6: 1-27.
- Harrison, T.D., Cerff, E. & Ramm, A.E.L. 1986. A low-cost effective trap for use in sampling estuarine and lagoonal fauna. Aquaculture 58: 145-149.
- Harrison, T.D. & Cooper, J.A.G. 1991. Active migration of juvenile grey mullet (Teleostei: Mugilidae) into a small lagoonal system on the Natal coast South African Journal of Science 87: 395-396.
- Harrison, T.D. & Cooper, J.A.G., Ramm, A.E.L. & Singh, R.A. 1994a. Health of South African estuaries, Orange River Buffels (Oos). Technical Report, Catchment and Coastal Environmental Programme, CSIR, Durban.
- Harrison, T.D., Cooper, J.A.G. & Ramm, A.E.L. 2000. State of South African estuaries geomorphology, ichthyofauna, water quality and aesthetics. Department of Environmental Affairs and Tourism, State of the Environment Series Report No. 2: 127 pp.
- Harrison, T.D., Cooper, J.A.G., Ramm, A.E.L. & Singh, R.A. 1994b. Health of South African estuaries, Orange River Buffels (Oos). Executive Report, Catchment and Coastal Environmental Programme, CSIR, Durban.
- Harrison, T.D., Cooper, J.A.G., Ramm, A.E.L. & Singh, R.A. 1995a. Health of South African estuaries, Palmiet Sout. Technical Report, Catchment and Coastal Environmental Programme, CSIR, Durban.

- Harrison, T.D., Cooper, J.A.G., Ramm, A.E.L. & Singh, R.A. 1995b. Health of South African estuaries, Palmiet Sout. Executive Report, Catchment and Coastal Environmental Programme, CSIR, Durban.
- Harrison, T.D., Cooper, J.A.G., Ramm, A.E.L. & Singh, R.A. 1996a. Application of the Estuarine Health Index to South Africa's estuaries, Groot (Wes) Great Fish. Technical Report, Coastal and Catchment Environmental Programme, CSIR, Durban.
- Harrison, T.D., Cooper, J.A.G., Ramm, A.E.L. & Singh, R.A. 1996b. Health of South African estuaries, Groot (Wes) Great Fish. Executive Report, Coastal and Catchment Environmental Programme, CSIR, Durban.
- Harrison, T.D., Cooper, J.A.G., Ramm, A.E.L. & Singh, R.A. 1997a. Application of the Estuarine Health Index to South Africa's estuaries, Old Woman's Great Kei. Technical Report, East Coast Programme, CSIR, Durban.
- Harrison, T.D., Cooper, J.A.G., Ramm, A.E.L. & Singh, R.A. 1997b. Health of South African estuaries, Old Woman's Great Kei. Executive Report, East Coast Programme, CSIR, Durban.
- Harrison, T.D., Cooper, J.A.G., Ramm, A.E.L. & Singh, R.A. 1998a. Application of the Estuarine Health Index to South Africa's estuaries, Transkei. Technical Report, East Coast Programme, CSIR, Durban.
- Harrison, T.D., Cooper, J.A.G., Ramm, A.E.L. & Singh, R.A. 1998b. Health of South African estuaries, Transkei. Executive Report, East Coast Programme, CSIR, Durban.
- Harrison, T.D. & Whitfield, A.K. 1990. Composition, distribution and abundance of ichthyoplankton in the Sundays River estuary. South African Journal of Zoology 25: 161-168.
- Harrison, T.D. & Whitfield, A.K. 1995. Fish community structure in three temporarily open/closed estuaries on the Natal coast Ichthyological Bulletin of the J.L.B. Smith Institute of Ichthyology 64: 1-80.
- Harrison, T.D. & Whitfield, A.K. 2004. A multi-metric fish index to assess the environmental condition of estuaries. Journal of Fish Biology 65: 683-710.
- Harrison, T.D. & Whitfield, A.K. 2006a. Temperature and salinity as primary determinants influencing the biogeography of fishes in South African estuaries. Estuarine Coastal and Shelf Science 66: 335-345.
- Harrison, T.D. & Whitfield, A.K. 2006b. Estuarine typology and the structuring of fish communities in South Africa. Environmental Biology of Fishes 75: 269-293.
- Harrison, T.D. & Whitfield, A.K. 2006c. Application of a multi-metric fish index to assess the environmental condition of South African estuaries. Estuaries and Coasts 29(6B), 1108-1120.
- Harrison, T.D. & Whitfield, A.K. 2008. Geographical and typological changes in fish guilds of South African estuaries. Journal of Fish Biology 73: 2542-2570.
- Harrison, T.D. & Whitfield, A.K. 2012. Fish trophic structure in estuaries, with particular emphasis on estuarine typology and zoogeography. Journal of Fish Biology 81: 2005-2029.
- Hart, R.C. 1981. Population dynamics and demography of an estuarine copepod (*Pseudodiaptomus hessei*) in Lake Sibaya, a subtropical freshwater coastal lake. Journal of the Limnological Society of Southern Africa 7: 13-23.
- Hart, R.C. 1995. South African coastal lakes. In: Cowan, G.I (ed.), Wetlands of South Africa, pp. 103-130. Department of Environmental Affairs and Tourism, Pretoria.
- Hart, R.C. & Allanson, B.R. 1975. Preliminary estimates of production by a calanoid copepod in subtropical Lake Sibaya. Verhandlungen des Internationale Vereinigung für Theoretische und Angewandte Limnologie 19: 1434-1441.
- Hart, R.C. & Allanson, B.R. 1976. The distribution and diel vertical migration of *Pseudodiaptomus hessei* (Mrázek) (Calanoida: Copepoda) in a subtropical lake in southern Africa. Freshwater Biology 6: 183-198.

- Harto, T.F. 1987. A comparative study on the ichthyoplankton of a sub-tropical estuary (St Lucia) in Natal, before and after a cyclone. BSc Hons Project, University of Natal, Durban.
- Harty, J. 1952. The tragedy of St Lucia. Natal Society for the Preservation of Wildlife 1(3): 2-4.
- Haw, P.M. 1984. Freshwater requirements of the Knysna estuary. MSc thesis, School of Environmental Studies, University of Cape Town, Rondebosch.
- Hay, D. 1985a. Hypersalinity, the link canal and dredging A critical analysis. University of Natal, Pietermaritzburg, Unpublished Report: 10 pp.
- Hay, D.G. 1985b. The macrobenthos of the St Lucia narrows. MSc thesis, University of Natal, Pietermaritzburg.
- Hay, D. 1993a. The development of a conceptual basis for the environmental management of the Port of Durban. INR Investigational Report IR 78. Institute of Natural Resources, Pietermaritzburg.
- Hay D, 1993b. The development of a conceptual basis for the environmental management of the Port of Richards Bay. INR Investigational Report IR 79. Institute of Natural Resources, Pietermaritzburg.
- Hay, D.G. (ed.) 2007a. Estuaries and integrated development planning: A manager's guide. Water Research Commission Report TT 294/07: 30 pp.
- Hay, D.G. (ed.) 2007b. Profiling estuary management in integrated development planning in South Africa with particular reference to the Eastern Cape Province. Water Research Commission Report No. 1485/1/07.
- Hay, D. & Breen, C. (eds) 1993. The Bayhead Mangrove Area Its development as a conservation, education and research site. INR Working Paper WP 107. Institute of Natural Resource, Pietermaritzburg.
- Hay, D. & Breen, C. (eds). 1995. Disturbance and evolution as factors influencing the structure and functioning of estuaries. INR Investigational Report IR 107. Institute of Natural Resource, Pietermaritzburg.
- Hay, D., Forbes, A. & Cyrus, D. 1995. The biological status of ports of Natal and their role as alternative nursery grounds for juveniles of marine organisms normally occurring in estuaries. In: Hay, D. & Breen, C. (eds). Disturbance and Evolution as Factors Influencing the Structure and Functioning of Estuaries. INR Investigational Report IR 107. Institute of Natural Resources, Pietermaritzburg.
- Hay, D., Hosking, S. & McKenzie, M. 2010. Estuaries, economics and freshwater: An introduction. WRC Report TT 463/10.
- Hay, D., Huizinga, P. & Mitchell, S. 2005. Managing sedimentary processes in South African estuaries: A guide. Water Research Commission Report TT 241/05: 25 pp.
- Hay, D. & McKenzie, M. 2005. Managing Estuaries in South Africa: A step by step guide. Water Research Commission Report TT 243/04: 33 pp.
- Heath, R., Bok, A., Fouche, P.S.O., Mastenbroek, W.K. & Forbes, A.T. 2005. Development of criteria for the design of fishways for South African rivers and estuaries. WRC Report No. 1310/1/05.
- Hecht, T. 1973. The ecology of the Kromme estuary with special reference to *Sesarma catenata*. MSc thesis, University of Port Elizabeth, Port Elizabeth.
- Hecht, T. & van der Lingen, C.D. 1992. Turbidity-induced changes in feeding strategies of fish in estuaries. South African Journal of Zoology 27: 95-107.
- Heinecken, T.J.E. 1981a. Report No. 4: Swartlintjies (CW4). In: Heydorn, A.E.F & Grindley, J.R. (eds), Estuaries of the Cape. Part II: Synopses of Available Information on Individual Systems. CSIR Research Report No. 403: 30 pp.
- Heinecken, T.J.E. 1981b. Report No. 2: Buffels (CW2). In: Heydorn, A.E.F. & Grindley, J.R. (eds), Estuaries of the Cape. Part II: Synopses of Available Information on Individual Systems. CSIR Research Report No. 401: 35 pp.

- Heinecken, T.J.E. 1981c. Report No. 7: Gamtoos (CMS 48). In: Heydorn, A.E.F. & Grindley, J.R. (eds), Estuaries of the Cape. Part II: Synopses of Available Information on Individual Systems. CSIR Research Report No. 406: 40 pp.
- Heinecken, T.J.E. 1982a. Report No. 8: Rooiels (CSW 10). In: Heydorn, A.E.F. & Grindley, J.R. (eds), Estuaries of the Cape. Part II: Synopses of Available Information on Individual Systems. CSIR Research Report No. 407: 35 pp.
- Heinecken, T.J.E. 1982b. Report No. 13: Silvermine (CSW 3). In: Heydorn, A.E.F. & Grindley, J.R. (eds), Estuaries of the Cape. Part II. Synopses of Available Information on Individual Systems. CSIR Research Report No. 412: 43 pp.
- Heinecken, T.J.E. 1985. Report No. 27: Wildevoelvlei/Noordhoek (CW 28). In: Heydorn, A.E.F. & Grindley, J.R. (eds), Estuaries of the Cape: Part II: Synopses of Available Information on Individual Systems. CSIR Research Report No. 426: 58 pp.
- Heinecken, T.J.E., Bickerton, I.B. & Heydorn, A.E.F. 1983. A summary of studies of the pollution input by rivers and estuaries entering False Bay. CSIR Report T/SEA 8301: 1-21.
- Heinecken, T.J.E., Bickerton, I.B. & Morant, P.D. 1982. Report No. 12: Buffels (WES)(CSW 1), Elsies (CSW 2), Sir Lowrys Pass (CSW 8), Steenbras (CSW 9) and Buffels (Oos)(CSW 11). In: Heydorn, A.E.F. & Grindley, J.R. (eds), Estuaries of the Cape. Part II. Synopses of Available Information on Individual Systems. CSIR Research Report No. 411: 70 pp.
- Heinecken, T.J.E. & Damstra, K.StJ. 1983. Report No. 24: Onrus (CSW 14). In: Heydorn, A.E.F. & Grindley, J.R. (eds), Estuaries of the Cape. Part II. Synopses of Available Information on Individual Systems. CSIR Research Report No. 423: 37 pp.
- Heinecken, T.J.E. & Grindley, J.R. 1982. Report No. 10: Kowie (CSE 10). In: Heydorn, A.E.F. & Grindley, J.R. (eds), Estuaries of the Cape. Part II. Synopses of Available Information on Individual Systems. CSIR Research Report No. 409: 58 pp.
- Hemens, J.H., Metz, H., Simpson, D.E., Warwick, R.J. & McClurg, T.P. 1975a. 1. The Kosi Bay estuarine lakes. CSIR Natal Annual Report pp. 131-164.
- Hemens, J.H., Metz, H., Simpson, D.E., Warwick, R.J. & McClurg, T.P. 1975b. 2. Richards Bay. (a) Predevelopment survey of 1969-70. CSIR Natal Annual Report pp. 165-198.
- Hemens, J.H., Metz, H., Simpson, D.E., Warwick, R.J. & McClurg, T.P. 1975c. 2. Richards Bay. (b) Continuation of pre-development survey June November 1970. CSIR Natal Annual Report pp. 199-227.
- Hemens, J.H., Metz, H., Simpson, D.E., Warwick, R.J. & McClurg, T.P. 1975d. 3. The Umlalazi estuary. CSIR Natal Annual Report pp. 252-277.
- Hemens, J.H., Metz, H., Simpson, D.E., Warwick, R.J. & McClurg, T.P. 1975e. 4. The Amatikulu estuary. CSIR Natal Annual Report pp. 278-295.
- Hemens, J.H., Metz, H., Simpson, D.E., Warwick, R.J. & McClurg, T.P. 1975f. 5. The Umgeni estuary. (b) Detailed environmental survey of the estuary during 1972. CSIR Natal Annual Report pp. 314-338.
- Hemens, J.H., Metz, H., Simpson, D.E., Warwick, R.J. & McClurg, T.P. 1975g. 6. The Ifafa estuary. (a) Environmental survey of December 1970. CSIR Natal Annual Report pp. 340-357.
- Hemens, J.H., Metz, H., Simpson, D.E., Warwick, R.J. & McClurg, T.P. 1975h. 8. The Umtamvuna estuary. CSIR Natal Annual Report pp. 481-509.
- Hemens, J.H, Simpson, D.E. & Warwick, R.J. 1986. The Mtamvuna estuary. In: The chemistry and biology of some Natal estuaries, 1970-72. NIWR Report: 10 pp.
- Hemens, J.H. & Warwick, R.J. 1972. The effects of fluoride on estuarine organisms. Water Research 6: 1301-1308.

- Hemens, J.H, Warwick, R.J. & Oliff, W.D. 1975. Effect of extended exposure to low fluoride concentration on estuarine fish and crustacea. Progress in Water Technology 7: 579-585.
- Henninger, T., Froneman, P.W. & Hodgson, A.H. 2008. Population dynamics of the estuarine isopod, *Exosphaeroma hylocoetes* in three temporarily open/closed estuaries. African Journal of Zoology 43: 202-217.
- Henninger, T., Froneman, P.W., Booth, A.J. & Hodgson, A.H. 2010. Growth and longevity of *Exosphaeroma hylocoetes* (Isopoda) under varying conditions of salinity and temperature. African Journal of Zoology 45: 41-51.
- Henninger T., Froneman, P.W., Richoux, N. & Hodgson, A.N. 2009. Role of submerged macrophytes as a refuge and food source for the estuarine isopod, *Exosphaeroma hylocoetes*. Estuarine, Coastal and Shelf Science 82: 285-293.
- Henriques, R., Potts, W.M., Sauer, W.H.H. & Shaw, P.W. 2012. Evidence of deep genetic divergence between populations of an important recreational fishery species, *Lichia amia* L. 1758, around southern Africa. African Journal of Marine Science 34(4): 585-591.
- Henry, J.L., Mostert, S.A. & Christie, N.D. 1977. Phytoplankton production in Langebaan lagoon and Saldanha Bay. Transactions of the Royal Society of South Africa 42: 383-398.
- Hey, D. 1977a. Introduction to the proceedings of a symposium on research in the natural sciences at Saldanha Bay and Langebaan Lagoon. Transactions of the Royal Society of South Africa 42(3-4): 209.
- Hey, D. 1977b. Conservation management and human pressure in the Saldanha region. Transactions of the Royal Society of South Africa 42(3-4): 399-401.
- Heydorn, A.E.F. 1972a. South African estuaries, their function and the threat to their existence. Findiver 32: 18-19.
- Heydorn, A.E.F. 1972b. South African estuaries an economic asset or a natural resource being squandered? Scientiae 13: 2-6.
- Heydorn, A.E.F. 1973. The interdependence of marine and estuarine ecosystems in South Africa. South African Journal of Science 69: 18-24.
- Heydorn, A.E.F. 1976. Wisselwerking tussen land en see, of, die ekologie van die kuswaters van Natal. Tegnikon 24: 3-7.
- Heydorn, A.E.F. 1977. Agriculture and earthworks death knell of Natals estuaries. African Wildlife 31(6): 27-
- Heydorn, A.E.F. 1979. Overview of present knowledge on South African estuaries and requirements for their management. South African Journal of Science 75: 544-546.
- Heydorn, A.E.F. 1981a. Research on estuary and coast Scientiae 22: 6-9.
- Heydorn, A.E.F. (ed.) 1981b. Proceedings of workshop on research in Cape estuaries (Stellenbosch 23 April 1981). CSIR Report T/SEA 8111: 131 pp.
- Heydorn, A.E.F. 1982. Coastal ecology for engineers: South African coastal resources and their management. CSIR Report T/SEA 8214.
- Heydorn, A.E.F. (ed.) 1986. An assessment of the state of the estuaries of the Cape and Natal in 1985/86. South African National Scientific Programmes Report No. 130: 39 pp.
- Heydorn, A.E.F. 1989. The conservation status of southern African estuaries. In: Huntley, B.J. (ed.), Biotic diversity in southern Africa: Concepts and Conservation, pp. 290-297. Oxford University Press, Cape Town.

- Heydorn, A.E.F. & Bickerton, I.B. 1982. Report No. 9: Uilkraals (CSW 17). In: Heydorn, A.E.F. & Grindley, J.R. (eds), Estuaries of the Cape. Part II. Synopses of Available Information on Individual Systems. CSIR Research Report No. 408: 37 pp.
- Heydorn, A.E.F. & Morant, P.D. undated 1. Report No. 35. Boknes, Boesmans, Kariega, Kasuka. In: Heydorn, A.E.F. & Grindley, J.R. (eds), Estuaries of the Cape. Part II: Synopses of Available Information on Individual Systems. Unpublished CSIR Report 434.
- Heydorn, A.E.F. & Morant, P.D. undated 2. Report No. 36. Rufane, Riet, Kleinmondes. In: Heydorn, A.E.F. & Grindley, J.R. (eds), Estuaries of the Cape: Part II: Synopses of Available Information on Individual Systems. Unpublished CSIR Report No. 435.
- Heydorn, A.E.F. & Morant, P.D. undated 3. Report No. 41. Groot Berg. In: Heydorn, A.E.F. & Grindley, J.R. (eds), Estuaries of the Cape: Part II: Synopses of Available Information on Individual Systems. Unpublished CSIR No. 440.
- Heydorn, A.E.F. & Morant, P.D. undated 4. Report No. 43. Sundays. In: Heydorn, A.E.F. & Grindley, J.R. (eds), Estuaries of the Cape: Part II: Synopses of Available Information on Individual Systems. Unpublished CSIR No. 442.
- Heydorn, A.E.F. & Tinley, K.L. 1980. Estuaries of the Cape. Part 1. Synopsis of the Cape coast Natural features, dynamics and utilization. CSIR Research Report 380: 1-97.
- Heydorn, H.J. 1989. Report No. 38: Gourits (CSW 25). In: Heydorn, A.E.F. & Morant, P.D. (eds), Estuaries of the Cape. Part II. Synopses of Available Information on Individual Systems. CSIR Research Report No. 437: 66 pp.
- Heÿl, C.W. & Currie, M.H. 1985. Variations in the use of the Bot River estuary by waterbirds. Transactions of the Royal Society of South Africa 45: 397-418.
- Heymans, J.J. 1992. Energy flow model and network analysis of the Kromme estuary, St Francis Bay, South Africa. MSc thesis, University of Port Elizabeth, Port Elizabeth.
- Heymans, J.J. & Baird, D. 1995. Energy flow in the Kromme estuarine ecosystem, St Francis Bay, South Africa. Estuarine, Coastal and Shelf Science 41: 39-59.
- Hill, B.J. 1966. A contribution to the ecology of the Umlalazi estuary. Zoologica Africana 2: 1-24.
- Hill, B.J. 1967. Contributions to the ecology of the anomuran mud prawn *Upogebia africana* (Ortmann). PhD thesis, Rhodes University, Grahamstown.
- Hill, B.J. 1971. Osmoregulation by an estuarine and a marine species of *Upogebia* (Anomura, Crustacea). Zoologica Africana 6: 229-236.
- Hill, B.J. 1974. Salinity and temperature tolerance of zoeae of the portunid crab *Scylla serrata*. Marine Biology 25: 21-24.
- Hill, B.J. 1975a. The origin of southern African coastal lakes. Transactions of the Royal Society of South Africa 41: 225-240.
- Hill, B.J. 1975b. Abundance, breeding and growth of the crab *Scylla serrata* in two South African estuaries. Marine Biology 32: 119-126.
- Hill, B.J. 1976. Natural food, foregut clearance rate and activity of the crab *Scylla serrata* in an estuary. Marine Biology 34: 109-116.
- Hill, B.J. 1976. Studies on the benthos of Lake St Lucia by the late Dr RE Boltt. In: Heydorn, A.E.F. (ed.), Proceedings of the St Lucia Scientific Advisory Council Workshop Meeting Charters Creek 15-17 February 1976. Paper 13: 7 pp. Natal Parks, Game and Fish Preservation Board, Pietermaritzburg.
- Hill, B.J. 1977. The effect of heated effluent on egg production in the estuarine prawn *Upogebia africana* (Ortmann). Journal of Experimental Marine Biology and Ecology 29: 291-302.

- Hill, B.J. 1978. Activity track and speed of movement of the crab *Scylla serrata* in an estuary. Marine Biology 47: 135-141.
- Hill, B.J. 1979a. Aspects of feeding strategy of the predatory crab Scylla serrata. Marine Biology 55: 209-214.
- Hill, B.J. 1979b. Biology of the crab *Scylla serrata* (Forskal) in the St Lucia system. Transactions of the Royal Society of South Africa 44: 55-62.
- Hill, B.J. 1980. Effects of temperature on feeding and activity in the crab *Scylla serrata*. Marine Biology 59: 189-192.
- Hill, B.J. 1981a. Respiratory adaptations of three species of *Upogebia* (Thalassinidae, Crustacea) with special reference to low tide period. Biological Bulletin 160: 272-279.
- Hill, B.J. 1981b. Adaptations to temperature and salinity stress in southern African estuaries. In: Estuarine Ecology with Particular Reference to Southern Africa, pp. 187-196. Day, J.H. (ed.). A.A. Balkema, Cape Town.
- Hill, B.J. & Allanson, B.R. 1971. Temperature tolerance of the estuarine prawn *Upogebia africana* (Anomura, Crustacea). Marine Biology 11: 337-343.
- Hill, B.J., Blaber, S.J.M. & Boltt, R.E. 1975. The limnology of Lagoa Poelela. Transactions of the Royal Society of South Africa 41: 263-271.
- Hill, B.J. & Forbes, A.T. 1979. Biology of *Hymenosoma orbiculare* Desm in Lake Sibaya. South African Journal of Zoology 14: 75-79.
- Hill, B.J. & Koopowitz, H. 1975. Heart-rate of the crab *Scylla serrata* (Forskal) in the air and in hypoxic conditions. Comparative Biochemistry and Physiology 52: 385-387.
- Hill, Kaplan, Scott & Partners. 1984. Environmental study, Swartkops River basin. Port Elizabeth City Engineer, Port Elizabeth. Technical Data Report, Part 2, Volume 5.
- Hill, T. & Brown, J. 1996. Conservation/development conflict? A case study from Haga-Haga. The Naturalist 40(1): 7-13.
- Hill and Associates Environmental Management Consultants. 2008. Draft Estuary Management Plan for the Heuningnes Estuary. Report prepared for CapeNature and the C.A.P.E. Estuaries Management Programme: 183 pp.
- Hiller, N. & Stavrakis, N. 1982. Reversed currents over a point bar in the Great Fish River. Transactions of the Geological Society of South Africa 85: 215-219.
- Hilmer, T. 1984. The primary production of different phytoplankton size fractions in the Swartkops estuary. MSc thesis, University of Port Elizabeth, Port Elizabeth: 203 pp.
- Hilmer, T. 1990. Factors influencing the estimation of primary production in small estuaries. PhD thesis, University of Port Elizabeth, Port Elizabeth.
- Hilmer, T. 1991. Take care of our estuaries. Muniviro 8(4): 7.
- Hilmer, T. 1992. Fresh water flowing into the sea is not wasted. The Naturalist 36(1): 20-23.
- Hilmer, T. & Bate, G. 1983. Observations on the effect of outboard motor fuel oil on phytoplankton cultures. Environmental Pollution (Series A) 32: 307-316.
- Hilmer, T. & Bate, G. 1987. Hydrocarbon levels in the Swartkops estuary: a preliminary study. Water SA 13: 181-184.
- Hilmer, T. & Bate, G.C. 1990. Covariance analysis of chlorophyll distribution in the Sundays River estuary. Southern African Journal of Aquatic Sciences 16: 37-59.

- Hilmer, T. & Bate, G.C. 1991. Vertical migration of a flagellate-dominated bloom in a shallow South African estuary. Botanica Marina 34: 113-121.
- Hobday, D.K. 1965. The geomorphology of the Lake St Lucia area. MSc thesis, University of Natal, Pietermaritzburg.
- Hobday, D.K. 1975. Quaternary sedimentation and development of the lagoonal complex, Lake St Lucia, Zululand. Annals of the South African Museum 71: 93-113.
- Hobday, D.K. 1979. Geological evolution and geomorphology of the Zululand coastal plain. In: Allanson, B.R. (ed.), Lake Sibaya. Monographiae Biologicae 36: 1-20.
- Hockey, P.A.R., Navarro, R.A., Kalejta, B. & Velásquez, C.R. 1992. The riddle of the sands: why are shorebird densities so high in southern estuaries? American Naturalist 140: 961-979.
- Hockey, P.A.R. & Turpie, J.K. 1999. Estuarine birds in South Africa. In: Allanson, B.R. & Baird, D. (eds), Estuaries of South Africa, pp. 235-268. Cambridge University Press, Cambridge.
- Hodgson, A.N. 1987. Distribution and abundance of the macrobenthic fauna of the Kariega estuary. South African Journal of Zoology 22: 153-162.
- Hodgson, A.N. 2010. Reproductive seasonality of southern African inshore and estuarine invertebrates a biogeographic review. African Zoology 45(1): 1-17.
- Hodgson, A.N., Allanson, B.R. & Cretchley, R. 2000a. An estimation of the standing stock and population structure of *Upogebia africana* (Crustacea: Thalassinidae) in the Knysna Estuary. Transactions of the Royal Society of South Africa 55(2): 187-196.
- Hodgson, A.N., Allanson, B.R. & Cretchley, R. 2000b. The exploitation of *Upogebia africana* (Crustacea: Thalassinidae) for bait in the Knysna Estuary. Transactions of the Royal Society of South Africa 55(2): 197-204.
- Hodgson, A.N. & de Villiers, C.J. 1986. Notes on the biology of pencil bait (*Solen capensis* and *Solen cylindraceus*). The Naturalist 30(1): 16-19.
- Hodgson, A.N., de Villiers, C.J. & Bernard, R.T.F. 1987. Comparative spermatology of two morphologically similar species of *Solen* (Mollusca: Bivalvia). South African Journal of Zoology 22: 264-268.
- Hops, J.M. 1990. The effect of industrial and domestic effluents on the settlement, growth, reproduction and mortality of the brown mussel, *Perna perna*, in the outlet of the Papenskuils River, Algoa Bay, South Africa. MSc thesis, University of Port Elizabeth, Port Elizabeth.
- Hoppe-Speer, S.C.L., Adams, J.B., Rajkaran, A. & Bailey, D. 2011. The response of the red mangrove *Rhizophora mucronata* Lam. to salinity and inundation in South Africa. Aquatic Botany 95: 71-76.
- Hosking, S.G., Wooldridge, T.H., Dimopoulos, G., Mlangeni, M., Lin C-H. & Du Preez, M. 2004. The valuation of changes to estuary services in South Africa as a result of changes to freshwater inflow. Water Research Commission, Pretoria, WRC Report 1304-1-04.
- Howard-Williams, C. 1977. The distribution of nutrients in Swartvlei, a southern Cape coastal lake. Water SA 3: 213-217.
- Howard-Williams, C. 1978. Growth and production of aquatic macrophytes in a south temperate saline lake. Internationale Vereinigung für Theoretische und Ange wandte Limnologie 20: 1153-1158.
- Howard-Williams, C. 1980. Aquatic macrophytes of the coastal wetlands of Maputaland. In: Bruton, M.N. & Cooper, K.H. (eds), Studies on the Ecology of Maputaland, pp. 42-51. Rhodes University, Grahamstown and Wildlife Society, Durban.

- Howard-Williams, C. 1980. Aquatic macrophyte communities of the Wilderness lakes: community structure and the associated environmental conditions. Journal of the Limnological Society of Southern Africa 6: 85-92.
- Howard-Williams, C. 1981. Studies on the ability of a *Potamogeton pectinatus* community to remove dissolved nitrogen and phosphorous compounds from lake water. Journal of Applied Ecology 18: 619-637.
- Howard-Williams, C. & Allanson, B.R. 1979. The ecology of Swartvlei: research for planning and future management. Water Research Commission, Pretoria. 26 pp.
- Howard-Williams, C. & Allanson, B.R. 1981a. Phosphorous cycling in a dense *Potamogeton pectinatus* L. bed. Oecologia 49: 56-66.
- Howard-Williams, C. & Allanson, B.R. 1981b. An integrated study on littoral and pelagic primary production in a southern African coastal lake. Archiv für Hydrobiologie 92: 507-534.
- Howard-Williams, C. & Davies, B.R. 1979. The rates of dry matter and nutrient loss from decomposing *Potamogeton pectinatus* in a brackish south-temperate coastal lake. Freshwater Biology 9: 13-21.
- Howard-Williams, C. & Liptrot, M.R. 1980. Submerged macrophyte communities in a brackish South African estuarine-lake system. Aquatic Botany 9: 101-116.
- Hughes, D.A. 1970. The southern limits of distribution of commercially important penaeid prawns in South Africa. Annals of the Cape Provincial Museums (Natural History) 8(9): 79-83.
- Hughes, D.A. 1982a. The relationship between mean annual rainfall and physiographic variables applied to a coastal region of southern Africa. South African Geographical Journal 64: 41-50.
- Hughes, D.A. 1982b. Conceptual catchment model parameter transfer studies using monthly data from the southern Cape coastal lakes region. Rhodes University, Hydrological Research Unit Report No. 1/82: 124 pp.
- Hughes, D.A. 1983a. The estimation of long term runoff ratios in the southern Cape coastal region. Rhodes University, Hydrological Research Unit Report No. 2/83.
- Hughes, D.A. 1983b. Preliminary investigations into isolated flood event modelling with specific reference to the southern Cape coastal lakes region. Rhodes University, Hydrological Research Unit Report No. 3/83.
- Hughes, D.A. 1983c. Conceptual catchment model parameter transfer studies: application of models to ungauged catchments in the southern Cape coastal lakes region. Rhodes University, Hydrological Research Unit Special Report No. 4/83.
- Hughes, D.A. & Görgens, A.H.M. 1983. Hydrological investigations and research in the southern Cape coastal lakes region, 1979-1983: summary and guide to HRU Reports 1/81, 1/82 and 1/83 and HRU Special Reports 1/79, 1/80, 2/83 and 4/83. Hydrological Research Unit, Rhodes University, Grahamstown.
- Hughes, P., Brundrit, G.B., Swart, D.H. & Bartels, A. 1993. The possible impacts of sea-level rise on the Diep River/Rietvlei system, Cape Town. South African Journal of Science 89: 488-493.
- Huizinga, P. 1984. Application of NRIO 1-D hydrodynamic model to the Swartkops estuary. CSIR Research Report 560: 19 pp.
- Huizinga, P. 1985a. A dynamic one-dimensional water quality model. CSIR Research Report 562: 23 pp.
- Huizinga, P. 1985b. Mathematical model study of the Knysna estuary. The effect of river flow on salinity distributions. CSIR Report T/SEA 8506: 43 pp.
- Huizinga, P. 1987. Hydrodynamic model studies of the Swartvlei estuary. CSIR Report T/SEA 8709: 22 pp.
- Huizinga, P. (ed.) 1991. Sedimentation in the Krom estuary. CSIR Report for the Department of Water Affairs, Pretoria.

- Huizinga, P. & Barwell, L. 1989. Report on the investigation of siltation in the Green Hole, Knysna, and technical evaluation of remedial measures. CSIR Report EMA/C 8920.
- Huizinga, P. & Gaillard, T.R. 1985. Documentation: one-dimensional hydrodynamic and water-quality model program. CSIR Report T/SEA 8507: 58 pp.
- Huizinga, P. & Gaillard, T.R. 1987. Hydrodynamic model study of the Keurbooms-Bitou estuary. CSIR NRIO Memorandum 8718: 10 pp.
- Huizinga, P. & Haw, P.M. 1986. A mathematical transport-dispersion model of the Knysna estuary. Civil Engineer in South Africa 28: 267-270.
- Huizinga, P. & Luger, S. 1988. Preliminary review of tidal recording, analysis and prediction in South Africa. CSIR Report EMA/T 8813.
- Huizinga, P. & van Niekerk, L. 2001. The breaching of an estuary mouth. SA Waterbulletin 27(6): 14.
- Humphries, M. 2006. Chemical sedimentation on the lower Mkuze floodplain: Implications for wetland structure and function. MSc thesis, School of Environmental Science, University of KwaZulu-Natal, Durban.
- Humphries, M. 2008. Sedimentation and chemical processes on the lower Mkuze floodplain: Implications for wetland structure and function. PhD thesis, School of Chemistry, University of KwaZulu-Natal, Durban.
- Hutchings, K. & Lamberth, S.J. 2002. Bycatch in the gillnet and beach-seine fisheries in the Western Cape, South Africa, with implications for management. South African Journal of Marine Science 24(1): 227-241.
- Hutchison, I.P.G. 1974. Lake and salinity Hydrographic data (Addendum to Document No. 77, Volume 2). Department of Building Services, Natal Provincial Administration, Pietermaritzburg. St Lucia Research Report: 14 pp.
- Hutchison, I.P.G. 1976a. The hydrology of the St Lucia system. In: Heydorn, A.E.F. (ed.), Proceedings of the St Lucia Scientific Advisory Council Workshop Meeting Charters Creek 15-17 February 1976. Paper 4: 15 pp. Natal Parks, Game and Fish Preservation Board, Pietermaritzburg.
- Hutchison, I.P.G. 1976a. Lake St Lucia: An assessment of possible remedial measures. In: Heydorn, A.E.F. (ed.), Proceedings of the St Lucia Scientific Advisory Council Workshop Meeting Charters Creek 15-17 February 1976. Paper 22: 12 pp. Natal Parks, Game and Fish Preservation Board, Pietermaritzburg.
- Hutchison, I.P.G. 1977. Lake St Lucia the computer points the way. African Wildlife 31(2): 25-27.
- Hutchison, I.P.G. & Midgley, D.C. 1978. Modelling the water and salt balance in a shallow lake. Ecological Modelling 4: 211-235.
- Hutchison, I.P.G. & Pitman, W.V. 1977. Lake St Lucia: mathematical modelling and evaluation of ameliorative measures. The Civil Engineer in South Africa 19: 75-82.
- Illenberger, W.K. 1988. The Holocene evolution of the Sundays estuary and adjacent coastal dunefields, Algoa Bay, South Africa. In: Dardis, G.F. & Moon, B.P. (eds), Geomorphological Studies in Southern Africa, pp. 389-408. A.A. Balkema, Rotterdam.
- Illenberger, W. 1991. Sediment dynamics of the Sundays estuary, South Africa. The Naturalist 35(2): 24-26.
- Illenberger, W.K. 1992. Sediment dynamics of the Sundays River mouth area, Algoa Bay. PhD thesis, University of Port Elizabeth, Port Elizabeth.
- Institute of Natural Resources. 1993a. Development of a conceptual basis for the environmental management of the port of Durban. INR Investigational Report IR 78: 39 pp.
- Institute of Natural Resources. 1993b. Development of a conceptual basis for the environmental management of the port of Richards Bay. INR Investigational Report IR 79: 41 pp.

- Institute of Natural Resources. 1993c. Environmental management workshop, port of Durban (30/08/93): overview of proceedings. INR Working Paper WP 102: 24 pp.
- Institute of Natural Resources. 1993d. Environmental management workshop, port of Richards Bay (22/04/93): overview of proceedings. INR Working Paper WP 103: 24 pp.
- Institute of Natural Resources. 1993e. The possible environmental impacts of proposed port development on the Mhlatuzi floodplain. INR Investigational Report IR 83: 6 pp.
- iRAP Consulting. 2008. Estuarine Management Plan for the Klein River Overberg Region, Western Cape, 2008 2013. Report prepared for CapeNature and the C.A.P.E. Estuaries Management Programme: 105 pp.
- iRAP Consulting. 2009a. Estuary Management Plan for the Bot/Kleinmond estuarine system, Overberg Region, Western Cape. Report prepared for CapeNature and the C.A.P.E. Estuaries Management Programme: 49 pp.
- iRAP Consulting. 2009b. Estuary Management Plan for the Bot/Kleinmond estuarine system, Overberg Region, Western Cape. Part 1: Situation assessment. Report prepared for CapeNature and the C.A.P.E. Estuaries Management Programme: 125 pp.
- Isla, J.A. & Perissinotto, R. 2004. Effects of temperature, salinity and sex on the basal metabolic rate of the estuarine copepod *Pseudodiaptomus hessei*. Journal of Plankton Research 26: 579-583.
- Iyer, K. 2004. The dynamics of microphytobenthos in the Mdloti and Mhlanga estuaries, KwaZulu-Natal. MSc thesis, University of KwaZulu-Natal, Durban: 53 pp.
- Jaaback, K.M. 1993. A two-dimensional hydrodynamic model for the St Lucia estuary mouth. MSc thesis, University of KwaZulu-Natal, Durban.
- Jackson, L.F., Lipschitz, S., van der Merwe, H., et al. 1984. Coastal sensitivity atlas of southern Africa. RSA Department of Transport Report: 86 pp.
- Jackson, R.N. 2002. The effect of heavy metals lead (Pb2+) and zinc (Zn) on the brood and larval development of the burrowing crustacean *Callianassa kraussii*. MSc thesis, University of Port Elizabeth, Port Elizabeth.
- Jackson, R.N., Baird, D. & Els, S.F. 2005. The effect of heavy metals lead (Pb) and zinc (Zn) on the brood and larval development of the burrowing crustacean *Callianassa kraussii*. Water SA 31(1): 107-116.
- Jackson, S. 1984. Predation by pied kingfishers and whitebreasted cormorants on fish in the Kosi estuary system. Ostrich 55: 113-132.
- Jacobi, E.F. 1971. Het stervende meer. Artis 16(5): 177-179.
- Jacot Guillarmod, A. 1982. Checklist of the aquatic and floodplain vegetation of the Wilderness lakes, southern Cape. Bontebok 2: 41-51.
- Jacot Guillarmod, A. & Allanson, B.R. (eds) 1981a. The Touw River floodplain. Part I. Summary and recommendations. Institute for Freshwater Studies, Rhodes University, Grahamstown: 22 pp.
- Jacot Guillarmod, A. & Allanson, B.R. (eds) 1981b. The Touw River floodplain. Part II. Hydrology and hydraulics. Institute for Freshwater Studies, Rhodes University, Grahamstown: 36 pp.
- Jacot Guillarmod, A. & Allanson, B.R. (eds) 1981c. The Touw River floodplain. Part III. The chemical and biological environment and the impact of Man. Institute for Freshwater Studies, Rhodes University, Grahamstown: 137 pp.
- James, N.C. 2001. The status of the riverbream, *Acanthopagrus berda* (Sparidae) in estuarine systems of northern KwaZulu-Natal, South Africa. MSc thesis, University of Natal, Durban.
- James, N.C. 2006. Trends in fish community structure and recruitment in a temporarily open/closed South African estuary. PhD thesis, Rhodes University, Grahamstown. 171 pp.

- James, N.C., Beckley, L.E., Mann, B.Q. & Kyle, R. 2001. The recreational fishery in the Kosi estuarine lake system, South Africa. African Zoology 36(2): 217-228.
- James, N.C., Cowley, P.D., Whitfield, A.K. & Lamberth, S. 2007a. Fish communities in temporarily open/closed estuaries from the warm- and cool-temperate regions of South Africa A review. Reviews in Fish Biology & Fisheries 17: 565-580.
- James, N.C., Cowley, P.D. & Whitfield, A.K. 2007b. Abundance, recruitment and residency of two sparid fishes in an intermittently open South African estuary. African Journal of Marine Science 29(3): 527-538.
- James, N.C., Cowley, P.D., Whitfield, A.K. & Kaiser, H. 2008a. Choice chamber experiments to test the attraction of postflexion *Rhabdosargus holubi* larvae to water of estuarine and riverine origin. Estuarine, Coastal and Shelf Science 77: 143-149.
- James, N.C., Hall, N.G., Mann, B.Q. & Robertson, W.D. 2008b. Status of the estuarine-dependent riverbream *Acanthopagrus berda* (Sparidae) harvested by the multi-sectoral fishery in Kosi Bay, South Africa. African Journal of Marine Science 30(1): 45-53.
- James, N.C. & Harrison, T.D. 2008. A preliminary survey of the estuaries on the south coast of South Africa, Cape St Blaize, Mossel Bay Robberg Peninsula, Plettenberg Bay, with particular reference to the fish fauna. Transactions of the Royal Society of South Africa 63(2): 111-127.
- James, N.C. & Harrison, T.D. 2009. A preliminary survey of the estuaries of the south coast of South Africa, Robberg Peninsular Cape St Francis, with particular reference to the fish fauna. Transactions of the Royal Society of South Africa 64(1): 14-31.
- James, N.C. & Harrison, T.D. 2010a. A preliminary survey of the estuaries on the southeast coast of South Africa, Cape St Francis Cape Padrone, with particular reference to the fish fauna. Transactions of the Royal Society of South Africa 65(1): 69-84.
- James, N.C. & Harrison, T.D. 2010b. A preliminary survey of the estuaries on the southeast coast of South Africa, Cape Padrone Great Fish River, with particular reference to the fish fauna. Transactions of the Royal Society of South Africa 65(3): 149-164.
- James, N.C., Whitfield, A.K. & Cowley, P.D. 2008c. Long-term stability of the fish assemblages in a warm-temperate South African estuary. Estuarine, Coastal and Shelf Science 76: 723-738.
- James, N.C., Whitfield, A.K. & Cowley, P.D. 2008d. Preliminary indications of climate-induced change in a warm-temperate South African estuarine fish community. Journal of Fish Biology 72: 1855-1863.
- James, N.C., Mann, B.Q., Beckley, L.E. & Govender, A. 2003. Age and growth of the estuarine-dependent sparid *Acanthopagrus berda* in northern KwaZulu-Natal, South Africa. African Zoology 38(2): 265-271.
- James, N.C., Mann, B.Q. & Radebe, P.V. 2004. Mortality estimates and biological reference points for the Natal stumpnose *Rhabdosargus sarba* (Pisces: Sparidae) in KwaZulu-Natal, South Africa. African Journal of Aquatic Science 29(1): 67-74.
- James, W. & Horne, C.W.D. 1969. Numerical computations for tidal propagation in the St Lucia estuary. The Civil Engineer in South Africa, December Issue.
- Jennings, M.E. 2005. Nutrient dynamics in and offshore of two permanently open South African estuaries with contrasting fresh water inflow. MSc thesis, Rhodes University, Grahamstown.
- Jerling, H.L. 1988. Biology and ecology of *Pseudodiaptomus hessei* in the Sunday River estuary. MSc thesis, University of Port Elizabeth, Port Elizabeth.
- Jerling, H.L. 1994. Feeding ecology of mesozooplankton in the Sundays River estuary. PhD thesis, University of Port Elizabeth, Port Elizabeth.
- Jerling, H.L. 1998/99. Zooplankton of the Mhlathuze (Richards Bay) Estuary: an overview, with comments on freshwater requirements. Southern African Journal of Aquatic Sciences 24: 141-147.

- Jerling, H.L. 2005. Zooplankton community changes in the Nhlabane estuary, South Africa, induced by manmade structures and droughts. African Journal of Aquatic Science 30(1): 29-35.
- Jerling, H.L. & Cyrus, D.P. 1999. The zooplankton communities of an artificially divided subtropical coastal estuarine-lake system in South Africa. Hydrobiologia 390: 25-35.
- Jerling, H.L., Vivier, L. & Cyrus, D.P. 2010a. Response of the mesozooplankton community of the St Lucia estuary, South Africa, to a mouth-opening event during an extended drought. Estuarine, Coastal and Shelf Science 86: 543-552.
- Jerling, H.L., Vivier, L., Cyrus, D.P. & Owen, R.K. 2010b. Initial characterisation of the mesozooplankton community of the Mfolozi-Msunduzi estuarine system, KwaZulu-Natal, South Africa, during a low-flow period. African Journal of Aquatic Science 35(2): 117-122.
- Jerling, H.L. & Wooldridge, T.H. 1989. The developmental stages of *Pseudodiaptomus hessei* (Copepoda: Calanoida). South African Journal of Zoology 24: 139-145.
- Jerling, H.L. & Wooldridge, T.H. 1991. Population dynamics and estimates of production for the calanoid copepod *Pseudodiaptomus hessei* in a warm temperate estuary. Estuarine, Coastal and Shelf Science 33: 121-135.
- Jerling, H.L. & Wooldridge, T.H. 1992. Lunar influence on distribution of a calanoid copepod in the water column of a shallow, temperate estuary. Marine Biology 112: 309-312.
- Jerling, H.L. & Wooldridge, T.H. 1994a. The effect of periodic inlet closure on recruitment in the estuarine mudprawn, *Upogebia africana* (Ortmann). In: Dyer, K.R. & Orth, R.J. (eds), Changes in Fluxes in Estuaries: Implications from Science to Management, pp. 301-306. Olsen & Olsen, Fredensborg, Denmark.
- Jerling, H.L. & Wooldridge, T.H. 1994b. Comparative morphology of the feeding appendages of four zooplankton species in the Sundays River estuary. South African Journal of Zoology 29: 252-257.
- Jerling, H.L. & Wooldridge, T.H. 1995a. Plankton distribution and abundance in the Sundays River estuary, South Africa, with comments on potential feeding interactions. South African Journal of Marine Science 15: 169-184.
- Jerling, H.L. & Wooldridge, T.H. 1995b. Relatively negative □¹³C ratios of mesozooplankton in the Sundays River estuary, comments on potential carbon sources. Southern African Journal of Aquatic Sciences 21: 71-77.
- Jerling, H.L. & Wooldridge, T.H. 1995c. Feeding of two mysid species on plankton in a temperate South African estuary. Journal of Experimental Marine Biology and Ecology 188: 243-259.
- Jezewski, W.A. & Roberts, C.P.R. 1986. Estuarine and lake freshwater requirements. Department of Water Affairs Technical Report No. TR 129: 36 pp.
- Johnson, I.M. 1976. Studies of the phytoplankton of the St Lucia system. In: Heydorn, A.E.F. (ed.), Proceedings of the St Lucia Scientific Advisory Council Workshop Meeting Charters Creek 15-17 February 1976. Paper 9: 23 pp. Natal Parks, Game and Fish Preservation Board, Pietermaritzburg.
- Johnson, I.M. 1977. A study of the phytoplankton of the St Lucia system. MSc thesis, University of Natal, Pietermaritzburg.
- Johnson, I.M. & Breen, C.M. 1982. Ecological studies of the algae of the St Lucia system. In: Taylor, R.H. (ed.), St Lucia Research Review, pp. 60-76. Natal Parks Board, Pietermaritzburg.
- Jooste, J.G. 2004. An assessment of bait availability, utilization and management guidelines in Eastern Cape estuaries. MSc thesis, University of Port Elizabeth, Port Elizabeth.
- Joubert, F. 1953. St Luciabaai hengelparadys nou 'n spookdorp. The South African Angler 8(3): 18.

- Joubert, L.S. 1964. A preliminary report on the penaeid prawns of Durban Bay. Investigational Report of the Oceanographic Research Institute 11: 1-32.
- Joubert, L.S. 1967. The penaeid prawns of the St Lucia Lake system. Natal Wildlife 8(3): 2-7.
- Joubert, L.S. & Davies, D.H. 1966. The penaeid prawns of the St Lucia lake system. Investigational Report of the Oceanographic Research Institute No. 13: 40 pp.
- Jubb, R.A. 1972. An osprey and three African skimmers visit the Bushmans estuary, eastern Cape. Eastern Cape Naturalist No. 45: 18-20.
- Jubb, R.A. 1979. Cichlid fish mortality: Kasouga River estuary. Lammergeyer 27: 51.
- Kaambo, E. 2006. Investigation of South African estuarine microbial species and genome diversity. MSc thesis, Department of Biotechnology, University of the Western Cape, Tygerberg.
- Kalejta, B. 1991. Aspects of the ecology of migrant shorebirds (Aves: Charadrii) at the Berg River estuary, South Africa. PhD thesis, University of Cape Town, Cape Town.
- Kalejta, B. 1992a. Time budgets and predatory impact of waders at the Berg River estuary, South Africa. Ardea 80: 327-342.
- Kalejta, B. 1992b. Distribution, biomass and production of *Ceratonereis erythraeensis* (Fauvel) and *Ceratonereis keiskama* (Day) at the Berg River estuary, South Africa. South African Journal of Zoology 27: 121-129.
- Kalejta, B. 1993a. Diets of shorebirds at the Berg River estuary, South Africa: spatial and temporal variation. Ostrich 64: 123-133.
- Kalejta, B. 1993b. Intense predation cannot always be detected experimentally: a case study of shorebird predation on nereid polychaetes in South Africa. Netherlands Journal of Sea Research 31: 385-393.
- Kalejta, B. 1994. Palearctic shorebird research in South Africa- past, present and future. Wader Study Group Bulletin 72: 24-27.
- Kalejta, B. & Hockey, P.A.R. 1991. Distribution, abundance and productivity of benthic invertebrates at the Berg River estuary, South Africa. Estuarine, Coastal and Shelf Science 33: 175-191.
- Kalejta, B. & Hockey, P.A.R. 1994. Distribution of shorebirds at the Berg River estuary, South Africa, in relation to foraging mode, food supply and environmental features. Ibis 136: 233-239.
- Kallicharran, S. 1990. Proposals for the rehabilitation and management of the Isipingo lagoon and estuary. MSc thesis, University of Natal, Durban.
- Katua, S.M. 1996. Prioritization of areas for conservation of South Africa's marine and estuarine ichthyofauna using GIS. MSc thesis, University of Cape Town, Rondebosch.
- Kemp, J.O.G. & Froneman, P.W. 2004. Recruitment of ichthyoplankton and macrozooplankton during overtopping events into a temporarily open/closed southern African estuary. Estuarine, Coastal and Shelf Science 61: 529-537.
- Kennedy, M.A. 1983. Mathematical model of Lake St Lucia. B.Sc. Eng. thesis, University of Natal, Durban.
- Kerwath, S.E., Götz, A., Cowley, P.D., Sauer, W.H.H. & Attwood, C.G. 2005. A telemetry experiment on spotted grunter *Pomadasys commersonnii* in an African estuary. African Journal of Marine Science 27(2): 389-394.
- Kerwath, S.E., Thorstad, E.B., Næsje, T.F., Cowley, P.D., Økland, F., Wilke, C., Attwood, C.A. 2009. Crossing invisible boundaries: The effectiveness of the Langebaan Lagoon Marine Protected Area as a harvest refuge for a migratory fish species in South Africa. Conservation Biology 23(3):653–661.

- Kibirige, I. 2002. The structure and trophic role of the zooplankton community of the Mpenjati Estuary, a subtropical and temporarily-open system on the KwaZulu-Natal coast. PhD thesis, University of Durban-Westville, Durban.
- Kibirige, I. & Perissinotto, R. 2003a. *In situ* feeding rates and grazing impact of zooplankton in a South African temporarily open estuary. Marine Biology 142:357-367.
- Kibirige, I. & Perissinotto, R. 2003b. The zooplankton community of the Mpenjati Estuary, a South African temporarily open/closed system. Estuarine, Coastal and Shelf Science 58: 727-741.
- Kibirige, I., Perissinotto, R. & Nozais, C. 2002. Alternative food sources of zooplankton in a temporarily-open estuary: evidence from δ^{13} C and δ^{15} N. Journal of Plankton Research 24: 1089-1095.
- Kibirige, I., Perissinotto, R. & Nozais, C. 2003. Grazing rates and feeding preferences of the mysid shrimp *Gastrosaccus brevifissura* in a temporarily open estuary, South Africa. Marine Ecology Progress Series 251: 201-210.
- Kibirige, I., Perissinotto, R. & Thwala, X.C. 2006. A comparative study of zooplankton dynamics in two subtropical temporarily-open/closed estuaries, South Africa. Marine Biology 148: 1307-1324.
- King, J.M., Bally, R.P.A. & Silberbauer, M.J. 1989. Kleinriviersvlei: Report of an investigation into the likely effects of discharging purified sewage effluent into the Kleinriviersvlei (Hermanus Lagoon). Zoology Department, University of Cape Town, Unpublished report: 20 pp.
- King, P.B. 1973. Report on the Zeekoevlei survey. Scientific Services Branch, Cape Town City Council. Unpublished Report: 16 pp.
- Kitson, B.A.A. 1994. An investigation of the potential role for environmental education in the conservation of the Swartkops Estuary and Swartkops Nature Reserve. MEd thesis, Rhodes University, Grahamstown.
- Klinger, H.C. & Kennedy, W.J. 1980. The Umzamba formation at its type section, Umzamba estuary (Pondoland, Transkei), the ammonite content and paleogeographical distribution. Annals of the South African Museum 81: 207-222.
- Klopper, A.W. 2005. Intraspecific genetic variation in the percoid teleosts *Argyrosomus japonicus* (Temminck & Schlegel, 1843) and *Pomadasys commersonnii* (Lacepède, 1801), as inferred from the mitochondrial control region. MSc thesis, Pretoria University, South Africa. 72 pp.
- Knox, D.H. 2003. Assessing the conservation importance of estuarine intertidal invertebrate communities: A pilot study of warm termperate estuaries in South Africa. MSc thesis, University of Cape Town, Rondebosch.
- Kok, H.M. & Whitfield, A.K. 1986. The influence of open and closed mouth phases on the marine fish fauna of the Swartvlei estuary. South African Journal of Zoology 21: 309-315.
- Kokkinn, M.J. & Allanson, B.R. 1985. On the flux of organic carbon in a tidal salt marsh, Kowie River estuary, Port Alfred, South Africa. South African Journal of Science 81: 613-617.
- Kokot, D.F. 1952. The tragedy of St Lucia. Lantern 1: 430-432.
- Kokot, D.F. 1959. Reclamation of St Lucia estuary. Construction in Southern Africa 3: 26-32.
- Koop, K. 1982. Report No. 18: Bot/Kleinmond system (CSW 13). In: Heydorn, A.E.F. & Grindley, J.R. (eds), Estuaries of the Cape. Part II. Synopses of Available Information on Individual Systems. CSIR Research Report No. 417: 62 pp.
- Koop, K., Bally, R. & McQuaid, C.D. 1983. The ecology of South African estuaries. Part 12: The Bot River, a closed estuary in the south-western Cape. South African Journal of Zoology 18: 1-10.
- Koringa, P. 1956. Oyster culture in South Africa. Hydrological, biological and osteological observations in the Knysna lagoon, with notes on conditions in other South African waters. Investigational Report of the Division of Sea Fisheries of South Africa 20: 1-85.

- Kotsedi, D., Adams, J.B. & Snow, G.C. 2012. The response of microalgal biomass and community composition to environmental factors in the Sundays Estuary. Water SA 38: 177-190.
- Kovács, Z. 1988. Preliminary hydrological assessment of the Natal flood. The Civil Engineer in South Africa 1988: 7-13.
- Kovács, Z.P., du Plessis, D.B., Bracher, P.R., Dunn, P. & Mallory, G.C.L. 1985. Documentation of the 1984 Domoina floods. Directorate of Hydrology, Department of Water Affairs, Technical Report TR 122.
- Kriel, J.P. (ed.) 1966. Report of the Commission of Inquiry into the alleged threat to animal and plant life in St Lucia Lake, 1964-1966. Government Printer, Pretoria: 371 pp.
- Kruger, M. 2007. Assessment of the water quality of the East Kleinemonde Estuary: Implications for complex systems monitoring. BSc Honours Project, Department of Environmental Science, Rhodes University, Grahamstown.
- Kruger, M. & Strydom, N.A. 2010. Spatial and temporal variability in the larval fish assemblage of a warm temperate South African estuary, with notes on the effects of artificial channeling. African Zoology 45(2): 195-212.
- Kyle, R. 1980. Aspects of the ecology and exploitation of the fishes of the Kosi Bay system, KwaZulu, South Africa. PhD thesis, University of Natal, Pietermaritzburg: 245 pp.
- Kyle, R. 1989a. Two interesting fish records from Maputaland. Lammergeyer 40: 40-41.
- Kyle, R. 1989b. A mass mortality of fish at Kosi Bay. Lammergeyer 40: 39.
- Kyle, R. 1990. A report on tourist and visitor angling trends at Kosi Bay: 1981-1990. KwaZulu Bureau of Natural Resources: 17 pp.
- Kyle, R. 1993a. Towards the wise use of the fishes of the Kosi Bay Nature Reserve. In: Beckley, L.E. & van der Elst, R.P. (eds), Fish, Fishers and Fisheries, pp. 107-122. Oceanographic Research Institute Special Publication No. 2: 215 pp.
- Kyle, R. 1993b. Kosi Bay sets an example this wetland is wisely utilised. South African Wetlands No. 4: 3-4.
- Kyle, R. 1995. Wise use of wetlands by rural indigenous people. The Kosi Bay nature reserve: a case study. In: Cowan, G.I (ed.), Wetlands of South Africa, pp. 273-291. Department of Environmental Affairs and Tourism, Pretoria.
- Kyle, R. 1996. Evidence of extended parental care in the southern redbreast tilapia *Tilapia rendalli*. Lammergeyer 44: 41-42.
- Kyle, R. & Robertson, W.D. 1997. Preliminary estimates of population size and capture rates of mature *Acanthopagus berda* in the Kosi lakes system, South Africa, using mark-recapture methods. South African Journal of Zoology 32, 124-128.
- Kyle, R. & Ward, C. 1995. Kosi Bay Nature Reserve, South Africa: Information sheet for the site designated to the list of wetlands of international importance in terms of the Convention on Wetlands of International Importance, especially as Waterfowl Habitat. South African Wetlands Conservation Programme (DEAT), Document No. 24/21/3/3/3/11 (1991): 17 pp.
- Lambert, G., Steinke, T.D. & Naidoo, Y. 1987. Algae associated with mangroves in southern African estuaries.

 1. Rhodophyceae. South African Journal of Botany 53: 349-361.
- Lambert, G., Steinke, T.D. & Naidoo, Y. 1989. Algae associated with mangroves in southern African estuaries: Cyanophyceae. South African Journal of Botany 55: 476-491.
- Lamberth, S. & Turpie, J. 2003a. The role of estuaries in South African fisheries: economic importance and management implications. Water Research Commission Report No. 756/2/03: 36 pp.

- Lamberth, S. & Turpie, J. 2003b. The role of estuaries in South African fisheries: economic importance and management implications. African Journal of Marine Science 25: 131-157.
- Lane, S.B. 1980. Interpretation of digital Landsat-1 imagery from Verlorenvlei, South Western Cape. MSc thesis, University of Cape Town, Rondebosch: 159 pp.
- Largier, J.L. 1986. Structure and mixing in the Palmiet estuary. South African Journal of Marine Science 4: 139-152.
- Largier, J.L. 1992. Tidal intrusion fronts. Estuaries 15: 26-39.
- Largier, J.L., Attwood, C. & Harcourt-Baldwin, J-L. 2000. The hydrographic character of the Knysna Estuary. Transactions of the Royal Society of South Africa 55(2): 107-122.
- Largier, J.L. & Slinger, J.H. 1991. Circulation in highly stratified southern African estuaries. Southern African Journal of Aquatic Sciences 17: 103-115.
- Largier, J.L., Slinger, J.H. & Taljaard, S. 1991. The stratified hydrodynamics of the Palmiet a prototypical barbuilt estuary. In: Prandle, D. (ed.), Dynamics and Exchanges in Estuaries and the Coastal Zone, pp. 135-153. Springer-Verlag, New York.
- Largier, J.L. & Taljaard, S. 1991. The dynamics of tidal intrusion, retention, and removal of seawater in a barbuilt estuary. Estuarine, Coastal and Shelf Science 33: 325-338.
- Lasiak, T. 1981. Nursery grounds of juvenile teleosts: evidence from the surf zone of Kings Beach, Port Elizabeth. South African Journal of Science 77: 388-390.
- Lasiak, T. 1983a. Recruitment and growth patterns of juvenile marine teleosts caught at Kings Beach, Algoa Bay. South African Journal of Zoology 18: 25-30.
- Lasiak, T. 1983b. Aspects of the reproductive biology of the southern mullet, *Liza richardsoni*, from Algoa Bay, South Africa. South African Journal of Zoology 18: 89-95.
- Lasiak, T. 1984. The reproductive biology of the moony, *Monodactylus falciformis*, in Algoa Bay. South African Journal of Zoology 19: 250-252.
- Lawrie, R.A. 2007. Modelling of the water balance and nutrient dynamics of the Mhlanga Estuary. MSc thesis, University of KwaZulu-Natal, Durban.
- Lawrie, R.A., Chrystal, C.P. & Stretch, D.D. 2011. On the role of the Mfolozi in the functioning of St Lucia: Water balance and hydrodynamics. In: Bate, G.C., Whitfield, A.K. & Forbes, A.T. (eds), A Review of Studies on the Mfolozi Estuary and Associated Flood Plain, with Emphasis on Information Required by Management for Future Reconnection of the River to the St Lucia System. WRC Report KV 255/10.
- Lawrie, R. & Stretch, D. 2008. Evaluation of the short-term link between the Mfolozi Estuary and St Lucia Lake. Centre for Research in Environmental, Coastal & Hydrological Engineering, University of KwaZulu-Natal, Durban: 38 pp.
- Lawrie, R.A. & Stretch, D.D. 2011a. Evaluation of the short-term link between the Mfolozi Estuary and St Lucia Lake. In: Bate, G.C., Whitfield, A.K. & Forbes, A.T. (eds), A Review of Studies on the Mfolozi Estuary and Associated Flood Plain, with Emphasis on Information Required by Management for Future Reconnection of the River to the St Lucia System. WRC Report KV 255/10.
- Lawrie, R.A. & Stretch, D.D. 2011b. Anthropogenic impacts on the water & salt budgets of St Lucia estuarine lake in South Africa. Estuarine Coastal Shelf Science 93: 58-67.
- Lawrie, R.A. & Stretch, D.D. 2011c. Occurrence and persistence of water level/salinity states and the ecological impacts for St Lucia estuarine lake, South Africa. Estuarine Coastal Shelf Science 95: 67-76.
- Lawrie, R.A., Stretch, D.D. & Perissinotto, R. 2010. The effects of wastewater discharges on the functioning of a small temporarily open/closed estuary. Estuarine, Coastal and Shelf Science 87: 237-245.

- Le Quesne, W.J.F. 2000. Nekton utilisation of intertidal estuarine marshes in the Knysna Estuary. Transactions of the Royal Society of South Africa 55(2): 205-214.
- Lee, J. 1993. Instream flow requirements for the Algoa region. Report by Ninham Shand Consulting Engineers to the Department of Water Affairs & Forestry, Pretoria.
- Leslie, A.J. 1997. The ecology and physiology of the Nile crocodile, *Crocodylus niloticus*, in Lake St Lucia, KwaZulu-Natal, South Africa. PhD thesis, Drexel University, USA.
- Leverton, B.J. 1975. Richards Bay: past, present and future. Lantern 25(1): 82-87.
- Lillevang, O.J. 1971. Managing the ocean inlet to the Estuary of St Lucia Lake, Zululand. Report prepared for the Department of Building Services, Natal Provincial Administration, Pietermaritzburg: 57 pp.
- Lin, C. 2005. Valuing preferences for freshwater inflows into selected estuaries in South Africa. MCom thesis, Nelson Mandela Metropolitan University, Port Elizabeth.
- Lindley, A.J. & Scott, D.F. 1987. The effect of pine plantations on the ground-water resources of the eastern shores of Lake St Lucia. South African Forestry Research Institute Report JFRC 87/01.
- Lindsay, P., Mason, T.R., Pillay, S. & Wright, C.I. 1996a. Sedimentology and dynamics of the Mfolozi estuary, north KwaZulu-Natal, South Africa. South African Journal of Geology 99:
- Lindsay, P., Mason, T.R., Pillay, S. & Wright, C.I. 1996b. Suspended particulate matter and dynamics of the Mfolozi estuary, north KwaZulu-Natal, South Africa. Environmental Geology 28: 40-51.
- Linstrom, C.R. 1998. Mkomazi Estuary: Flood frequency analysis Flood magnitudes for required exceedance probabilities. Calculation of required flood magnitudes. DWAF Directorate: Hydrology, U100 9805.
- Liptrot, M.R.N. 1978. Community metabolism and phosphorus dynamics in a seasonally closed South African estuary. MSc thesis, Rhodes University, Grahamstown.
- Liptrot, M.R.N. & B.R. Allanson. 1978. Community metabolism and phosphorus dynamics in the Swartvlei estuary. Institute for Freshwater Studies, Rhodes University, Grahamstown, Special Report No. 78/4. 125 pp.
- Liversidge, R., Broekhuysen, G.J. & Thesen, A.R. 1958. The birds of Langebaan Lagoon. Ostrich 29(3): 95-106.
- Lockyear, J.F., Hecht, T., Kaiser, H. & Teske, P.R. 2006. Distribution and abundance of the endangered Knysna seahorse *Hippocampus capensis* (Pisces: Syngnathidae) in South African estuaries. African Journal of Aquatic Science 31(2): 275-283.
- Lord, D.A. & MacKay, H.M. 1993. The effect of urban runoff on the water quality of the Swartkops estuary. WRC Research Report 324/1/93.
- Loubser, H. 1992. Larval biology of the estuarine mudprawn, *Upogebia africana*. MSc thesis, University of Port Elizabeth, Port Elizabeth.
- Loudon, A.A. 1984. Report on stabilisation and protection of the north bank of the estuary at St Lucia. A.A. Loudon & Partners.
- Lubke, R.A. 1985. Estuaries and estuarine plants of the eastern Cape coast The Naturalist 29(2): 19-21.
- Lubke, R.A. 1988. The ecology of coastal regions. In: Lubke, R.A., Gess, F.W. & Bruton, M.N. (eds), A Field Guide to the Eastern Cape Coast, pp. 317-367. Wildlife Society of Southern Africa, Grahamstown.
- Lubke, R.A. 1998. Estuarine plants. In: Lubke, R.A. & de Moor, I.J. (ed.), Field Guide to the Eastern and Southern Cape Coasts, pp. 187-197. University of Cape Town Press, Cape Town.
- Lubke, R.A. & van Wijk, Y. 1988. Estuarine plants. In: Lubke, R.A., Gess, F.W. & Bruton, M.N. (eds), A Field Guide to the Eastern Cape Coast pp. 133-151. Wildlife Society of Southern Africa, Grahamstown.

- Lucas, A.B. 1986. The distribution of chlorophyll pigments in relation to cyclic, sporadic and episodic events in the Great Fish River estuary. MSc Limnology Project Report, Department of Zoology & Entomology, Rhodes University, Grahamstown: 79 pp.
- Lucas, M.I. & Newell, R.C. 1984. Utilization of saltmarsh detritus by two estuarine bivalves: carbohydrase activity of crystalline style enzymes of the oyster *Crassostrea virginica* (Gmelin) and the mussel *Geukensia demissa* (Dillwyn). Marine Biology Letters 5: 275-290.
- Lucas, M.I., Newell, R.C., Shumway, S.E., Seiderer, L.J. & Bally, R. 1987. Particle clearance and yield in relation to bacterioplankton and suspended particulate availability in estuarine and open coast populations of the mussel *Mytilus edulis*. Marine Ecology Progress Series 36: 215-224.
- Lukey, J.R. 2005. The ichthyofauna in a small temporarily open/closed Eastern Cape estuary, South Africa. MSc thesis, Rhodes University, Grahamstown.
- Lukey, J.R., Booth, A.J. & Froneman, P.W. 2006. Fish population size and movement patterns in a small intermittently open South African estuary. Estuarine, Coastal and Shelf Science 67: 10-20.
- Lusher, J.A. (ed.) 1984. Water quality criteria for the South African coastal zone. South African National Scientific Programmes Report No. 94: 25 pp.
- Mabaso, S.H.P. 2003. The macrobenthos of the Mlalazi Estuary: KwaZulu-Natal. MSc thesis, University of Zululand, KwaDlangezwa.
- MacKay, C.F. 1996. The benthos of the Siyaya Estuary: species composition, density and distribution. MSc thesis, University of Zululand, KwaDlangezwa.
- MacKay, C.F. & Cyrus, D.P. 1998/99. A review of the macrobenthic fauna of the Mhlathuze Estuary: setting the ecological reserve. Southern African Journal of Aquatic Sciences 24: 111-129.
- MacKay, C.F. & Cyrus, D.P. 2001a. Is freshwater quality adequately defined by physico-chemical components? Results from two drought affected estuaries on the east coast of South Africa. Journal of Marine and Freshwater Research 52(3): 267-281.
- MacKay, C.F. & Cyrus, D.P. 2001b. Available information on macroinvertebrates of the Mhlathuze coastal lakes: setting the ecological reserve. African Journal of Aquatic Science 26: 85-98.
- MacKay, C.F., Cyrus, D.P. & Russell, K.-L. 2010. Macrobenthic invertebrate responses to prolonged drought in South Africa's largest estuarine lake complex. Estuarine, Coastal and Shelf Science 86: 553-567.
- MacKay, H.M. 1988. Water structures and circulation in the Sundays River estuary. MSc thesis, University of Port Elizabeth, Port Elizabeth.
- MacKay, H.M. 1993. The impact of urban runoff on the water quality of the Swartkops estuary: implications for water quality management. WRC Report KV 45/93: 217 pp.
- MacKay, H.M. 1994. Management of water quality in an urban estuary. PhD thesis, University of Port Elizabeth, Port Elizabeth.
- MacKay, H.M. & Schumann, E.H. 1990. Mixing and circulation in the Sundays River estuary, South Africa. Estuarine, Coastal and Shelf Science 31: 203-216.
- MacKay, H.M. & Schumann, E.H. 1991. Tidal and long-period water level variations in the Sundays River estuary, South Africa. South African Journal of Science 87: 597-600.
- Macnae, W. 1956a. The ecology of the plants and animals in the intertidal regions of the Swartkops estuary, near Port Elizabeth, South Africa. PhD thesis, University of Cape Town, Rondebosch.
- Macnae, W. 1956b. Aspects of life on muddy shores in South Africa. South African Journal of Science 53: 40-43.

- Macnae, W. 1957a. The ecology of the plants and animals in the intertidal regions of the Zwartkops estuary near Port Elizabeth, South Africa. Part 1. Journal of Ecology 45: 113-131.
- Macnae, W. 1957b. The ecology of the plants and animals in the intertidal regions of the Zwartkops estuary near Port Elizabeth, South Africa. Part 2. Journal of Ecology 45: 361-387.
- Macnae, W. 1963. Mangrove swamps in South Africa. Journal of Ecology 51: 1-25.
- Maggs, J.Q., Mann, B.Q. & van der Elst, R.P. 2012. Long-term trends in the recreational shore-fishery for elf *Pomatomus saltatrix* (Pomatomidae) along the KwaZulu-Natal coast, South Africa. African Journal of Marine Science 34(3): 401-410.
- Maine, C. 2012. The flocculation dynamics of cohesive sediments in the St Lucia and Mfolozi Estuaries, South Africa. MSc thesis, University of KwaZulu-Natal, Durban.
- Malan, D.E. 1982. The effects of Qatar light crude oil on the saltmarsh crab *Sesarma catenata* (Crustacea: Grapsidae) in the Swartkops estuary, Port Elizabeth, South Africa. MSc thesis, University of Port Elizabeth, Port Elizabeth.
- Malan, D.E. 1986. Effects of Qatar light crude oil on adult salt crab *Sesarma catenata* and implications in the field: respiration, oxygen diffusion and hypoxia. South African Journal of Marine Science 4: 265-275.
- Malan, D.E. 1990. Predicted effects of a hypothetical oil spill on the saltmarsh crab *Sesarma catenata*. Oil & Chemical Pollution 6: 137-159.
- Malan, D.E., Erasmus, T. & Baird, D. 1988. Aspects of *Sesarma catenata* (Grapsidae, Crustacea) burrows and its implications in the event of an oil spill. Estuarine, Coastal and Shelf Science 26: 95-104.
- Mander, M. 2001. The value of estuaries. In: Breen, C.M. & McKenzie, M. (eds), Managing Estuaries in South Africa. An introduction, pp. 2-9. Institute of Natural Resources, Pietermaritzburg.
- Manley, J.H. 1976. A methodology of environmental and recreational planning with special reference to the George-Knysna lakes region. Zambezia 4: 19-39.
- Mann, B.Q. 1993a. Who needs St Lucia's fish? Ichthos 39: 6.
- Mann, B.Q. 1993b. Fishing in St Lucia Let's look at the facts. Tight Lines (December): 16-17.
- Mann, B.Q. 1995. Fish by-catch in the St Lucia bait prawn fishery. Lammergeyer 43: 30-38.
- Mann, B.Q. 1996. Casting off conflict. A subsistence net fishery for Lake St Lucia. African Wildlife 50(1): 26-27.
- Mann, B.Q. & Pradervand, P. 2007. Declining catch per unit effort of an estuarine-dependent fish, *Rhabdosargus sarba* (Teleostei: Sparidae), in the marine environment following closure of the St Lucia estuarine system, South Africa. African Journal of Aquatic Science 32(2): 133-138.
- Mann, F.D. 1988. Biological nitrogen fixation (acetylene reduction) associated with bluegreen algal communities in the Mgeni Estuary mangrove swamp. MSc thesis, University of Natal, Durban.
- Mann, F.D. & Steinke, T.D. 1988. Photosynthetic and respiratory responses of the mangrove-associated red algae, *Bostrychia radicans* and *Caloglossa leprieurii*. South African Journal of Botany 54: 203-207.
- Mann, F.D. & Steinke, T.D. 1989. Biological nitrogen fixation (acetylene reduction) associated with blue-green algal (cynobacterial) communities in the Beachwood Mangrove Nature Researce. I. The effect of environmental factors on acetylene reduction activity. South African Journal of Botany 55: 438-446.
- Mann, F.D. & Steinke, T.D. 1992. Biological nitrogen fixation (acetylene reduction) associated with decomposing *Avicennia* leaves in the Beachwood Mangrove Nature Researce. South African Journal of Botany 58: 533-536.

- Mann, F.D. & Steinke, T.D. 1993. Biological nitrogen fixation (acetylene reduction) associated with blue-green algal (cynobacterial) communities in the Beachwood Mangrove Nature Reserve. II. Seasonal variation in acetylene reduction activity. South African Journal of Botany 59: 1-8.
- Mann-Lang, J. 1997. St Lucia and Kosi Bay estuarine angling: catch details. Tight Lines January Edition: 9-11.
- Maponya, P. 2004. Development of a model for knowledge auditing in the Eastern Cape Estuaries with special reference to the Tyolomnqa Estuary. MIS, University of KwaZulu-Natal, Pietermaritzburg.
- Maponya, P.M. & Ngulube, P. 2007. The state of estuarine knowledge of the communities of the Tyolomnqa Estuary in the Eastern Cape, South Africa. South African Journal of Libraries and Information Science 73(1): 75-83.
- Marais, J.F.K. 1976. The nutritional ecology of mullets in the Swartkops estuary. PhD thesis, University of Port Elizabeth, Port Elizabeth.
- Marais, J.F.K. 1977-79. Visse van die Swartkopsriviermonding. 1. Mugil cephalus 2. Liza dumerili 3. Liza richardsoni 4. Liza tricuspidens 5. Pomadasys commersonni 6. Lichia amia 7. Lithognathus lithognathus. The Eastern Cape Naturalist No. 60-66.
- Marais, J.F.K. 1978. Routine oxygen consumption of *Mugil cephalus*, *Liza dumerili* and *L. richardsoni* at different temperatures and salinities. Marine Biology 50: 9-16.
- Marais, J.F.K. 1980. Aspects of food intake, food selection, and alimentary canal morphology of *Mugil cephalus* (Linnaeus, 1958), *Liza tricuspidens* (Smith, 1935), *L. richardsoni* (Smith, 1846), and *L. dumerili* (Steindachner, 1869). Journal of Experimental Marine Biology and Ecology 44: 193-209.
- Marais, J.F.K. 1981. Seasonal abundance, distribution and catch per unit effort using gill-nets, of fishes in the Sundays estuary. South African Journal of Zoology 16: 144-150.
- Marais, J.F.K. 1982. The effects of river flooding on the fish populations of two eastern Cape estuaries. South African Journal of Zoology 17: 96-104.
- Marais, J.F.K. 1983a. Seasonal abundance, distribution and catch per unit effort of fishes in the Krom estuary, South Africa. South African Journal of Zoology 18: 96-102.
- Marais, J.F.K. 1983b. Fish abundance and distribution in the Gamtoos estuary with notes on the effects of floods. South African Journal of Zoology 18: 103-109.
- Marais, J.F.K. 1984. Feeding ecology of major carnivorous fish from four eastern Cape estuaries. South African Journal of Zoology 19: 210-223.
- Marais, J.F.K. 1985. Some factors influencing the size of fishes caught in gill nets in eastern Cape estuaries. Fisheries Research 3: 251-261.
- Marais, J.F.K. 1988. Some factors that influence fish abundance in South African estuaries. South African Journal of Marine Science 6: 67-77.
- Marais, J.F.K. 1990. Body composition of ten migrants and one freshwater fish species caught in estuaries of the eastern Cape, South Africa. South African Journal of Marine Science 9: 135-140.
- Marais, J.F.K. & Baird, D. 1980a. Analysis of anglers catch data from the Swartkops estuary. South African Journal of Zoology 15: 61-65.
- Marais, J.F.K. & Baird, D. 1980b. Seasonal abundance, distribution, and catch per unit effort of fishes in the Swartkops estuary. South African Journal of Zoology 15: 66-71.
- Marais, J.F.K. & Erasmus, T. 1977a. Body composition of *Mugil cephalus*, *Liza dumerili*, *Liza richardsoni* and *Liza tricuspidens* (Teleostei: Mugilidae) caught in the Swartkops estuary. Aquaculture 10: 75-86.
- Marais, J.F.K. & Erasmus, T. 1977b. Chemical composition of alimentary canal contents of mullet (Teleostei: Mugilidae) caught in the Swartkops estuary near Port Elizabeth, South Africa. Aquaculture 10: 263-273.

- Marais, J.F.K. & Prinsloo, J.F. 1980. Species composition and catch per unit effort of fishes in four Transkeian estuaries. Unpublished report, Zoology Department, University of Transkei, Umtata.
- Marais, J.F.K. & Venter, D.J.L. 1991. Changes in body composition associated with growth and reproduction in *Galeichthys feliceps* (Teleostei: Ariidae). South African Journal of Marine Science 10: 149-157.
- Marais, J.F.K. & Winter, P.E.D. 1988. Factors that determine fish abundance in Eastern Cape estuaries. In: Bruton, M.N. & Gess, F.W. (eds), Towards an Environmental Plan for the Eastern Cape. Rhodes University, Grahamstown.
- Maree, B. 2000. Structure and status of the intertidal wetlands of the Knysna Estuary. Transactions of the Royal Society of South Africa 55(2): 163-176.
- Maree, R.C., Whitfield, A.K. & Booth, A.J. 2000. Effect of water temperature on the biogeography of South African estuarine fish species associated with the subtropical/warm temperate subtraction zone. South African Journal of Science 96, 184-188.
- Maree, R.C., Whitfield, A.K. & Quinn, N.W. 2003. Prioritization of South African estuaries based on their potential importance to estuarine-associated fish species. Water Research Commission Report No. TT 203/03: 56 pp.
- Marine Reserves Task Group. 1997. Towards a new policy on marine protected areas for South Africa. South African Network for Coastal and Oceanic Research, Occasional Report No. 2: 127 pp.
- Marker, M.E. 2000. A descriptive account of sand movement in the Knysna Estuary. Transactions of the Royal Society of South Africa 55(2): 129-139.
- Marker, M.E. & Miller, D.E. 1993. A Mid-Holocene high stand of the sea at Knysna. South African Journal of Science 89: 100-101.
- Maro, A. 2013. Modelling hydrological responses to land use and climate change: The Mfolozi catchment. MSc thesis, University of KwaZulu-Natal, Durban.
- Marshall, D.J., Perissinotto, R., Nozais, C., Haines, C.-J. & Proches, S. 2001. Occurrence of the astigmatid mite *Tyrophagus* in the estuarine environment. Journal of the Marine Biological Association 81: 889-890.
- Marshall, D.J., Perissinotto, R. & Holley, J.-F. 2003. Respiratory responses of the mysid *Gastrosaccus brevifissura* (Peracarida: Mysidacea), in relation to body size, temperature and salinity. Comparative Biochemistry and Physiology Part A 134: 257-266.
- Martin, A.K. 1987. Comparison of sedimentation rates in the Natal valley, south-west Indian Ocean, with modern sediment yields of rivers on the east coast of southern Africa. South African Journal of Science 83: 716-724.
- Martin, A.P. 1984. Non-waders on the Swartkops estuary. Bee-eater 35: 28-29.
- Martin, A.P. 1991a. Feeding ecology of birds on the Swartkops estuary, South Africa. PhD thesis, University of Port Elizabeth, Port Elizabeth.
- Martin, A.P. 1991b. Numbers and feeding habits of birds on the Swartkops estuary. The Naturalist 35(2): 27-31.
- Martin, A.P. & Baird, D. 1987. Seasonal abundance and distribution of birds on the Swartkops estuary. Ostrich 58: 122-134.
- Martin, A.P. & Baird, D. 1988. Management plan for a proposed nature reserve in the Swartkops valley, Port Elizabeth. Unpublished report to the South African Nature Foundation: 68 pp.
- Martin, A.P., von Korff, J. & Watt, L. 2000. Abundance and distribution of waterbirds on the Knysna Estuary. Transactions of the Royal Society of South Africa 55(2): 215-222.

- Martin, A.R.H. 1962. Evidence relating to the Quarternary history of the Wilderness lakes. Transactions of the Geological Society of South Africa 65: 19-42.
- Martin, T.J. 1983. The biology of Ambassidae (Cuvier)(Teleostei) in Natal estuaries. PhD thesis, University of Natal, Pietermaritzburg.
- Martin, T.J. 1988. Interaction of salinity and temperature as a mechanism for spatial separation of three co-existing species of Ambassidae (Cuvier)(Teleostei) in estuaries on the south-east coast of Africa. Journal of Fish Biology 33 (Supplement A): 9-15.
- Martin, T.J. 1989. Niche separation in *Ambassis* (Pisces: Perciformes) species co-existing in estuaries of south-east Africa. Journal of Fish Biology 35 (Supplement A): 321-328.
- Martin, T.J. 1990. Osmoregulation in three species of Ambassidae (Osteichthyes: Perciformes) from estuaries in Natal. South African Journal of Zoology 25: 229-234.
- Martin, T.J. & Blaber, S.J.M. 1983. The feeding ecology of Ambassidae (Osteichthyes: Perciformes) in Natal estuaries. South African Journal of Zoology 18: 353-362.
- Martin, T.J. & Blaber, S.J.M. 1984. Morphology and histology of the alimentary tracts of Ambassidae (Cuvier)(Teleostei) in relation to feeding. Journal of Morphology 182: 295-305.
- Martin, T.J., Cyrus, D.P. & Forbes, A.T. 1992. Episodic events: the effects of cyclonic flushing on the ichthyoplankton of St Lucia estuary on the southeast coast of Africa. Netherlands Journal of Sea Research 30: 273-278.
- Martin, T.J. & Heemstra, P.C. 1988. Identification of *Ambassis* species (Pisces: Perciformes, Ambassidae) from South Africa. South African Journal of Zoology 23: 7-12.
- Mason, T.R. & Wright, C.I. 1989. Management proposals for the St Lucia Estuary mouth. Department of Geology & Applied Geology, University of Natal, Special Report No. 3: 16 pp.
- Mason, T.R. & Wright, C.I. 1992. A pilot study of the sedimentology and dynamics of the Mfolozi Estuary, Zululand. Department of Geology & Applied Geology, University of Natal, Special Report: 24 pp.
- Masson, H.L. 1975. Diatoms in estuaries. The Eastern Cape Naturalist No. 56: 11-13.
- Masson, H. & Marais, J.F.K. 1975. Stomach content analyses of mullet from the Swartkops estuary. Zoologica Africana 10: 193-207.
- Mastenbroek, W.K. 2002. Fish and macro-invertebrate migration through a fishway on the Nhlabane Estuary in KwaZulu-Natal, South Africa. MSc thesis, University of Natal, Durban. 83 pp.
- Mather, A.A., Garland, G.G. & Stretch, D.D. 2009. Southern African sea levels: corrections, influences and trends. African Journal of Marine Science 31(2): 145-156.
- Mather, A.A., Stretch, D.D. & Garland, G.G. 2011. Predicting extreme wave run-up on natural beaches for coastal planning & management. Coastal Engineering Journal 53(2): 1-23.
- Mather, A.A., Stretch, D.D. & Maro, A.Z. 2013. Climate change impacts. In: Perissinotto, R., Stretch, D. & Taylor, R. (eds), Ecology and Conservation of Estuarine Ecosystems: Lake St Lucia as a Global Model. Cambridge University Press, Cambridge, UK.
- Matthews, M.W., Bernard, S. & Winter, K. 2010. Remote sensing of cyanobacteria-dominant algal blooms and water quality parameters in Zeekoevlei, a small hypertrophic lake, using MERIS. Remote Sensing of Environment 114(9): 2070-2087.
- Matthews, M.W., Bernard, S. & Robertson, L. 2012. An algorithm for detecting trophic status (chlorophyll-*a*), cyanobacterial-dominance, surface scums and floating vegetation in inland and coastal waters. Remote Sensing of Environment 124: 637-652.

- Mbande, S. 2003. Fishes of the Mngazi and Mngazana estuaries, with particular emphasis on the community structure and primary carbon sources. MSc thesis, Rhodes University, Grahamstown. 97 pp.
- Mbande, S., Froneman, W. & Whitfield, A.K. 2004. The primary carbon sources utilised by fishes in the Mngazi and Mngazana estuaries, South Africa: a preliminary assessment. African Journal of Aquatic Science 29(2): 195-204.
- Mbande, S., Whitfield, A.K. & Cowley, P.D. 2005. The ichthyofaunal composition of the Mngazi and Mngazana estuaries: a comparative study. Smithiana Bulletin 4: 1-20.
- Mazure, H.G.F. & Branch, G.M. 1979. A primary analysis of bacterial numbers and biomass in Langebaan Lagoon. Transactions of the Royal Society of South Africa 44(1):43-54.
- McClurg, T.P. 1979. The effects of some pollutants on *Penaeus indicus* (Crustacea: Penaeidea: Penaeidea) with particular reference to Richards Bay. MSc thesis, University of Natal, Durban.
- McClurg, T.P., Connell, A.D., Gardner, B.D., Stanton, R.C., Engelbrecht, E., Delport, J.A., Butler, A.C. & Sibbald, R.R. 1982. I. Monitoring survey of Richards Bay harbour and sanctuary December 1981. Section A. Marine Pollution. NIWR/CSIR Durban, Seventh Annual Report, pp. 1-2 & 2 figures and 4 tables.
- McCord, M.E. & Lamberth, S.J. 2009. Catching and tracking the world's largest Zambezi (bull) shark *Carcharinus leucas* in the Breede Estuary, South Africa: the first 43 hours. African Journal of Marine Science 31(1): 107-111.
- McCormick, S., Cooper, J.A.G. & Mason, T.R. 1992. Fluvial sediment yield to the Natal coast: a review. Southern African Journal of Aquatic Sciences 18: 74-88.
- McFarlane, G. 1970. Some aspects of osmoregulation in some marine and estuarine crabs. MSc thesis, University of Natal, Pietermaritzburg.
- McGill, G. 1980. Evaluating the effectiveness of the Mfolozi-St Lucia link by numerical modelling. University of the Witwatersrand, Hydrological Research Unit Report No. 3/80.
- McGill, G. 1982. The effects of Mkuze irrigation abstractions on St Lucia lake salinity. University of the Witwatersrand, Hydrological Research Unit Report No. 716/2036.
- McGwynne, L., Turpie, J., van Niekerk, L., Breen, C., Carter, A., Hay, D., Hosking, S., Maswime, T., McKenzie, M., Mitchell, S., Sihlophe, N., Schonegevel, L., Taljaard, S. & Wood, A. 2007. Profiling estuary management in integrated development planning in South Africa with particular reference to the Eastern Cape Province. WRC Report 1485/1/07.
- McKenzie, M. 2001. Policy and law. In: Breen, C.M. & McKenzie, M. (eds), Managing Estuaries in South Africa. An introduction, pp. 50-61. Institute of Natural Resources, Pietermaritzburg.
- McLachlan, A. 1972. Studies on burrowing bivalves in the Zwartkops estuary. MSc thesis, University of Port Elizabeth, Port Elizabeth.
- McLachlan, A. 1974. Notes on the biology of some estuarine bivalves. Zoologica Africana 9: 15-34.
- McLachlan, A. 1975. The burrowing fauna of the Swartkops estuary. Zwartkops Trust, Port Elizabeth.
- McLachlan, A. & Erasmus, T. 1974. Temperature tolerances and osmoregulation in some estuarine bivalves. Zoologica Africana 9: 1-14.
- McLachlan, A. & Grindley, J.R. 1974. Distribution of macrobenthic fauna of soft substrata in Swartkops estuary with observations on the effects of floods. Zoologica Africana 9: 147-160.
- Mercer, H.G. 1976. Fresh water from the Umfolozi River: Engineering implications. In: Heydorn, A.E.F. (ed.), Proceedings of the St Lucia Scientific Advisory Council Workshop Meeting Charters Creek 15-17 February 1976. Paper 23: 9 pp. Natal Parks, Game and Fish Preservation Board, Pietermaritzburg.

- Mehl, J.A.P. 1973. Ecology, osmoregulation and reproductive biology of the white steenbras *Lithognathus lithognathus* (Teleostei: Sparidae). Zoologica Africana 8: 157-230.
- Meineke, E.N. 1960. Floods in the south-eastern coastal area, May 1959. Transactions of the South African Institution of Civil Engineers 2: 191-199.
- Melville-Smith, R. 1978. Aspects of the ecology of fish larvae in the Swartkops estuary, Port Elizabeth. MSc thesis, University of Port Elizabeth, Port Elizabeth.
- Melville-Smith, R. 1981. The ichthyoplankton of the Kromme River estuary. South African Journal of Zoology 16: 71-72.
- Melville-Smith, R. & Baird, D. 1980. Abundance, distribution and species composition of fish larvae in the Swartkops estuary. South African Journal of Zoology 15: 72-78.
- Melville-Smith, R., Baird, D. & Wooldridge, T. 1981. The utilization of tidal currents by the larvae of an estuarine fish. South African Journal of Zoology 16: 10-13.
- Mesher, C.S. 2005. Population structure, physiology and feeding ecology of the mysid *Mesopodopsis* wooldridgei (Whittmann) in a large permanently open estuary. MSc thesis, Rhodes University, Grahamstown.
- Meyer, R., Eglington, B.M. & McCarthy, M.J. 1993. Further investigation of the geology and geohydrology of the dune cordon on the eastern shores of Lake St Lucia. CSIR Report EMAP-C-93032.
- Midgley, D.G. 1982. Engineering investigation of amelorative measures. St Lucia Research Review: Natal Parks Board: 13 pp.
- Millard, N.A.H. 1950. On a collection of sessile barnacles from the Knysna estuary, South Africa. Transactions of the Royal Society of South Africa. 32(3): 265-272.
- Millard, N.A.H. & Broekhuysen, G.J. 1970. The ecology of South African estuaries. Part 10. St Lucia. A second report. Zoologica Africana 5: 277-307.
- Millard, N.A.H. & Harrison, A.D. 1954. The ecology of South African estuaries. Part 5: Richards Bay. Transactions of the Royal Society of South Africa 34: 157-179.
- Millard, N.A.H. & Scott, K.M.F. 1954. The ecology of South African estuaries. Part 6: Milnerton estuary and the Diep river, Cape. Transactions of the Royal Society of South Africa 34: 279-324.
- Miller, D.E. 1990. A southern African Late Quaternary sea-level curve. South African Journal of Science 86: 456-458.
- Minne, C. 2003. Diatoms as indicators of water quality in estuaries: A preliminary study. MSc thesis, Nelson Mandela Metropolitan University, Port Elizabeth.
- Miranda, N.A.F. 2012. Ecophysiology and population dynamics of the alien invasive gastropod *Tarebia granifera* in the iSimangaliso Wetland Park, South Africa. PhD thesis, University of KwaZulu-Natal, Durban: 74 pp.
- Miranda, N.A.F. & Perissinotto, R. 2012. Stable isotope study of invasive benthic invertebrate diets in the coastal lakes of iSimangaliso Wetland Park, South Africa. PloS ONE 7 (2, e31897): 1-12.
- Miranda, N.A.F., Perissinotto, R. & Appleton, C. 2010. Salinity and temperature tolerance of the invasive gastropod *Tarebia granifera*. South African Journal of Science 106: 55-61.
- Miranda, N.A.F., Perissinotto, R. & Appleton, C.C. 2011a. Feeding dynamics of the invasive gastropod *Tarebia granifera* in coastal and estuarine lakes of northern KwaZulu-Natal, South Africa. Estuarine, Coastal and Shelf Science 91: 442-449.

- Miranda, N.A.F., Perissinotto, R. & Appleton, C.C. 2011b. Population structure of an invasive parthenogenetic gastropod in coastal lakes and estuaries of northern KwaZulu-Natal, South Africa. PloS ONE 6(8, e24337): 1-8.
- Mlangeni, M.M. 2007. Valuing water inflows into the Swartkops, Kariega, Mngazi and Mngazana estuaries in the Eastern Cape. MCom thesis, Nelson Mandela Metro University, Port Elizabeth.
- Moes, J. 1979. 'n Wiskundige model vir die bepaling van stabiliteit van getymondings aan sediment kuste. MSc thesis, University of Stellenbosch, Stellenbosch: 395 pp.
- Moll, E.J. 1970. St Lucia's mangroves. Natal Wildlife 11(3): 10-12.
- Moll, E.J. 1972. Beachwood mangroves die. Natal Wildlife 13(2): 5-6.
- Moll, E.J. 1978. How secure is the ecology of the Kosi system? Lammergeyer 24: 44-47.
- Moll, E.J., Ward, C.J., Steinke, T.D. & Cooper, K.H. 1971. Our mangroves threatened. African Wildlife 25(3): 103-107.
- Moll, E.J. & Werger, M.J.A. 1978. Mangrove communities. In: Werger, M.J.A. & van Bruggen, A.C. (eds), Biogeography and ecology of southern Africa. Junk, The Hague.
- Montoya-Maya, P.H. & Strydom, N.A. 2009a. Description of larval fish composition, abundance and distribution in nine south and west coast estuaries of South Africa. African Zoology 44(1): 75-92.
- Montoya-Maya, P.H. & Strydom, N.A. 2009b. Zooplankton composition, abundance and distribution in selected south and west coast estuaries in South Africa. African Journal of Aquatic Science 34(2): 147-157.
- Morant, P.D. 1981. Wetland classification: a review of existing wetland classification systems and their applicability in southern Africa. MSc thesis, University of Cape Town, Cape Town: 180pp.
- Morant, P.D. 1983. Wetland classification: towards an approach for southern Africa. Journal of the Limnological Society of southern Africa 9: 76-84.
- Morant, P.D. 1983. Report No. 20: Groot Brak (CMS 3). In: Heydorn, A.E.F. & Grindley, J.R. (eds), Estuaries of the Cape. Part II. Synopses of Available Information on Individual Systems. CSIR Research Report No. 419: 51 pp.
- Morant, P.D. 1984. Report No. 26: Olifants (CW 10). In: Heydorn, A.E.F. & Grindley, J.R. (eds), Estuaries of the Cape. Part II. Synopses of Available Information on Individual Systems. CSIR Research Report No. 425: 54 pp.
- Morant, P.D. 1987. Attempted piscivory and piracy of waders by Hartlaubs gulls *Larus hartlaubii* at the Uilkraals estuary. Cormorant 15: 96-97.
- Morant, P.D. 1991. The estuaries of False Bay. Transactions of the Royal Society of South Africa 47: 629-640.
- Morant, P.D. & Bickerton, I.B. 1983. Report No. 19: Groot (Wes)(CMS 23) and Sout (CMS 22). In: Heydorn, A.E.F. & Grindley, J.R. (eds), Estuaries of the Cape. Part II. Synopses of Available Information on Individual Systems. CSIR Research Report No. 418: 54 pp.
- Morant, P.D. & Grindley, J.R. 1982. Report No. 14: Sand (CSW 4). In: Heydorn, A.E.F. & Grindley, J.R. (eds), Estuaries of the Cape. Part II. Synopses of Available Information on Individual Systems. CSIR Research Report No. 413: 70 pp.
- Morant, P.D. & O'Callaghan, M. 1990. Some observations on the impact of the March 1988 flood on the biota of the Orange River mouth. Transactions of the Royal Society of South Africa 47: 295-305.
- Morant, P.D. & Quinn, N.W. 1999. Influence of Man and management of South African estuaries. In: Allanson, B.R. & Baird, D. (eds), Estuaries of South Africa, pp. 289-320. Cambridge University Press, Cambridge.

- Mosia, L.N. 2003. Knowledge sharing and distribution in an open system: a case study of the Eastern Cape Estuaries Management Programme. MSc thesis, University of KwaZulu-Natal, Pietermaritzburg.
- Mosia, L.N. & Ngulube, P. 2005. Managing the collective intelligence of local communities for the sustainable utilisation of estuaries in the Eastern Cape, South Africa. South African Journal of Libraries and Information Science 71(2): 175-186.
- Muir, D. & Perissinotto, R. 2011. A persistent phytoplankton bloom in Lake St Lucia (iSimangaliso Wetland Park, South Africa) caused by a cyanobacterium closely associated to the genus *Cyanothece* (Synechococcaceae, Chroococcales). Applied and Environmental Microbiology 77(17): 5888-5896.
- Mundree, S. 2001. Dynamics of the microphytobenthic community of a temporarily-open estuary: Mdloti, KwaZulu-Natal. MSc thesis, University of Durban-Westville, Durban. 126 pp.
- Mundree, S., Perissinotto, R. & Nozais, C. 2003. Seasonal variations in the vertical distribution of benthic microalgae in the upper sediment of the Mdloti Estuary, South Africa. Botanica Marina 46: 323-331.
- Munnik, V. 1993. Scramble for paradise. Part 2. The fish kraals and death lists of Kosi Bay. New Ground No. 12: 10-14.
- Mzimela, H.M. 2001. Bio-accumulation of metals in mullet from the Mhlatuze estuary and effects of Cu and Pr on the uptake kinetics, haematology and acid-base balance of *Liza dumerili*. MSc thesis, University of Zululand, KwaDlangezwa.
- Mzimela, H.M., Wepener, V. & Cyrus, D.P. 2002. The sublethal effects of copper and lead on the haematology and acid base balance of the groovy mullet, *Liza dumerili*. African Journal of Aquatic Science 27(1): 39-46.
- Mzimela, H.M., Wepener, V. & Cyrus, D.P. 2003. Seasonal variation of selected metals in sediment, water and tissues of the groovy mullet, *Liza dumerili* (Mugilidae) from Mhlathuze Estuary, South Africa. Marine Pollution Bulletin 46: 659-676.
- Naicker, D. 2007. The use of microphytobenthos (benthic algae) as an environmental indicator of past and present environmental conditions: a comparative study of Mnweni catchment and the St Lucia Estuary. MA thesis, University of KwaZulu-Natal, Durban.
- Naidoo, G. 1980. Mangrove soils of the Beachwood area, Durban. Journal of South African Botany 46: 293-304.
- Naidoo, G. 1983. Effects of flooding on leaf water potential and stomatal resistance in *Bruguiera gymnorrhiza* (L.) Lam. New Phytologist 93: 369-376.
- Naidoo, G. 1985. Effects of waterlogging and salinity on plant water relations and on the accumulation of solutes in three mangrove species. *Aquatic Botany* 22: 133-143.
- Naidoo, G. 1986. Responses of the mangrove, *Rhizophora mucronata* Lam. to high salinities and low osmotic potentials. South African Journal of Botany 52: 124-128.
- Naidoo, G. 1987. Effects of salinity and nitrogen on growth and plant water relations in the mangrove *Avicennia marina*. New Phytologist 107: 317-325.
- Naidoo, G. 1988. Seasonal plant water relations in a South African mangrove swamp. Aquatic Botany 33: 87-100.
- Naidoo, G. 1990. Effects of nitrate, ammonium and salinity on the growth of the mangrove *Bruguiera gymnorrhiza*. Aquatic Botany 38: 209-219.
- Naidoo, G., McKee, K.L. & Mendelssohn, I.A. 1992. Anatomical and metabolic responses to waterlogging and salinity in *Spartina alterniflora* and *S. patens*. American Journal of Botany 79: 765-770.
- Naidoo, G. & Mundree, S.G. 1993. Relationship between morphological and physiological responses to waterlogging and salinity in *Sporobolus virginicus* (L.) Kunth. Oecologia 93: 360-366.

- Naidoo, G. & Naicker, K. 1992. Seed germination in the coastal halophytes *Triglochin bulbosa* and *Triglochin striata*. Aquatic Botany 42: 217-229.
- Naidoo, G. & Naidoo, S. 1992. Waterlogging responses of *Sporobolus virginicus* (L.) Kunth. Oecologia 90: 445-450.
- Naidoo, G. & Naidoo, D.K. 1981. Field studies on diurnal leaf diffusive resistance of mangrove leaves at various soil moisture tensions and photosynthetic active radiation. Journal of South African Botany 47: 627-636.
- Naidoo, G. & Raiman, F. 1982. Some physical and chemical properties of mangrove soils at Isipingo and Mgeni, Natal. South African Journal of Botany 1: 85-90.
- Naidoo, G., Rogolla, H. & von Willert, D.J. 1997. Gas exchange responses of a mangrove species, *Avicennia marina*, to waterlogged and drained conditions. Hydrobiologia 352: 39-47.
- Naidoo, G. & Rughunanan, R. 1990. Salt tolerance in the succulent coastal halophyte, *Sarcocornia natalensis*. Journal of Experimental Botany 41: 497-502.
- Naidoo, Y., Naidoo, G. & Lawton, J.R. 1991. Further investigations of the secretory structures on the leaves of *Sporobolus virginicus*. Electron Microscope Society of Southern Africa 21: 133-134.
- Nanni, U.W. 1982. Land use in the St Lucia catchment. In: Taylor, R.H. (ed.), St Lucia Research Review, pp. 211-225. Natal Parks Board, Pietermaritzburg.
- Natal Parks Board. 1976a. Lake St Lucia flooded. Omgewing/Environment RSA 3(8): 3-4.
- Natal Parks Board. 1976b. Travelling pelicans of St Lucia. Omgewing/Environment RSA 3(10): 7-8.
- Natal Town and Regional Planning Commission. 1987. Rehabilitation of the Isipingo estuary and lagoon. Natal Town and Regional Planning Commission, Pietermaritzburg, Supplementary Report, Volume 25.
- Natal Working Group. 1981. An initial assessment of the use of LANDSAT imagery in land cover surveys at St Lucia and its environs. Natal Town and Regionals Planning Commission, ISBN 0 909232 210.
- National Research Institute for Oceanology. 1975a. The Umgeni estuary investigation: field studies. CSIR/NRIO Confidential Report C/SEA 75/1: 1-45.
- National Research Institute for Oceanology. 1975b. The Umgeni estuary investigation: model studies for the Durban Corporation. CSIR/NRIO Confidential Report C/SEA 75/12: 1-35.
- National Research Institute for Oceanology. 1977. Training of the Umzimkulu estuary mouth: a feasibility report. CSIR/NRIO Report C/SEA 7707: 1-8.
- National Research Institute for Oceanology. 1981a. Hydrological/hydraulic study of Natal estuaries: Data Report No. 1. Mtamvuna NS1. CSIR/NRIO Confidential Report: 1-18.
- National Research Institute for Oceanology. 1981b. Hydrological/hydraulic study of Natal estuaries: Data Report No. 5. Mzumbe NS26. CSIR/NRIO Confidential Report: 1-13.
- National Research Institute for Oceanology. 1981c. Hydrological/hydraulic study of Natal estuaries: Data Report No. 3. Mahlongwa NS41. CSIR/NRIO Confidential Report: 1-15.
- National Research Institute for Oceanology. 1981d. Hydrological/hydraulic study of Natal estuaries: Data Report No. 2. Zinkwasi NN10. CSIR/NRIO Confidential Report: 1-25.
- National Research Institute for Oceanology. 1981e. Hydrological/hydraulic study of Natal estuaries: 42nd steering committee meeting: Marine Disposal of Effluents and Estuarine Investigation Committee. CSIR/NRIO Memorandum 8115: 45 pp.
- National Research Institute for Oceanology. 1982a. Hydrological/hydraulic study of Natal estuaries: Data Report No. 10. Mkomazi NS43. CSIR/NRIO Confidential Report: 1-24.

- National Research Institute for Oceanology. 1982b. Hydrological/hydraulic study of Natal estuaries: Data Report No. 6. Lovu NS47. CSIR/NRIO Confidential Report: 1-13.
- National Research Institute for Oceanology. 1982c. Hydrological/hydraulic study of Natal estuaries: Data Report No. 7. Mgeni NN1. CSIR/NRIO Confidential Report: 1-13.
- National Research Institute for Oceanology. 1982d. Hydrological/hydraulic study of Natal estuaries: Data Report No. 9. Mdloti NN3. CSIR/NRIO Confidential Report: 1-12.
- National Research Institute for Oceanology. 1982e. Hydrological/hydraulic study of Natal estuaries: Data Report No. 8. Tongati NN4. CSIR/NRIO Confidential Report: 1-19.
- National Research Institute for Oceanology. 1982f. Hydrological/hydraulic study of Natal estuaries: Data Report No. 10. Mkomazi NS43. CSIR/NRIO Confidential Report No. 10.
- National Research Institute for Oceanology. 1983a. Hydrological/hydraulic study of Cape estuaries: The Sondags Estuary. CSIR/NRIO Memorandum 8303: 39 pp.
- National Research Institute for Oceanology. 1983b. Hydrological/hydraulic study of Natal estuaries: Data Report No. 14: Mtwalume NS 32. CSIR/NRIO Confidential Report D/8304.
- National Research Institute for Oceanology. 1983c. Hydrological/hydraulic study of Natal estuaries: Data Report No. 11. Mpambanyoni NS40. CSIR/NRIO Confidential Report: 1-26.
- National Research Institute for Oceanology. 1983d. Hydrological/hydraulic study of Natal estuaries: Data Report No. 13. Mhlali NN5. CSIR/NRIO Confidential Report: 1-25.
- National Research Institute for Oceanology. 1983e. Hydrological/hydraulic study of Natal estuaries: Data Report No. 12. Mvoti NN7. CSIR/NRIO Confidential Report: 1-23.
- National Research Institute for Oceanology. 1983f. Hydrological/hydraulic study of Natal estuaries: Data Report No. 16: Mdlotane NN 8. CSIR/NRIO Confidential Report D/8307.
- National Research Institute for Oceanology. 1983g. Hydrological/hydraulic study of Natal estuaries: Data Report No. 15: Nonoti NN 9. CSIR/NRIO Confidential Report D/8306.
- National Research Institute for Oceanology. 1984a. Hydrological/hydraulic study of Natal estuaries: Data Report No. 17: Mbizana NS 10. CSIR/NRIO Confidential Report D/8402.
- National Research Institute for Oceanology. 1984b. Hydrological/hydraulic study of Natal estuaries: Data Report No. 18: Mgababa NS 45. CSIR/NRIO Confidential Report D/8405.
- National Research Institute for Oceanology. 1984c. Hydrological/hydraulic study of Natal estuaries: Data Report Nos: 19 & 20/21: Mbokodweni NS 50 and Sipingo/Mlazi NS 51/52. CSIR/NRIO Confidential Report D/8408.
- National Research Institute for Oceanology. 1986a. Hydrological/hydraulic study of Natal estuaries: Data Report No 9 (Revised): Mdloti NN3. CSIR/NRIO Confidential Report D/8606.
- National Research Institute for Oceanology. 1986b. Basic physical geography hydro data for Natal estuaries. CSIR/NRIO Data Report D8607: 6 pp.
- National Research Institute for Oceanology. 1986c. Hydrological/hydraulic study of Natal estuaries: Data Report No: 22: Mpenjati NS 7. CSIR/NRIO Confidential Report D/8604.
- National Research Institute for Oceanology. 1986d. Hydrological/hydraulic study of Natal estuaries: Data Report No 24: Damba NS 23. CSIR/NRIO Confidential Report D/8608.
- National Research Institute for Oceanology. 1987a. Basic physical geography/hydro data for estuaries of the south-eastern Cape (CSE 1-59). CSIR/NRIO Data Report D/8703.

- National Research Institute for Oceanology. 1987b. Basic physical geography/hydro data for estuaries of the south-western Cape (CSW 1-26). CSIR/NRIO Data Report D/8802.
- National Research Institute for Oceanology. 1987c. Basic physical geography/hydro data for estuaries of the western Cape (CW 1-32). CSIR/NRIO Data Report D/8802.
- National Research Institute for Oceanology. 1987d. Hydrological/hydraulic study of Natal estuaries: Data Report No 25: Fafa NS34. CSIR/NRIO Confidential Report D/8702.
- National Research Institute for Oceanology, VISKOR. 1980. Knysna pleisierboot hawe uitvoorbaarheids ondersoek. Deel I en Deel II (aanhangsel). National Research Institute for Oceanology and VISKOR, Stellenbosch: 29 pp. + figs.
- Neethling, J. & Jubb, R.A. 1973. Fiddler crabs in the Kariega river estuary, Kenton-on-sea. Eastern Cape Naturalist No.45: 3.
- Neira, F.J., Beckley, L.E. & Whitfield, A.K. 1988. Larval development of the Cape silverside, *Atherina breviceps* Cuv. & Val., 1835 (Teleostei, Atherinidae) from southern Africa. South African Journal of Zoology 23: 176-183.
- Nel, A. 1980. Palmietrivier ekologiese impakstudie Volume I en II. Division of Special Tasks, Directorate of Water Affairs, Pretoria.
- Nel, H.A., Perissinotto, R. & Taylor, R.H. 2012. Diversity of bivalve molluscs in the St Lucia Estuary, with annotated and illustrated checklist. African Invertebrates 53(2): 503-525.
- Nel, H.A., Perissinotto, R., Taylor, R.H. & Carrasco, N.K. 2011. Salinity tolerance of the bivalve *Solen cylindraceus* (Hanley 1843)(Mollusca: Euheterodonta: Solenidae) in the St Lucia Estuary. African Invertebrates 52 (2): 575-586.
- Nel, J.L., Smith-Adao, L., Roux, D.J., Adams, J., Cambray, J.A., de Moor, F.C., Kleynhans, C.J., Kotze, I., Maree, G., Moolman, J., Schonegevel, L.Y., Smith, R.J. & Thirion, C. 2006. Conservation planning for river and estuarine biodiversity in the Fish-to-Tsitsikamma Water Management Area. WRC Report TT 280/06.
- Newman, B.K. 1993. Aspects of the biology and ecology of the estuarine circlanid isopod *Circlana fluviatilis* in two eastern Cape estuaries. MSc thesis, University of Port Elizabeth, Port Elizabeth.
- Newman, B.K., Wooldridge, T.H. & Cockroft, A.C. 2007. Aspects of the biology and ecology of the estuarine cirolanid isopod *Cirolana fluviatilis*. African Zoology 42(1): 12-22.
- Ngcobo, D., Sihlophe, N. & McKenzie, M. 2001. Local management of estuaries: An integrated approach in the Eastern Cape. SA Waterbulletin 27(6): 8-9.
- Ngqulana, S.G., Owen, R.K., Vivier, L. & Cyrus, D.P. 2010. Benthic faunal distribution and abundance in the Mfolozi-Msunduzi estuarine system, KwaZulu-Natal, South Africa. African Journal of Aquatic Science 35(2): 123-133.
- Nixon, A. 1975. Avifaunal additions to "The Swartkops Estuary" check list Bee-eater 26(2): 2-3.
- Njoya, N.S. 2003. Post-dam sediment dynamics below the Inanda Dam at the Mgeni Estuary, KwaZulu-Natal, South Africa. MSc thesis, University of KwaZulu-Natal, Durban.
- Noble, R.G. & Hemens, J. 1978. Inland water ecosystems in South Africa a review of research needs. South African National Scientific Programmes Report No. 34: 150 pp.
- Norton, O.B. 2005. The population structure of two estuarine fish species, *Atherina breviceps* and *Gilchristella aestuaria* along the southern African coastline. MSc thesis, Rhodes University, Grahamstown.
- Nozais, C., Perissinotto, R. & Mundree, S. 2001a. Annual cycle of microalgal biomass in a South African temporarily-open estuary: nutrient versus light limitation. Marine Ecology Progress Series 223: 39-48.

- Nozais, C., Perissinotto, R. & Tita, G. 2001b. Seasonal dynamics of meiofauna in a South African temporarily-open estuary (Mdloti Estuary, Indian Ocean). Estuarine, Coastal and Shelf Science 62: 325-338.
- Nsubuga, Y. N. 2004. Towards sustainable utilisation of the fishery resources of the Kowie Estuary, South Africa. MSc thesis, Rhodes University, Grahamstown.
- Ntlabati, M. 2003. Institutional arrangements for local estuary management. MSc thesis, University of Kwazulu-Natal, Pietermaritzburg.
- Numme, A.M. 2007. Stable isotopes of oxygen and hydrogen in the hydrological cycle of subtropical St Lucia, South Africa. MSc dissertation, Department of Plant and Environmental Sciences, Norwegian University of Life Sciences, Norway.
- O'Brien, G.C., Swemmer, R. & Wepener, V. 2009. Ecological integrity assessment of the fish assemblages of the Matigulu/Nyoni and Umvoti estuaries, KwaZulu-Natal, South Africa. African Journal of Aquatic Sciences 34: 293-302.
- O'Callaghan, M. 1990a. The ecology of the False Bay estuarine environments, Cape, South Africa. 1. The coastal vegetation. Bothalia 20: 105-112.
- O'Callaghan, M. 1990b. The ecology of the False Bay estuarine environments, Cape, South Africa. 2. Changes during the last fifty years. Bothalia 20: 113-122.
- O'Callaghan, M. 1994a. Saltmarshes of the Cape (South Africa): vegetation dynamics and interactions. PhD thesis, University of Stellenbosch, Stellenbosch.
- O'Callaghan, M. 1994b. The marsh vegetation of Kleinmond lagoon. Bothalia 24: 235-240.
- Olds, A.A., Smith, M.K.S., Weyl, O.L.F. & Russell, I.A. 2011. Invasive alien freshwater fishes in the Wilderness Lakes system, a wetland of international importance in the Western Cape Province, South Africa. African Zoology 46(1): 179-184.
- Oliff, W.D., Turner, W.D., Gardner, B.G. & Sharp, J.B. 1975. 5. The Umgeni estuary. (a) Sediment analysis as a means of characterising conditions in estuaries. CSIR Natal Annual Report pp. 297-312.
- Olivier, P.A.S. & van Niekerk, J.P. 1995. New morphological information on the parasitic copepod *Lernanthropus sarbae* Kensley & Grindley, 1973 (Copepoda: Lernanthropidae) from Lake St Lucia, South Africa, using scanning electron microscopy. Koedoe 38(2): 99-104.
- Orme, A.R. 1973. Barrier and lagoon systems along the Zululand coast, South Africa. In: Coates, R.D. (ed.), Coastal Geomorphology, pp. 181-217. State University of New York, Binghampton, New York.
- Orme, A.R. 1974. Estuarine sedimentation along the Natal coast, South Africa. Technical Report 5, Office of Naval Research, U.S.A.: 53 pp.
- Orme, A.R. 1975a. Ecological stress in a subtropical coastal lagoon: Lake St Lucia, Zululand. Geoscience and Management 12: 9-22.
- Orme, A.R. 1975b. Late Pleistocene channels and Flandrian sediments beneath Natal estuaries: a synthesis. Annals of the South African Museum 71: 77-85.
- Orr, K.K., Burgess, J.E. & Froneman, P.W. 2008. The effects of mouth phase and rainfall on the concentration of heavy metals in the sediment and water of selected Eastern Cape estuaries, South Africa. Water SA 34: 39-52.
- Orren, M.J., Eagle, G.A., Fricke, A.H., Greenwood, P.J., Henning, H.F. & Bartlett, P.D. 1981. Preliminary pollution surveys around the southwestern Cape coast Part 4. Salt River mouth, Table Bay. South African Journal of Science 77: 183-188.
- Owen, R.K. 1988. A preliminary investigation into the effects of beam trawling on the macrobenthos of the St Lucia narrows. BSc Honours Project, University of Natal, Durban.

- Owen, R.K. 1992. The effects of sediment disturbance on the macrobenthos of the St Lucia Narrows, Natal. MSc thesis, University of Natal, Durban.
- Owen, R.K. 1998/99. A comment on the status and distribution of the genus *Paratylodiplax* Serène (Brachyura: Oocypodidae) in southern Africa. Southern African Journal of Aquatic Sciences 24: 148-152.
- Owen, R.K. 2003. A short note on factors affecting the geographic distribution of the burrowing ocypodid crab, *Paratylodiplax blephariskios*: temperature, habitat and competition. African Journal of Aquatic Science 28(1): 57-60.
- Owen, R.K., Cyrus, D.P., Vivier, L. & Jerling, H.L. 2010. The potential for zoobenthic fauna dispersal into the St Lucia Estuary from the Mfolozi-Msunduzi estuarine system, KwaZulu-Natal, South Africa. African Journal of Aquatic Science 35(2): 135-140.
- Owen, R.K. & Forbes, A.T. 1997a. Salinity, floods and the infaunal macrobenthic community of the St Lucia estuary, KwaZulu-Natal, South Africa. Southern African Journal of Aquatic Sciences 23: 14-30.
- Owen, R.K. & Forbes, A.T. 1997b. Managing the St Lucia estuary messages from the mud. Southern African Journal of Aquatic Sciences 23: 114-118.
- Owen, R.K., Forbes, A.T., Cyrus, D.P. & Piper, S.E. 2000. Physical determinants of the distribution and abundance of the burrowing ocypodid crab *Paratylodiplax blephariskios* Stebbing in the St Lucia and Mhlathuze estuaries, KwaZulu-Natal, South Africa. African Journal of Aquatic Science 25: 23-32.
- Owen, R.K. & Forbes, A.T. 2002. Salinity tolerance of the burrowing ocypodid crab, *Paratylodiplax blephariskios*, in the St Lucia and Mhlathuze estuaries, KwaZulu-Natal, South Africa. African Journal of Aquatic Science 27(1): 21-29.
- Painter, D.W. 1966. Game fish in the Swartkops River. Eastern Cape Naturalist 28: 14-15.
- Palmer, C.G. 1980a. Some aspects of the biology of *Nassarius kraussianus* (Dunker) (Gastropoda: Prosobranchia: Nasseridae), in the Bushmans River estuary with particular reference to recolonization after floods. MSc thesis, Rhodes University, Grahamstown.
- Palmer, C. 1980b. An estuarine scavenger. The Eastern Cape Naturalist 24(3): 14-15.
- Palmer, R.M., Cowley, P.D. & Mann, B.Q. (eds) 2008. A century of linefish research in South Africa: Bibliography and review of research trends. SANCOR Occasional Report No. 6: 108 pp.
- Papadopoulos, I. 2003. Larval life history strategies of mangrove crabs in the Umlalazi Estuary. PhD thesis, University of Port Elizabeth, Port Elizabeth.
- Papadopoulos, I., Wooldridge, T.H. & Newman, B.K. 2002. Larval life-history strategies of sub-tropical southern African brachyuran crabs and implications for tidal inlet management. Wetlands Ecology and Management 10: 249-256.
- Papadopoulos, I., Newman, B.K., Schoeman, D.S. & Wooldridge, T.H. & 2002. Influence of salinity and temperature on the larval development of the crown crab, *Hymenosoma orbiculare* (Crustacea: Brachyura: Hymenosomatidae). African Journal of Aquatic Science 31(1): 43-52.
- Parker, D., Weyl, O.L.F. & Taraschewski, H. 2011. Invasion of a South African *Anguilla mossambica* (Anguillidae) population by the alien gill worm *Pseudodactylogyrus anguillae* (Monogenea). African Zoology 46(2): 371-377.
- Parkington, J.E. 1980. Report on archaeological research in the Verlore Vlei 1976-9. In: Verloren Vlei- a challenge to conservation, Symposium on Conservation at Verloren Vlei, September 1980, organised by the School of Environmental Studies and the Department of Archaeology, University of Cape Town, Cape Town: 33 pp.
- Parkinson, M.G. 2007. The breaching of temporary open/closed estuaries. MSc thesis, University of KwaZulu-Natal, Durban.

- Parkinson, M.G. & Stretch, D.D. 2007. Breaching timescales and peak outflows for perched, temporary open estuaries. Coastal Engineering Journal 49(3): 267-290.
- Paterson, A.W. 1995a. Preliminary observations on the ecology of the blackspotted electric ray. The Naturalist 39(1): 32-34.
- Paterson, A.W. 1995b. Torpedo fuscomaculata a real shocker! Ichthos 47: 23-25.
- Paterson, A.W. 1998. Aspects of the ecology of fishes associated with salt marshes and adjacent habitats in a temperate South African estuary. PhD thesis, Rhodes University, Grahamstown: 200 pp.
- Paterson, A.W. & Whitfield, A.K. 1996. The fishes associated with an intertidal salt marsh creek in the Kariega Estuary, South Africa. Transactions of the Royal Society of South Africa 51: 195-218.
- Paterson, A.W. & Whitfield, A.K. 1997. A stable carbon isotope study of the food-web in a freshwater-deprived South African estuary, with particular emphasis on the ichthyofauna. Estuarine, Coastal and Shelf Science 45: 705-715.
- Paterson, A.W. & Whitfield, A.K. 2000a. The ichthyofauna associated with an intertidal creek and adjacent eelgrass beds in the Kariega Estuary, South Africa. Environmental Biology of Fishes 58: 145-156.
- Paterson, A.W. & Whitfield, A.K. 2000b. Do shallow water habitats function as refugia for juvenile fishes? Estuarine, Coastal and Shelf Science 51: 359-364.
- Pattrick, P., Strydom, N.A. & Wooldridge, T.H. 2007. Composition, abundance, distribution and seasonality of larval fishes in the Mngazi Estuary, South Africa. African Journal of Aquatic Science 32(2): 113-123.
- Peak Practice. 2008a. Estuary Management Plan for the Diep Estuary. Unpublished report prepared for CapeNature and the C.A.P.E. Estuaries Management Programme by Peak Practice: 59 pp.
- Peak Practice. 2008b. Situation assessment for the Diep Estuary. Unpublished report prepared for CapeNature and the C.A.P.E. Estuaries Management Programme by Peak Practice: 67 pp.
- Pearce, M.W. 1997. Surface and groundwater hydrology of the Gamtoos Estuary and floodplain. PhD thesis, University of Port Elizabeth, Port Elizabeth.
- Pearce, M.W. & Schumann, E.H. 1997. The effect of land use on Gamtoos Estuary water quality. WRC Report No. 503/1/97: 1-170.
- Pederson, C., Everett, B.I., Fielding, P.J., Robertson, W.D. & Kyle, R. 2003. Subsistence utilization of the crab *Neosarmatium meinerti* in the Kosi Lakes ecosystem, KwaZulu-Natal, South Africa. African Zoology 38(1): 15-28.
- Pereyra Lago, R. 1986. Larval development of *Sesarma catenata* Ortman (Brachyura: Grapsidae) and behavioural responses of larvae to environmental stimuli in the Swartkops estuary. MSc thesis, University of Port Elizabeth, Port Elizabeth.
- Pereyra Lago, R. 1987. Larval development of *Sesarma catenata* Ortmann (Brachyura, Grapsidae, Sesarminae) reared in the laboratory. South African Journal of Zoology 22: 200-212.
- Pereyra Lago, R. 1988. Phototactic behaviour and the nature of the shadow response in larvae of the estuarine crab *Sesarma catenata*. South African Journal of Zoology 23: 150-154.
- Pereyra Lago, R. 1989. The larval development of the red crab *Sesarma meinerti* de Man (Brachyura: Grapsidae) reared in the laboratory. South African Journal of Zoology 24: 199-211.
- Pereyra Lago, R. 1993a. Tidal exchange of larvae of Sesarma catenata (Decapoda, Brachyura) in the Swartkops estuary, South Africa. South African Journal of Zoology 28: 182-191.
- Pereyra Lago, R. 1993b. The zoeal development of *Sesarma eulimene* de Man (Decapoda, Brachyura, Grapsidae), and identification of larvae of the genus *Sesarma* in South African waters. South African Journal of Zoology 28: 173-181.

- Perissinotto, R., Blair, A., Connell, A., Demetriades, N.T., Forbes, A.T., Harrison, T.D., Iyer, K., Joubert, M., Kibirige, I., Mundree, S., Simpson, H., Stretch, D., Thomas, C., Thwala, X. & Zietsman, I. 2004. Contributions to information requirements for the implementation of Resource Directed Measures for estuaries. Volume 2. Responses of the biological communities to flow variation and mouth state in two KwaZulu-Natal temporarily open/closed estuaries. WRC Report No. 1247: 166 pp.
- Perissinotto, R., Iyer, K. & Nozais, C. 2006. Response of microphytobenthos to flow and trophic variation in two South African temporarily-open estuaries. Botanica Marina 49: 10-22.
- Perissinotto, R., Nozais, C. & Kibirige, I. 2002. Spatio-temporal dynamics of phytoplankton and microphytobenthos in a South African temporarily-open estuary. Estuarine, Coastal and Shelf Science 55: 47-58.
- Perissinotto, R., Nozais, C., Kibirige, I. & Anandraj, A. 2003. Planktonic food webs and benthic-pelagic coupling in three South African temporarily-open estuaries. Acta Oecologica 24: 307-316.
- Perissinotto, R., Pillay, D. & Bate, G. 2010. Microalgal biomass in the St Lucia Estuary during the 2004 to 2007 drought period. Marine Ecology Progress Series 405: 147-161.
- Perissinotto, R., Stretch, D.D. & Taylor, R.H. 2013. Ecology and conservation of estuarine ecosystems: Lake St Lucia as a global model. Cambridge University Press, Cambridge, UK.
- Perissinotto, R., Stretch, D.D., Whitfield, A.K., Adams, J.B., Forbes, A.T. & Demetriades, N.T. 2010a. Ecosystem functioning of temporarily open/closed estuaries in South Africa. In: Crane, J.R. & Solomon, A.E. (ed.), Estuaries: Types, Movement Patterns and Climatical Impacts. Nova Science Publishers, New York, ISBN 978-1-60876-859-2.
- Perissinotto, R., Stretch, D.D., Whitfield, A.K., Adams, J.B., Forbes, A.T. & Demetriades, N.T. 2010b. Temporarily Open/closed Estuaries in South Africa. Nova Science Publishers, New York, 142 pp.
- Perissinotto, R., Walker, D.R., Webb, P., Wooldridge, T.H. & Bally, R. 2000. Relationships between zoo- and phytoplankton in a warm-temperate, semi-permanently closed estuary, South Africa. Estuarine, Coastal and Shelf Science 51: 1-11.
- Perissinotto, R. & Wooldridge, T. 1989. Short-term thermal effects of a power-generating plant on zooplankton in the Swartkops estuary, South Africa. Marine Ecology 10: 205-219.
- Perry, J.E. 1981-1988. Hydrological/hydraulic study of Natal estuaries. National Research Institute for Oceanology, Stellenbosch, Data Reports D8301-8307, 8402, 8405, 8408, 8504, 8604-8608, 8702.
- Perry, J.E. 1989. The impact of the September 1987 floods on the estuaries of Natal/Kwazulu: a hydrophotographic perspective. CSIR Research Report No. 640: 29 pp.
- Petersen, C.R. 2002. Rapid geomorphological change in an urban estuary: a case study of the Eerste River, Cape Town, South Africa. MSc thesis, University of Western Cape, Tygerberg.
- Phillips, A., Lambert, G., Granger, J.E. & Steinke, T.D. 1994. Horizontal zonation of epiphytic algae associated with *Avicennia marina* (Forssk.) Vierh. pneumatophores at Beachwood Mangroves Nature Reserve, Durban, South Africa. Botanica Marina 37: 567-576.
- Phillips, A., Lambert, G., Granger, J.E. & Steinke, T.D. 1996. Vertical zonation of epiphytic algae associated with *Avicennia marina* (Forssk.) Vierh. pneumatophores at Beachwood Mangroves Nature Reserve, Durban, South Africa. Botanica Marina 39: 167-175.
- Phleger, F.B. 1976. Holocene ecology in St Lucia lagoon, Zululand based on foraminifera. In: Heydorn, A.E.F. (ed.), Proceedings of the St Lucia Scientific Advisory Council Workshop Meeting Charters Creek 15-17 February 1976. Paper 8: 10 pp. Natal Parks, Game and Fish Preservation Board, Pietermaritzburg.
- Pierce, S.M. 1979. The contribution of *Spartina maritima* (Curtis) Fernald to the primary production of the Swartkops estuary. MSc thesis, Rhodes University, Grahamstown.

- Pierce, S.M. 1982. What is Spartina doing in our estuaries? South African Journal of Science 78: 229-230.
- Pierce, S.M. 1983. Estimation of the non-seasonal production of *Spartina maritima* (Curtis) Fernald in a South African estuary. Estuarine Coastal and Shelf Science 16: 241-254.
- Pike, T. 1968. Kosi Lake system fish survey. Natal Parks, Game and Fish Preservation Board: 9 pp.
- Pike, T. 1979. Fish survey of pans on the Umfolozi River floodplain. Internal Report, Natal Parks Board, Pietermaritzburg: 14 pp.
- Pillay, D., Branch, G.M. & Forbes, A.T. 2007a. Effects of *Callianassa kraussi* on microbial biofilms and recruitment of macrofauna: a novel hypothesis for adult–juvenile interactions. Marine Ecology Progress Series 347: 1-14.
- Pillay, D., Branch, G.M. & Forbes, A.T. 2007b. The influence of bioturbation by the sandprawn *Callianassa kraussi*on feeding and survival of the bivalve *Eumarcia paupercula* and the gastropod *Nassarius kraussianus*. Journal of Experimental Marine Biology and Ecology 344: 1-9.
- Pillay, D., Branch, G.M. & Forbes, A.T. 2007c. Experimental evidence for the effects of the thalassinidean sandprawn *Callianassa kraussi* on macrobenthic communities. Marine Biology 152:611-618.
- Pillay, D., Branch, G.M. & Forbes, A.T. 2008. Habitat change in an estuarine embayment: anthropogenic influences and a regime shift in biotic interactions. Marine Ecology Progress Series 370: 19-31.
- Pillay, D., Branch, G.M., Griffiths, C.L., Williams, C., & Prinsloo, A. 2010. Ecosystem change in a South African marine reserve (1960–2009): role of seagrass loss and anthropogenic disturbance. Marine Ecology Progress Series 415:35-48.
- Pillay, D., Branch, G.M. & Steyn, A. 2009. Complex effects of the gastropod *Assiminea globulus* on benthic community structure in a marine dominated lagoon. Journal of Experimental Marine Biology and Ecology 380: 47-52.
- Pillay, D. & Perissinotto, R. 2008. The benthic macrofauna of the St Lucia Estuary during the 2005 drought year. Estuarine, Coastal and Shelf Science 77: 35-46.
- Pillay, D. & Perissinotto R. 2009. Community structure of epibenthic meiofauna in the St Lucia estuarine lake (South Africa) during a drought phase. Estuarine, Coastal and Shelf Science 81: 94-104.
- Pillay, D., Williams, C. & Whitfield, A.K. 2012. Indirect effects of bioturbation by the burrowing prawn *Callichirus kraussi* on a benthic foraging fish, *Liza richardsonii*. Marine Ecology Progress Series 453: 151-158.
- Pillay, S. 1997. Sedimentology and dynamics of the Mfolozi and St Lucia estuaries, KwaZulu-Natal, South Africa. PhD thesis, University of KwaZulu-Natal, Durban.
- Pillay, S. & Webster, M. 1997. A qualitative study of the vegetation of the estuaries of the Durban Metropolitan area. CSIR East Coast Programme, Report JE 727.
- Pitman, W.V. 1980. Hydrology of the coastal lakes of Maputaland with special reference to St Lucia and Sibaya. In: Bruton, M.N. & Cooper, K.H. (eds), Studies on the Ecology of Maputaland, pp. 12-17. Rhodes University, Grahamstown and Wildlife Society, Durban.
- PLAN Associates. 1986. Port Alfred environmental impact assessment. Phase 1: Baseline data. Phase 2: Marina small craft harbour impacts. Documentation prepared by PLAN Associates for the Port Alfred Municipality.
- Plumstead, E.E. 1984. The occurrence and distribution of fish in selected Transkei estuaries. MSc thesis, University of Transkei, Umtata.
- Plumstead, E.E. 1990. Changes in ichthyofaunal diversity and abundance within the Mbashe estuary, Transkei, following construction of a river barrage. South African Journal of Marine Science 9: 399-407.

- Plumstead, E.E., Prinsloo, J.F. & Schoonbee, H.J. 1985. A survey of the fish fauna of Transkei estuaries. Part 1. Kei River estuary. South African Journal of Zoology 20: 213-220.
- Plumstead, E.E., Prinsloo, J.F. & Schoonbee, H.J. 1989a. A survey of the fish fauna of Transkei estuaries. Part 2: The Mbashe estuary. South African Journal of Zoology 24: 273-281.
- Plumstead, E.E., Prinsloo, J.F. & Schoonbee, H.J. 1989b. A survey of the fish fauna of Transkei estuaries. Part 3: The Mtata River estuary. South African Journal of Zoology 24: 282-289.
- Plumstead, E.E., Prinsloo, J.F. & Schoonbee, H.J. 1991. A survey of the fish fauna of Transkei estuaries. Part 4: The Mntafufu and Mzamba River estuaries. South African Journal of Zoology 26: 153-163.
- Pocock, M.A. 1955. Seaweeds of Swartkops estuary. South African Journal of Science 52: 73-75.
- Pooley, A.C. 1973. Notes on the ecology of the Lake St Lucia crocodile population. IUCN Supplementary Paper 41: 81-89.
- Pooley, A.C. 1975. New fish records for Ndumu Game Reserve. Lammergeyer No. 22: 50-51.
- Pooley, A.C. 1976. Observations on the Lake St Lucia crocodile population. In: Heydorn, A.E.F. (ed.), Proceedings of the St Lucia Scientific Advisory Council Workshop Meeting Charters Creek 15-17 February 1976. Paper 19: 9 pp, Natal Parks, Game and Fish Preservation Board, Pietermaritzburg.
- Pooley, A.C. 1982a. The ecology of the Nile crocodile *Crocodylus niloticus* in Zululand. MSc thesis, University of Natal, Pietermaritzburg.
- Pooley, A.C. 1982b. Further observation on the Nile crocodile *Crocodylus niloticus* in the St Lucia system. In: Taylor, R.H (ed.), St Lucia Research Review, pp. 144-161. Natal Parks Board, Pietermaritzburg.
- Pooley, A.C. & Forrest, G.W. 1972. Field observations on the effect of the salinization of Lake St Lucia on the crocodile population. Unpublished report, Natal Parks Board, Pietermaritzburg.
- Porter, R.N. & Forrest, G.W. 1974. First successful breeding of greater flamingo in Natal, South Africa. Lammergeyer 21:26-33.
- Porter, R.N. & Forrest, G.W. 1987. Military activity in the Greater St Lucia area, its effects on management, recreation and the environment. Unpublished report: pp. 8.
- Potter, I.C., Beckley, L.E., Whitfield, A.K. & Lenanton, R.C.J. 1990. Comparisons between the roles played by estuaries in the life cycles of fishes in temperate Western Australia and Southern Africa. Environmental Biology of Fishes 28: 143-178.
- Pradervand, P. 1999. An assessment of recreational angling in Eastern Cape estuaries. MSc thesis, University of Port Elizabeth, Port Elizabeth.
- Pradervand, P. & Baird, D. 2002. Assessment of the recreational line fishery in selected Eastern Cape estuaries: Trends in catches and effort. South African Journal of Marine Science 24: 87-101.
- Pradervand, P., Beckley, L.E., Mann, B.Q. & Radebe, P.V. 2003. Assessment of the linefishery in two urban estuarine systems in KwaZulu-Natal, South Africa. African Journal of Marine Science 25: 111-130.
- Pringle, J.J. 2011. Wind induced sediment re-suspension in a shallow lake. MScEng thesis, University of Kwazulu-Natal, Durban.
- Pringle, J.S. & Cooper, J. 1975. The palaearctic wader population of Langebaan Lagoon. Ostrich 46(3): 213-218.
- Prins, J.G. 1990. Assessment of environmental water requirement of the Orange River mouth. Department of Water Affairs Report No. V/D400/01/E001.
- Prins, J.G. 2002. Assessment of environmental water requirement of the Orange River mouth. Department of Water Affairs Report No. V/D400/01/E001.

- Purves, A. 2010. Sensitivity-value analysis and zonation process: False Bay Ecology Park (Rondevlei, Zeekoevlei, Cape Flats Waste Water Treatment Works and the Coastal Landfill Site). Biodiversity and Environmental Management Systems Branches of the Cape Town City Council, Reserve Sensitivity and Zonation Report Series: 52 pp.
- Puttick, G.M. 1977. Spatial and temporal variations in intertidal animal distribution in Langebaan lagoon, South Africa. Transactions of the Royal Society of South Africa 42: 403-440.
- Puttick, G.M. 1978. The diet of the curlew sandpiper at Langebaan Lagoon, South Africa. Ostrich 49(4):158-167.
- Puttick, G.M. 1980. Energy budgets of curlew sandpipers at Langebaan lagoon, South Africa. Estuarine and Coastal Marine Science 11: 207-215.
- Quick, A.J.R. & Harding, W.R. 1994. Management of a shallow estuarine lake for recreation and as a fish nursery: Zandvlei, Cape Town, South Africa. Water SA 20(4): 289-297.
- Quick, A.J.R. & Johansson, A.R. 1992. User assessment survey of a shallow freshwater lake, Zeekoevlei, Cape Town, with particular emphasis on water quality. Water SA 18(4): 247-254.
- Quinn, N.W. 1998. An integrated modelling approach to the management of freshwater inflow to South African estuaries. PhD thesis, University of KwaZulu-Natal, Durban.
- Quinn, N.W, Breen, C.M., Hearne, J.W. & Whitfield, A.K. 1998. Decision support systems for environmental management: A case study on estuary management. Orion 14(2):17-35.
- Quinn, N.W., Breen, C.M., Whitfield, A.K. & Hearne, J.W. 1999. An index for the management of South African estuaries for juvenile fish recruitment from the marine environment. Fisheries Management and Ecology 6: 421-436.
- Raiman, F. 1988. A comparative study of the plant ecology of three estuaries: Mgeni, Mhlanga and Mdloti. MSc thesis, University of Natal, Durban.
- Rajkaran, A. 2004. Loss of mangrove function as a result of harvesting in the Mngazana estuary. MSc thesis, Nelson Mandela Metropolitan University, Port Elizabeth.
- Rajkaran, A., Adams, J.B. & du Preez, D. 2004. A method for monitoring mangrove harvesting in the Mngazana estuary, South Africa. African Journal of Aquatic Science 29(1): 57-65.
- Rajkaran, A. & Adams, J.B. 2007. Mangrove litter production and carbon pools in the Mngazana estuary, South Africa. African Journal of Aquatic Science 32(1): 17-25.
- Rajkaran, A. & Adams, J.B. 2010. The implications of harvesting on the population structure and sediment characteristics of the mangroves at Mngazana Estuary, Eastern Cape, South Africa. Wetlands Ecology and Management 18(1): 79-89.
- Rajkaran, A. & Adams, J.B. 2011. Mangrove forests of northern KwaZulu-Natal: Sediment conditions and population structure of the largest mangrove forests in South Africa. Western Indian Ocean Journal of Marine Science 10(1): 25-38.
- Rajkaran, A.R. & Adams, J.B. 2012. The effect of environmental variables on mortality and growth of mangroves at Mngazana Estuary Eastern Cape, South Africa. Wetlands Ecology and Management 20: 297-312.
- Rajkaran, A., Adams, J.B. & Taylor, R. 2009. Historic and present state (2006) of mangroves in small estuaries from Mlalazi to Mtamvuna in Kwazulu-Natal, South Africa. Southern Forests 71(4): 287-296.
- Ramm, A.E.L. 1988. The community degradation index; a new method for assessing the deterioration of aquatic habitats. Water Research 22: 293-301.
- Ramm, A.E.L. 1990. Application of a community degradation index to South African estuaries. Water Research 24: 383-389.

- Ramm, A.E.L. 1992. Some aspects of the biogeochemistry of sulphur in Lake Mpungwini, southern Africa. Estuarine, Coastal and Shelf Science 34: 253-261.
- Ramm, A.E.L., Cerff, E.C. & Harrison, T.D. 1986. Natal Estuary Status Reports Nos 1-65, National Institute for Water Research, CSIR, Durban.
- Ramm, A.E.L., Cerff, E.C. & Harrison, T.D. 1987. Monitoring the recovery of a severely degraded coastal estuary. Journal of Shoreline Management 3: 1-9.
- Ramm, A.E.L., Cooper, J.A.G., Harrison, T.D. & Singh, R.A. 1994. The estuarine health index: a new approach to scientific information transfer. In: Uys, M.C. (ed.), Classification of Rivers, and Environmental Health Indicators, pp. 271-280. Water Research Commission Report No. TT 63/94.
- Ramm, A.E.L., Harrison, T.D. & Seillier, R. 1992. A waste load allocation assessment of the effects of a proposed expansion of the Kingsburgh sewage works (Illovu development project) on the Little Manzimtoti river and lagoon. Watertek Report No. EFES 92051201: 46 pp.
- Ratte, T.W. 1982. 'n Opname van die visbevolkings van die Breëriviermond. Bontebok No. 2: 13-18.
- Ratte, T.H. 1989. Population structure, production, growth, reproduction and the ecology of *Atherina breviceps* Valenciennes, 1935 (Pisces: Atherinidae) and *Gilchristella aestuaria* (Gilchrist, 1914) (Pisces: Clupeidae), from two southern Cape coastal lakes. PhD thesis, University of Port Elizabeth, Port Elizabeth.
- Read, G.H.L. 1982. An ecophysiological study of the effects of changes in salinity and temperature on the distribution of *Macrobrachium petersi* (Hilgendorf) in the Keiskamma River and estuary. PhD thesis, Rhodes University, Grahamstown: 177 pp.
- Read, G.H.L. 1983a. The effect of a dry and wet summer on the thermal and salinity structure of the middle and upper reaches of the Keiskamma estuary, Ciskei. Transactions of the Royal Society of South Africa 45: 45-62.
- Read, G.H.L. 1983b. Possible influence of high salinity and low temperature on the distribution of *Macrobranchium petersi* (Hilgendorf) (Crustacea:Caridea) along the south east coast of South Africa. Transactions of the Royal Society of South Africa 45: 35-44.
- Read, G.H.L. 1984. Intraspecific variation in the osmoregulatory capacity of larval, post larval, juvenile and adult *Macrobranchium petersi* (Hilgendorf). Comparative Biochemistry and Physiology 78: 501-506.
- Read, G.H.L. 1985a. Factors affecting the distribution and abundance of *Macrobranchium petersi* (Hilgendorf) in the Keiskamma river and estuary, South Africa. Estuarine, Coastal and Shelf Science 21: 313-324.
- Read, G.H.L. 1985b. Aspects of larval, post-larval and juvenile ecology of *Macrobranchium petersi* (Hilgendorf) in the Keiskamma estuary, South Africa. Estuarine, Coastal and Shelf Science 21: 501-510.
- Read, G.H.L. 1986. A surface response analysis of the role of salinity in the development of larval and post larval *Macrobranchium petersi* (Hilgendorf). Comparative Biochemistry and Physiology 84(a): 159-168.
- Read, G.H.L. & Whitfield, A.K. 1989. The response of *Grandidierella lignorum* (Barnard)(Crustacea: Amphipoda) to episodic flooding in three eastern Cape estuaries. South African Journal of Zoology 24: 99-105.
- Reavell, P.E. & Cyrus, D.P. 1989. Preliminary observations on the macrocrustacea of coastal lakes in the vicinity of Richards Bay, South Africa. Southern African Journal of Aquatic Sciences 15: 103-128.
- Reddering, J.S. 1980. What is an estuary? South African Journal of Science 76: 341.
- Reddering, J.S.V. 1981. The sedimentology of the Keurbooms estuary. MSc thesis, Department of Geology, University of Port Elizabeth, Port Elizabeth: 131 pp.

- Reddering, J.S.V. 1983. An inlet sequence produced by migration of a small microtidal inlet against longshore drift: the Keurbooms inlet, South Africa. Sedimentology 30: 201-218.
- Reddering, J.S.V. 1985. "X-area" and associated programmes: calculations for estuary dimensions. Department of Geology, University of Port Elizabeth, Port Elizabeth, ROSIE Report No. 11: 19 pp.
- Reddering, J.S.V. 1987. Subtidal occurrences of ladder-back ripples: their significance in paleo-environmental reconstruction. Sedimentology 34: 253-257.
- Reddering, J.S.V. 1988a. Coastal and catchment basin controls on estuary morphology of the south-eastern Cape coast South African Journal of Science 84: 154-157.
- Reddering, J.S.V. 1988b. Prediction of the effects of reduced river discharge of the estuaries of the south-eastern Cape Province, South Africa. South African Journal of Science 84: 726-730.
- Reddering, J.S.V. 1988c. Evidence for a mid-Holocene transgression, Keurbooms estuary, South Africa. Paleoecology of Africa 19: 79-86.
- Reddering, J.S.V. 1993. Proposed diversion of the course of the Sout River, Knysna. Geological Survey, Port Elizabeth, Unpublished report: 15 pp.
- Reddering, J.S.V. 1994. Supply of land-derived sediment and its dispersal in the Knysna estuary: an environmental appraisal. Council for Geoscience (formerly Geological Survey), Port Elizabeth, Report No. 1994-0024 (restricted).
- Reddering, J.S.V. & Esterhuysen, K. 1981a. The sedimentary ecology of the Swartkops estuary. University of Port Elizabeth, ROSIE Report No. 1: 1-111.
- Reddering, J.S.V. & Esterhuysen, K. 1981b. Sedimentation in the Bushmans estuary. University of Port Elizabeth, ROSIE Report No. 2: 1-42.
- Reddering, J.S.V. & Esterhuysen, K. 1981c. Sedimentation in the Sundays estuary. University of Port Elizabeth, ROSIE Report No. 3: 1-48.
- Reddering, J.S.V. & Esterhuysen, K. 1982. Fluvially dominated sedimentation in the Great Fish estuary. University of Port Elizabeth, ROSIE Report No. 4: 1-62.
- Reddering, J.S.V. & Esterhuysen, K. 1983a. Management proposals to counter undesirable sediment accumulation in the Keurbooms estuary. Transactions of the Geological Society of South Africa 86: 87-91.
- Reddering, J.S.V. & Esterhuysen, K. 1983b. Sedimentation in the Kromme estuary. University of Port Elizabeth, ROSIE Report No. 6: 1-92.
- Reddering, J.S.V. & Esterhuysen, K. 1984a. Sedimentation in the Gamtoos estuary. University of Port Elizabeth, ROSIE Report No. 7: 1-85.
- Reddering, J.S.V. & Esterhuysen, K. 1984b. Sedimentation in the Kabeljous estuary. University of Port Elizabeth, ROSIE Report No. 8: 1-42.
- Reddering, J.S.V. & Esterhuysen, K. 1984c. Sedimentation in the Knysna estuary. University of Port Elizabeth, ROSIE Report No. 9: 1-79.
- Reddering, J.S.V. & Esterhuysen, K. 1987a. Sediment dispersal in the Knysna estuary: environmental management considerations. South African Journal of Geology 90: 448-457.
- Reddering, J.S.V. & Esterhuysen, K. 1987b. The effects of river floods on sediment dispersal in small estuaries: a case study from East London. South African Journal of Geology 90: 458-470.
- Reddering, J.S.V. & Rust, I.C. 1990. Historical changes and sedimentary characteristics of southern African estuaries. South African Journal of Science 86: 425-428.

- Reddering, J.S.V. & Scarr, N.G. 1990a. The physical characteristics of the Gamtoos estuary. Institute for Coastal Research Report No. 23: 39 pp.
- Reddering, J.S.V. & Scarr, N.G. 1990b. Sediment dispersal in the Gamtoos estuary. Institute for Coastal Research Report No. 24: 35 pp.
- Reddy, P., James, N.C., Whitfield, A.K. & Cowley, P.D. 2011. Marine connectivity and fish length frequencies of selected species in two adjacent temporarily open/closed estuaries in the Eastern Cape Province, South Africa. African Zoology 46(2): 239-245.
- Richardson, N., Gordon, A.K., Muller, W.J, Pletschke, B.I. & Whitfield, A.K. 2010. The use of liver histopathology, lipid peroxidation and acetylcholinesterase assays as biomarkers of contaminant-induced stress in the Cape stumpnose *Rhabdosargus holubi* (Teleostei: Sparidae) from selected South African estuaries. Water SA 36(4): 407-415.
- Richardson, N., Gordon, A.K., Muller, W.J. & Whitfield, A.K. 2011. A weight-of-evidence approach to determine estuarine fish health using indicators from multiple levels of biological organization. Aquatic Conservation: Marine and Freshwater Ecosystems 21(5): 423–432.
- Richardson, N., Whitfield, A.K. & Paterson, A.W. 2006. The influence of selected environmental parameters on the distribution of the dominant demersal fishes in the Kariega Estuary channel, South Africa. African Zoology 41(1): 89-102.
- Richoux, N.B. & Froneman, P.W. 2007. Assessment of spatial variation in carbon utilization by benthic and pelagic invertebrates in a temperate South African estuary using stable isotope signatures. Estuarine, Coastal and Shelf Science 71: 545-558.
- Richoux, N.B. & Froneman, P.W. 2008. Trophic ecology of dominant zooplankton and macrofauna in a temperate and oligotrophic South African estuary: a fatty acid approach. Marine Ecology Progress Series 357: 121-137.
- Riddin, T. 1999. The botanical importance of the Nhlabane estuary. MSc thesis, Department of Botany, University of Port Elizabeth: 177 pp.
- Riddin, T. & Adams, J.B. 2008. Influence of mouth status and water level on the macrophytes in a small temporarily open/closed estuary. Estuarine, Coastal and Shelf Science 79: 86-92.
- Riddin, T. & Adams, J.B. 2009. The seed banks of two temporarily open/closed estuaries in South Africa. Aquatic Botany 90: 328-332.
- Riddin, T. & Adams, J.B. 2010. The effect of a storm surge event on the macrophytes of a temporarily open/closed estuary, South Africa. Estuarine, Coastal and Shelf Science 89: 119-123.
- Riddin, T & Adams, J.B. 2012. Predicting macrophyte states in a small temporarily open/closed estuary. Marine and Freshwater Research 63: 616-623.
- Robarts, R.D. 1976a. Primary productivity of the upper reaches of a South African estuary (Swartvlei). Journal of Experimental Marine Biology and Ecology 24: 93-102.
- Robarts, R.D. 1976b. A preliminary study of the uptake of dissolved organic compounds by the heterotrophic microbial populations of Swartvlei, South Africa. Transactions of the Rhodesian Scientific Association 57: 35-44.
- Robarts, R.D. 1979. Heterotrophic utilization of acetate and glucose in Swartvlei, South Africa. Journal of the Limnological Society of Southern Africa 5: 84-88.
- Robarts, R.D. & Allanson, B.R. 1977. Meromixis in the lake-like upper reaches of a South African estuary. Archiv für Hydrobiologie 80: 531-540.
- Robb, F., Davies, B.R., Cross, R., Kenyon, C. & Howard-Williams, C. 1979. Cellulolytic bacteria as primary colonizers of *Potamogeton pectinatus* L. (sago pond weed) from a brackish south-temperate coastal lake. Microbial Ecology 5: 167-177.

- Roberts, C.H. 1985. The ecological role of bacteria in the Bot River estuary. MSc thesis, University of Cape Town, Cape Town.
- Roberts, C.H., Branch, G.M. & Robb, F.T. 1985a. The effect of salinity and temperature variations on the bacterial population in the Bot River estuary. Transactions of the Royal Society of South Africa 45: 347-352.
- Roberts, C.H., Branch, G.M. & Robb, F.T. 1985b. The annual cycle of free-floating bacteria in the Bot River estuary. Transactions of the Royal Society of South Africa 45: 353-362.
- Roberts, C.P.R. & Pyke, P.D. 1984. Mfolozi floodplain: Ecological investigation: Final report to the Division of Planning Services, Department of Water Affairs: 32 pp.
- Roberts, M. 1992. Conservation status and habitat preference of Peringueyis leaf-toed gecko in the eastern Cape. The Naturalist 36(3): 15-16.
- Robertson, T.C. 1971. Special issue: Lake St Lucia. The Caltex Circle 12(2): 1-16.
- Robertson, T.C. 1977. Sciences last word on the fate of St Lucia. Veldtrust March Issue: 4-8.
- Robertson, H.G. 1981. Annual summer and winter fluctuations of Palaearctic and resident waders (Charadrii) at Langebaan lagoon, South Africa, 1975-1979. In: Cooper, J. (ed.), Proceedings of the Symposium on Birds of the Sea and Shore, pp. 335-345. African Seabird Group, Cape Town.
- Robertson, H.N. 1980. An assessment of the utility of Verlorenvlei water. Masters thesis, University of Cape Town.
- Robertson, W.D. 1984. Aspects of the ecology of the shrimp *Palaemon pacificus* (Stimpson)(Decapoda, Palaemonidae) in the Bushmans River estuary. MSc thesis, Rhodes University, Grahamstown: 79 pp.
- Robertson, W.D. 1987. Biology and ecology of the mangrove crab, *Scylla serrata* (Forskal). In: Bowmaker, A.P., van der Zee, D. & Ridder, J.H. (eds), Marine Research in Natal. South African National Scientific Programmes Report No. 139: 91-93.
- Robertson, W.D. 1989. Factors affecting catches of the crab *Scylla serrata* (Forskål)(Decapoda: Portunidae) in baited traps: soak time, time of day and accessibility of the bait. Estuarine, Coastal and Shelf Science 29: 533-547.
- Robertson, W.D. 1996. Abundance, population structure and size at maturity of *Scylla serrata* (Forskål) (Decapoda: Portunidae) in Eastern Cape estuaries, South Africa. South African Journal of Zoology 31: 177-185.
- Robertson, W.D. & Kruger, A. 1994. Size at maturity, mating and spawning in the portunid crab *Scylla serrata* (Forskål) in Natal, South Africa. Estuarine, Coastal and Shelf Science 29: 533-547.
- Robinson, G.A. & de Graaff, G. 1994. Marine protected areas of the Republic of South Africa. Council for the Environment, Pretoria: 203 pp.
- Robinson, T.B. & Griffiths, C.L. 2002. Invasion of Langebaan Lagoon, South Africa, by *Mytilus galloprovincialis* effects on natural communities. African Zoology 37(2): 151 158.
- Robinson, T.B., Griffiths, C.L., Branch, G.M. & Govender, A. 2007. The invasion and subsequent die-off of *Mytilus galloprovincialis* in Langebaan Lagoon, South Africa: effects on natural communities. Marine Biology 152(2): 225-232.
- Robson, T. 1949. Come with me to St Lucia and the lakes in Zululand. The South African Angler February Issue: 9.
- Rodriguez, F.D.G. 1993. The determination and distribution of microbenthic chlorophyll-a in selected south Cape estuaries. MSc thesis, University of Port Elizabeth, Port Elizabeth.

- Rogers, J. 1985. Geomorphology, offshore bathymetry and quaternary lithostratigraphy around the Bot River estuary. Transactions of the Royal Society of South Africa 45: 211-238.
- Rogers, J. 1986. Cenozoic geology of the southern coastal plain, particularly the area between the Kafferskuils and Gouritz estuaries. Paleoecology of Africa 17: 3-12.
- Rogers, K.H. 1974. The zonation of *Sporobolus virginicus* (L.) Kunth and *Dactyloctenium australe* Steud. on the northern shores of Lister Point, Lake St Lucia. Unpublished Report, Department of Botany, University of Natal, Pietermaritzburg: 59 pp.
- Romer, G.S. 1990. Surf zone fish community and species response to a wave energy gradient. Journal of Fish Biology 36: 279-287.
- Romer, G.S. & McLachlan, A. 1986. Mullet grazing on surf diatom accumulations. Journal of Fish Biology 28: 93-104.
- Rossouw, P.J. 1932. On the geology of Cape Seal, Briton-Keurbooms Estuary and environs. MSc thesis, University Stellenbosch, Stellenbosch.
- Rothman, M.D., Anderson, R.J., Boothroyd, C.J.T., Kemp, F.A., & Bolton, J.J. 2009. The gracilarioids in South Africa: long-term monitoring of a declining resource. Journal of Applied Phycology 21(1): 47-53.
- Rotmann, K.W.G.1990. Saldanha Bay, South Africa: recovery of *Gracilaria verrucosa* (Gracilariales, Rhodophyta). Hydrobiology 204/205: 325-330, 1990.
- Rowlands, B.W. 1983. The effects of recreational activities on aquatic avifauna. MSc thesis, University of Cape Town, Cape Town.
- Rudnick, J.G. 1986. Report on ecological conditions at Zeekoevlei during 1984. Scientific Services Branch, Cape Town City Council, Unpublished Report: 8 pp.
- Russell, I.A. 1994. Mass mortality of marine and estuarine fish in the Swartvlei and Wilderness lake systems, southern Cape. Southern African Journal of Aquatic Sciences 20: 93-96.
- Russell, I.A. 1996a. Fish abundance in the Wilderness and Swartvlei lake systems: changes relative to environmental factors. South African Journal of Zoology 31: 1-9.
- Russell, I.A. 1996b. Water quality in the Knysna estuary. Koedoe 39(1): 1-8.
- Russell, I.A. 2003. Changes in the distribution of emergent aquatic plants in a brackish South African estuarine-lake system. African Journal of Aquatic Science 28(2): 103-122.
- Rust, I.C. & Reddering, J.S.V. 1983. Sedimentology of the Keurbooms estuary and Robberg formation. In: Guidebook for SEDPLETT 83, a field seminar held at Plettenberg Bay in October, 1983. Department of Geology, University of Port Elizabeth, Port Elizabeth: 73 pp.
- Ryan, P.G., Cooper, J., Hockey, P.A.R. & Berruti, A. 1986. Waders (Charadrii) and other water birds on the coast and adjacent wetlands of Natal, 1980-81. Lammergeyer 36: 1-33.
- Ryan, P.G., Underhill, L.G., Cooper, J. & Waltner, M. 1988. Waders (Charadrii) and other waterbirds on the coast, adjacent wetlands and off-shore islands of the southwestern Cape Province, South Africa. Bontebok No. 6: 1-19.
- Sale, M.C. 2007. The value of freshwater inflows into the Kowie, Kromme and Nahoon estuaries. MCom thesis, Nelson Mandela Metropolitan University, Port Elizabeth.
- SANCOR 1983. The SANCOR Estuaries Programme 1982-1986. South African National Scientific Programmes Report No. 67: 43 pp.
- SANCOR 1984. Summary report on marine research 1983. South African National Scientific Programmes Report No. 80: 46 pp.

- SANCOR 1985. Summary report on marine research 1985. South African National Scientific Programmes Report No. 123: 52 pp.
- SANCOR 1988. Summary report on marine research 1987. South African National Scientific Programmes Report No. 148: 54 pp.
- SANCOR 1989. Survey of September 1987 Natal floods. South African National Scientific Programmes Report No. 164: 134 pp.
- SANCOR Secretariat. 1989. Survey of September 1987 Natal floods. South African National Scientific Programmes Report No. 164: 134 pp.
- Sandiford, L. 1984. Characterisation and aspects of the biology of the megalopa larvae of *Scylla serrata* (Forsskal) and *Varuna litterata* (Fabr.) in the St Lucia system. Unpublished Project, University of Natal, Durban: 17 pp.
- Sauermann, H.B. 1966. Hydraulic model study of St Lucia estuary. Transactions of the South African Institution of Civil Engineers 8(4): 126-134.
- Sauermann, H.B. 1967. Hydraulic model study of St Lucia estuary. Transactions of the South African Institution of Civil Engineers 9(6): 139-146.
- Scharler, U.M. 2000. Response of nutrient status and biotic communities to variable freshwater input regimes in Eastern Cape estuaries, South Africa, including a network analysis approach. PhD thesis, University of Port Elizabeth, Port Elizabeth.
- Scharler, U.M. 2012. Ecosystem development during open and closed phases of temporarily open/closed estuaries. Estuarine, Coastal and Shelf Science 108: 119-131.
- Scharler, U.M. & Baird, D. 2000. The effects of a single artificial freshwater release into the Kromme Estuary. 1:General description of the study area and physico-chemical responses. Water SA 26: 291-300.
- Scharler, U.M. & Baird, D. 2003a. The nutrient status of the agriculturally impacted Gamtoos Estuary, South Africa, with particular reference to the river-estuarine interface region (REI). Aquatic Conservation: Marine and Freshwater Ecosystems 13: 99-119.
- Scharler, U.M. & Baird, D. 2003b. The influence of catchment management on salinity, nutrient stochiometry and phytoplankton biomass of Eastern Cape estuaries, South Africa. Estuarine, Coastal and Shelf Science 56: 735-748.
- Scharler, U.M. & Baird, D. 2005a. A comparison of selected ecosystem attributes in three South African estuaries with different inflow regimes, using network analysis. Journal of Marine Systems 56: 283-308.
- Scharler, U.M. & Baird, D. 2005b. The filtering capacity of selected Eastern Cape estuaries. Water SA 31: 483-490.
- Scharler, U.M., Baird, D. & Winter, P.E.D. 1997. Diversity and productivity of biotic communities in relation to freshwater inputs in three Eastern Cape estuaries. WRC Report No. 463/1/98: 196 pp.
- Scharler, U.M. & Fath, B.D. 2012. Core network compartments: Relative importance of ecosystems players in moving energy through the system. In: Leipzig, G.R. Seppelt, A.A. Voinov, S. & Lange, D.B. (eds), Managing Resources of a Limited Planet, Proceedings of the 2012 International Congress on Environmental Modelling and Software, ISBN: 978-88-9035-742-8.
- Schils, T., De Clerck, O., Leliaert, F., Bolton, J. J. & Coppejans, E. 2005. The change in macroalgal assemblages through the Saldanha Bay/Langebaan Lagoon ecosystem (South Africa). Botanica Marina 44(3): 295–305.
- Schlacher, T. 1996. Bentho-pelagic crustacean fauna of upper estuarine regions. PhD thesis, University of Port Elizabeth, Port Elizabeth.

- Schlacher, T.A. & Wooldridge, T.H. 1994. Tidal influence on distribution and behaviour of the estuarine opossum shrimp, *Gastrosaccus brevifissura*. In: Dyer, K.R. & Orth, R.J. (eds), Changes in Fluxes in Estuaries: Implications from Science to Management, pp. 307-312. Olsen & Olsen, Fredensborg, Denmark.
- Schlacher, T.A. & Wooldridge, T.H. 1995. Small-scale distribution and variability of demersal zooplankton in a shallow, temperate estuary: tidal and depth effects on species-specific heterogeneity. Cahiers de Biologie Marine 36: 211-227.
- Schlacher, T.A. & Wooldridge, T.H. 1996a. Origin and trophic importance of detritus-evidence from stable isotopes in the benthos of a small, temperate estuary. Oecologia 106: 382-388.
- Schlacher, T.A. & Wooldridge, T.H. 1996b. Axial zonation patterns of subtidal macrozoobenthos in the Gamtoos estuary, South Africa. Estuaries 19: 680-696.
- Schlacher, T.A. & Wooldridge, T.H. 1996c. Patterns of selective predation by juvenile, benthivorous fish on estuarine macrofauna. Marine Biology 125: 241-247.
- Schlacher, T.A. & Wooldridge, T.H. 1996d. How accurately can retention of benthic macrofauna by a particular mesh size be predicted from body size of organisms? Hydrobiologia 323: 149-154.
- Schlacher, T.A. & Wooldridge, T.H. 1996e. How sieve mesh size affects sample estimates of estuarine benthic macrofauna. Journal of Experimental Marine Biological Ecological 201: 159-171.
- Schlacher, T.A. & Wooldridge, T.H. 1996f. Ecological responses to reductions in freshwater supply and quality in South Africa's estuaries: lessons for management and conservation. Journal of Coastal Conservation 2: 115-130.
- Schleyer, M.H. 1986a. Energy sources in estuarine water: the Siyaya catchment project. Oceanographic Research Institute, Durban, Unpublished report 40: 1-12.
- Schleyer, M.H. 1986b. Decomposition in estuarine ecosystems. Journal of the Limnological Society of Southern Africa 12: 90-98.
- Schleyer, M.H. & Roberts, G.A. 1987. Detritus cycling in a shallow coastal lagoon in Natal, South Africa. Journal of Experimental Marine Biology and Ecology 110: 27-40.
- Schleyer, M.H. & Wallace, J.H. 1986. Stomach contents of some shore-caught teleosts of Natal, South Africa. South African Journal of Zoology 21: 272-274.
- Schmidt, E.J. 1985. Controlling the sedimentation of our estuaries: the Umhlali River catchment project. Arena 8: 22-26.
- Schoonbee, H.J. 1962. An account of the hydrobiology of the Umgeni Estuary and Zeekoe River, with special reference to pollution. MSc thesis, Potchefstroom University, Potchefstroom.
- Schoonbee, H.J. 1963. The lower Umgeni at Durban: a report on estuarine pollution. CSIR Special Report W23: 1-42.
- Schramm, M. 1989. Some trypanorhynch tapeworms found in marine fish. The Naturalist 33(1): 22-26.
- Schramm, M. 1991. *Grillotia perelica* (Cestoda: Trypanorhyncha) plerocercoids in mullet (Pisces: Mugilidae) from estuaries in Transkei, southern Africa. South African Journal of Marine Science 11: 169-178.
- Schulze, R.E., Scott, D.F., Ashton, P.J. & Silberbauer, M. 1988. River flows and estuaries surface water hydrology. South African National Scientific Programmes report No. 157: 183-200.
- Schumann, E.H. 2000. Oceanic exchanges and temperature variability in the Knysna Estuary. Transactions of the Royal Society of South Africa 55(2): 123-128.
- Schumann, E. 2001. Estuarine sedimentation in South Africa. SA Waterbulletin 27(6): 13.

- Schumann, E.H. 2009. The Berg Estuary: water structures and dynamics. Transactions of the Royal Society of South Africa 64(2): 164-180.
- Schumann, E.H. & Brink, K.H. 2009. Tidal and subtidal water level fluctuations in the Berg Estuary. Transactions of the Royal Society of South Africa 64(2): 181-188.
- Schumann, E.H., Gray, R.R.W. & Shone, R.W. 2001. Tidal flow structures and sedimentation in the lower Kowie estuary, Port Alfred, South Africa. Transactions of the Royal Society of South Africa 56: 11-24.
- Schumann, E.H., Largier, J.L. & Slinger, J.H. 1999. Estuarine hydrodynamics. In: Allanson, B.R. & Baird, D. (eds), Estuaries of South Africa, pp. 27-52. Cambridge University Press, Cambridge.
- Schumann, E.H. & Pearce, M.W. 1997. Freshwater inflow and estuarine variability in the Gamtoos estuary, South Africa. Estuaries 20: 124-133.
- Schumann, E.H. & de Meillon, L. 1993. Hydrology of the St Francis Bay marina, South Africa. Transactions of the Royal Society of South Africa 48: 323-337.
- Schumann, G.C. & Bate, G.C.. 2009. Response of the microalgae to changes in freshwater flow in the Berg Estuary, southern Africa. Transactions of the Royal Society of South Africa 64(2): 189-203.
- Scott, K.M.F. 1954. Notes on the birds of the Diep River and Rietvlei. Ostrich 25: 25-31.
- Scott, K.M.F., Harrison, A.D. & Macnae, W. 1952. The ecology of South African estuaries. Part 2: the Klein River estuary, Hermanus, Cape. Transactions of the Royal Society of South Africa 33: 282-331.
- Seagrief, S.C. 1976. The colonization of estuarine canals by seaweeds at Sea Vista. Eastern Cape Naturalist 59: 10-12.
- Seaman, M.T. & van As, J.G. 1998. The environmental status of the Orange River mouth as reflected by the fish community. WRC Report No. 505/1/98: 73 pp.
- Shackleton, L. 1993. A management perspective of marine and coastal research carried out in South Africa 1975-1991. Department of Environment Affairs, Pretoria: 44 pp.
- Shannon, L.V. & Stander, G.H. 1977. Physical and chemical characteristics of water in Saldanha Bay and Langebaan lagoon. Transactions of the Royal Society of South Africa 42: 441-459.
- Shaw, G.A. 2007. Rehabilitation of the Orange River Mouth salt marsh: seed, wind and sediment characteristics. MSc thesis, Nelson Mandela Metropolitan University, Port Elizabeth.
- Shaw, G.A., Adams, J.B. & Bornman, T.G. 2008. Sediment characteristics and seed bank structure as indicators of the potential rehabilitation of the Orange River estuary salt marsh. Journal of Arid Environments 72(6): 1097-1109.
- Sheel, K. 1976. Report on the investigation into Zeekoevlei, Rondevlei and Princessvlei. Cape Town City Council, Unpublished Report.
- Sheppard, J.N., James, N.C., Whitfield, A.K. & Cowley, P.D. 2011. What role do beds of submerged aquatic macrophytes play in structuring estuarine fish assemblages? Lessons from a warm-temperate South African estuary. Estuarine, Coastal and Shelf Science 95: 145-155.
- Sheppard, J.N., Whitfield, A.K., Hill, J. & Cowley, P.D. 2012. Effects of altered submerged macrophyte bed cover on the omnivorous Cape stumpnose *Rhabdosargus holubi*. Journal of Fish Biology 80: 705-712.
- Shewell, E.L. 1950. Birds of the Gamtoos estuary. Ostrich 21:97-102.
- Siebert, T. & Branch, G.M. 2005a. Influences of biological interactions between *Zostera capensis* and *Callianassa kraussi* on community composition and functioning within eelgrass beds and sandflats. African Journal of Marine Science 27: 345-356.

- Siebert, T. & Branch, G.M. 2005b. Interactions between *Zostera capensis*, *Callianassa kraussi* and *Upogebia africana*: deductions from field surveys in Langebaan Lagoon, South Africa. African Journal of Marine Science 27: 357-373.
- Siebert, T. & Branch, G.M. 2006. Ecosystem engineers: interactions between eelgrass *Zostera capensis* and the sandprawn *Callianassa kraussi* and their indirect effects on the mudprawn *Upogebia africana*. Journal of Experimental Marine Biology and Ecology 338: 253-270.
- Siebert, T. & Branch, G.M. 2007. Influences of biological interactions on community structure within seagrass beds and sandprawn-dominated sandflats. Journal of Experimental Marine Biology and Ecology 340: 11-24.
- Siegfried, W.R. 1978. Estuaries, ecology and conservation in South Africa. South African Journal of Science 74: 406-407.
- Siegfried, W.R. 1981. The estuarine avifauna of southern Africa. In: Day, J.H. (ed.), Estuarine Ecology with Particular Reference to Southern Africa, pp. 223-250. A.A. Balkema, Cape Town.
- Silberbauer, M.J. 1981. A study of phosphorus dynamics in the main basin of Swartvlei, September-December 1980. MSc Limnology Project Report, Department of Zoology & Entomology, Rhodes University: 52 pp.
- Silberbauer, M.J. 1982. Phosphorous dynamics in the monimolimnion of Swartvlei. Journal of the Limnological Society of Southern Africa. 8: 54-60.
- Simpson, E.A. 2003. The role of sulphate-reducing bacteria in Mercury-contaminated estuarine sediments: a case study of Durban Bay. MTech thesis, Durban Technicon, Durban.
- Sinclair, S.A., Lane, S.B. & Grindley, J.R. 1986. Report No. 32: Verlorenvlei (CW 13). In: Heydorn, A.E.F. & Morant, P.D. (eds), Estuaries of the Cape. Part II. Synopses of Available Information on Individual Systems. CSIR Research Report No. 431: 95 pp.
- Singh, N. & Steinke, T.D. 1992. Colonization of decomposing leaves *Bruguiera gymnorrhiza* (Rhizophoraceae) by fungi, and *in vitro* cellulytic activity of the isolates. South African Journal of Botany 58: 525-529.
- Singh, N., Steinke, T.D. & Lawton, J.R. 1991. Morphological changes and the associated fungal colonization during decomposition of leaves of a mangrove, *Bruguiera gymnorrhiza* (Rhizophoraceae). South African Journal of Botany 57: 151-155.
- Singh, S. 2009. The zooplankton of the St Lucia Estuary during the drought year 2005. MSc thesis, University of KwaZulu-Natal, Durban: 79 pp.
- Skelton, E.E. 1993. Larval development and larval dynamics of *Paratylodiplax edwardsii* in the Gamtoos estuary, Eastern Cape. MSc thesis, University of Port Elizabeth, Port Elizabeth.
- Skelton, P.H., Whitfield, A.K. & James, N.P.E. 1989. Distribution and diversity of Mkuze swamp fishes during a summer flood. Southern African Journal of Aquatic Sciences 15: 50-66.
- Skibbe, E. 1991. Impact assessment of the sewage effluent at Zeekoevlei, False Bay. Transactions of the Royal Society of South Africa 47(4/5): 717-730.
- Skillicorn, N.D. 2007. Mapping the Mngazana estuary using three dimensional terrain modelling for the future analysis of zooplankton communities. MSc thesis. Nelson Mandela Metropolitan University, Port Elizabeth.
- Skinner, T. 2005. Determination of microphytobenthic biomass and community structure in a temporarily open/closed estuary under different mouth conditions. MSc thesis, Nelson Mandela Metropolitan University, Port Elizabeth.
- Skinner, T., Adams, J.B. & Gama, P.T. 2006. The effect of mouth opening on biomass and community structure of microphytobenthos in a small oligotrophic estuary. Estuarine, Coastal and Shelf Science 70: 161-168.

- Slinger, J.H. 1990. The potential for freshwater extraction from the Olifants estuary. CSIR Research Report 690: 16 pp. + Appendix.
- Slinger, J.H. 1996. Modelling of the physical dynamics of estuaries for management purposes. PhD thesis, University of Natal, Pietermaritzburg.
- Slinger, J.H. 2000. Decision support for the conservation and management of estuaries. Final report of the predictive capability sub-project of the co-ordinated research programme. Water Research Commission Report No. 577/2/00: 136 pp.
- Slinger, J.H. & Breen, C.M. 1995. Integrated research into estuarine management. Water Science and Technology 32: 79-86.
- Slinger, J.H. & Largier, J.L. 1990. The evolution of thermocline structure in a closed estuary. Southern African Journal of Aquatic Sciences 16: 60-77.
- Slinger, J.H. & Taljaard, S. 1994. Preliminary investigation of seasonality in the Great Berg estuary. Water SA 20: 279-288.
- Slinger, J.H., Taljaard, S. & Largier, J.L. 1994. Changes in estuarine water quality in response to a freshwater flow event. In: Dyer, K.R. & Orth, R.J. (eds), Changes in Fluxes in Estuaries: Implications from Science to Management, pp. 51-56. Olsen & Olsen, Fredensborg, Denmark.
- Slinger, J.H., Taljaard, S., Rossouw, M. & Huizinga, P. 1998. Water quality modelling of estuaries. WRC Report No. 664/1/98.
- Smakhtin, V.U. 2004. Simulating the hydrology and mouth conditions of small, temporarily closed/open estuaries. Wetlands 24 (1): 123-132.
- Smale, M.J. & Kok, H.M. 1983. The occurrence and feeding of *Pomatomus saltatrix* (elf) and *Lichia amia* (leervis) juveniles in two Cape south coast estuaries. South African Journal of Zoology 18: 337-342.
- Smith, M.M. 1981. The seahorse of the Knysna lagoon. African Wildlife 35(6): 5-7.
- Smith, M.M.& Heemstra, P.C. (eds) 1990. Smiths' Sea Fishes. Southern Book Publishers, Johannesburg: 1047 pp.
- Snow, G.C. 1999. Structure and dynamics of microalgae in the Gamtoos estuary. MSc thesis, Department of Botany, University of Port Elizabeth: 104 pp.
- Snow, G.C. 2007. Contributions to the use of microalgae in estuarine freshwater reserve determinations. PhD thesis, Nelson Mandela Metro University, Port Elizabeth.
- Snow, G.C. & Adams, J.B. 2006. Response of microalgae in the Kromme estuary to managed freshwater inputs. Water SA 32: 71-80.
- Snow, G.C. & Adams, J.B. 2007. Relating microalgal spatial patterns to flow, mouth and nutrient status in the temporarily open/closed Mngazi estuary, South Africa. Marine and Freshwater Research 58(9): 1032-1043.
- Snow, G.C., Adams, J.B. & Bate, G.C. 2000a. Effect of river flow on estuarine microalgal biomass and distribution. Estuarine, Coastal and Shelf Science 51, 255-266.
- Snow, G.C., Bate, G.C. & Adams, J.B. 2000b. The effects of a single artificial freshwater release into the Kromme Estuary. 2: Microalgal response. Water SA 26: 301-310.
- Snow, G.C. & Taljaard, S. 2007. Water quality in South African temporarily open/closed estuaries: a conceptual model. African Journal of Aquatic Science 32(2): 99-111.
- Sogayisa, L.P. 2001. Effects of catchment area degradation on the benthic macrofauna of nine estuaries in the Eastern Cape, South Africa. MSc thesis, University of Fort Hare, Alice.

- Sowman, M.R. 1988. Socio-economic factors affecting estuarine degradation: a case study of the Kafferkuils River. University of Cape Town, Environmental Evaluation Unit Report No. 4/88/27.
- Sowman, M.R. 1990a. Summary report on the recreation carrying capacity of the Kromme estuary. Environmental Evaluation Unit, University of Cape Town, EEU Report 10/90/55: 5 pp.
- Sowman, M.R. 1990b. Environmental evaluation procedure for coastal developments in South Africa. Ocean & Shoreline Management 14: 133-150.
- Sowman, M.R. & Fuggle, R.F. 1985. Assessment of the recreational carrying capacity of the Kromme River estuary. University of Cape Town, Environmental Evaluation Unit Report No. 3/85/4: 52 pp.
- Sowman, M. & Fuggle, R.F. 1989. An approach to determining water surface zoning systems. The case of the Kromme estuary. Journal of Town and Regional Planning 22: 13-19.
- Sowman, M.R. & Glazewski, J.I. 1987. New coastal zone regulations: a step forward? SAIPA Journal of Public Administration 22: 73-78.
- Starfield, A.M., Farm, B.P. & Taylor, R.H. 1989. A rule-based ecological model for the management of an estuarine lake. Ecological Modelling 46: 107-119.
- Stauth, R.B. 1987. Socio-economic evaluations of estuarine usage. Masters thesis, University of Cape Town, Rondebosch.
- Steinke, T.D. 1972a. Further observations on the distribution of mangroves in the Eastern Cape Province. South African Journal of Botany 38: 165-178.
- Steinke, T.D. 1972b. Mangroves. Veld & Flora 2(3): 47-49.
- Steinke, T.D. 1975. Some factors affecting dispersal and establishment of propagules of *Avicennia marina* (Forsk.) Vierh. Proceedings of an International Symposium on Mangrove Biology and Management, Hawaii 2: 402-414.
- Steinke, T.D. 1979. Apparent transpirational rhythms of *Avicennia marina* (Forsk.) Vierh. at Inhaca Island, Mozambique. Journal of South African Botany 45: 133-138.
- Steinke, T.D. 1986a. Mangroves of the East London area. The Naturalist 30(2): 50-53.
- Steinke, T.D. 1986b. A preliminary study of buoyancy behaviour in *Avicennia marina* propagules. South African Journal of Botany 52: 559-565.
- Steinke, T.D. 1988. Vegetative and floral phenology of three mangroves in Mgeni Estuary. South African Journal of Botany 54: 97-102.
- Steinke, T.D. 1995. A general review of the mangroves of South Africa. In: Cowan, G.I (ed.), Wetlands of South Africa, pp. 53-73. Department of Environmental Affairs and Tourism, Pretoria.
- Steinke, T.D. 1999. Mangroves in South African estuaries. In: Allanson, B.R. & Baird, D. (eds), Estuaries of South Africa, pp. 119-140. Cambridge University Press, Cambridge.
- Steinke, T.D., Barnabas, A.D. & Somaru, R. 1990. Structural changes and associated microbial activity accompanying decomposition of mangrove leaves in Mgeni Estuary. South African Journal of Botany 56: 39-48.
- Steinke, T.D. & Charles, L.M. 1984. Productivity and phenology of *Avicennia marina* (Forsk.) Vierh. and *Bruguiera gymnorrhiza* (L.) Lam. In: Teas, H.J. (ed.), Biology and Ecology of Mangroves. W. Junk, The Hague.
- Steinke, T.D. & Charles, L.M. 1986a. *In vitro* rates of decomposition of leaves of the mangrove *Bruguiera gymnorrhiza* as affected by temperature and salinity. South African Journal of Botany 52: 39-42.

- Steinke, T.D. & Charles, L.M. 1986b. Litter production by mangroves. I: Mgeni Estuary. South African Journal of Botany 52: 552-558.
- Steinke, T.D. & Charles, L.M. 1987. The utilization of storage compounds during early growth of *Avicennia marina* seedlings under laboratory and field conditions. South African Journal of Botany 53: 271-275.
- Steinke, T.D., Holland, A.J. & Singh, Y. 1993. Leaching losses during decomposition of mangrove leaf litter. South African Journal of Botany 59: 21-25.
- Steinke, T.D. & Jones, E.B.G. 1993. Marine and mangrove fungi from the Indian Ocean coast of South Africa. South African Journal of Botany 59: 385-390.
- Steinke, T.D. & Naidoo, Y. 1990. Biomass of algae epiphytic on pneumatophores of the mangrove, *Avicennia marina*, in the St Lucia estuary. South African Journal of Botany 56: 226-232.
- Steinke, T.D. & Naidoo, Y. 1991. Respiration and net photosynthesis of cotyledons during establishment and early growth of propagules of the mangrove, *Avicennia marina*, at three temperatures. South African Journal of Botany 57: 171-174.
- Steinke, T.D., Naidoo, G. & Charles, L.M. 1983. Degradation of mangrove leaf and stem tissue *in situ* in Mgeni estuary, South Africa. In: Teas, H.J. (ed.), Biology and Ecology of Mangroves. W. Junk, The Hague.
- Steinke, T.D. & Rajh, A. 1995. Vegetative and floral phenology of the mangrove, *Ceriops tagal*, with observations on the reproductive behaviour of *Lumnitzera racemosa*, in the Mgeni Estuary. South African Journal of Botany 61: 240-244.
- Steinke, T.D., Rajh, A. & Holland, A.J. 1993. The feeding behaviour of the red mangrove crab, *Sesarma meinerti* De Man (Crustacea: Decapoda) and its effect on the degradation of mangrove leaf litter. South African Journal of Marine Science 13: 151-160.
- Steinke, T.D. & Ward, C.J. 1973. *Ceriops tagal* (Perr.) C.B. Robinson at Kosi bay. Journal of South African Botany 39: 245-247.
- Steinke, T.D. & Ward, C.J. 1987. Degradation of mangrove leaf litter in the St Lucia estuary as influenced by season and exposure. South African Journal of Botany 53: 323-328.
- Steinke, T.D. & Ward, C.J. 1988. Litter production by mangroves. II. St Lucia estuary and Richards Bay. South African Journal of Botany 54: 445-454.
- Steinke, T.D. & Ward, C.J. 1989. Some effects of the cyclones Domoina and Imboa on mangrove communities in St Lucia Estuary (South Africa). South African Journal of Botany 55: 340-348.
- Steinke, T.D. & Ward, C.J. 1990. Litter production by mangroves III. Wavecrest, Transkei, South Africa, with predictions for other Transkei estuaries. South African Journal of Botany 56: 514-519.
- Steinke, T.D., Ward, C.J. & Rajh, A. 1995. Forest structure and biomass of mangroves in the Mgeni estuary, South Africa. Hydrobiologia 295: 159-166.
- Stevens, V.E. 2005. The threat and cascade method of estuarine health assessment a logical sequence from human impact to biological degradation via system physics and chemistry. MSc thesis, University of Cape Town, Rondebosch.
- Stewart, B.A. & Bally, R. 1985. The ecological role of the red-knobbed coot *Fulica cristata* Gmelin at the Bot River estuary, South Africa: A preliminary investigation. Transactions of the Royal Society of South Africa 45: 419-426.
- Stewart, B.A. & Davies, B.R. 1986. Effects of harvesting on invertebrates associated with *Potamogeton pectinatus* L. in the Marina da Gama, Zandvlei, Western Cape. Transactions of the Royal Society of South Africa 46: 35-50.
- Stow, C.A. 2011. Spatial and temporal variations in macrozoobenthic communities in KwaZulu-Natal temporarily open/closed estuaries. MSc thesis, University of KwaZulu-Natal, Durban: 227 pp.

- Stretch, D.D. & Maro, A.Z. 2013. Catchment Hydrology. In: Perissinotto, R., Stretch, D. & Taylor, R. (eds), Ecology and Conservation of Estuarine Ecosystems: Lake St Lucia as a Global Model. Cambridge University Press, Cambridge, UK.
- Stretch, D.D., Lawrie, R.A., Chrystal, C.P., Main, C. & Pringle, J. 2013. Estuary and lake hydrodynamics. In: Perissinotto, R., Stretch, D. & Taylor, R. (eds), Ecology and Conservation of Estuarine Ecosystems: Lake St Lucia as a Global Model. Cambridge University Press, Cambridge, UK.
- Stretch, D.D. & Parkinson, M.G. 2006a. The breaching of sand barriers at perched temporarily open/closed estuaries a model study. Coastal Engineering Journal 48: 13-30.
- Stretch, D.D. & Parkinson, M.G. 2006b. The breaching of sand barriers at perched temporary open/closed estuaries a model study. Coastal Engineering Journal 48(1): 1-18.
- Strydom, N.A. 1998. Fish larval dynamics in the mouth region of the Gamtoos Estuary. MSc thesis, University of Port Elizabeth, Port Elizabeth: 104 pp.
- Strydom, N.A. 2002. Dynamics of early stage fishes associated with selected warm temperate estuaries in South Africa. PhD thesis, Rhodes University, Grahamstown: 164 pp.
- Strydom, N.A. 2003a. Occurrence of larval and early juvenile fishes in the surf zone adjacent to two intermittently open estuaries, South Africa. Environmental Biology of Fishes 66: 349-359.
- Strydom, N.A. 2003b. An assessment of habitat use by larval fishes in a warm temperate estuarine creek using light traps. Estuaries 26(5): 1310-1318.
- Strydom, N.A. & d'Hotman, B.D. 2005. Estuary-dependence of larval fishes in a non-estuary associated South African surf zone: evidence for continuity of surf assemblages. Estuarine, Coastal and Shelf Science 63: 101-108.
- Strydom, N.A. & Neira, F.J. 2006. Description and ecology of larvae of *Glossogobius callidus* and *Redigobius dewaali* (Gobiidae) from temperate South African estuaries. African Zoology 41(2): 240-251.
- Strydom, N.A. & Whitfield, A.K. 2000. The effects of a single artificial freshwater release into the Kromme Estuary. 4: Larval fish response. Water SA 26: 319-328.
- Strydom, N.A., Whitfield, A.K. & Paterson, A.W. 2002. The influence of altered freshwater flow regimes on larval and juvenile *Gilchristella aestuaria* (Pisces: Clupeidae) abundance in the upper reaches of two South African estuaries. Marine and Freshwater Research 53: 431-438.
- Strydom, N.A., Whitfield, A.K. & Wooldridge, T.H. 2003. The role of estuarine type in characterizing early stage fish assemblages in warm temperate estuaries, South Africa. African Zoology 38(1): 29-43.
- Strydom, N.A. & Wooldridge, T.H. 2005. Diel and tidal variations in larval fish exchange in the mouth region of the Gamtoos Estuary, South Africa. African Journal of Aquatic Science 30(2): 131-140.
- Summers, R.W. 1977. The distribution, abundance and energy relationships of waders, Aves: Charadris, at Langebaan lagoon. Transactions of the Royal Society of South Africa 42: 483-495.
- Summers, R.W. & Kalejta-Summers, B. 1996. Seasonal use of sandflats and saltmarshes by waders at low and high tide at Langebaan Lagoon, South Africa. Ostrich 67(2):72-79.
- Sutherland, K., Strydom, N.A. and Wooldridge, T.H. 2012. Composition, abundance, distribution and seasonality of larval fishes in the Sundays Estuary, South Africa. African Zoology 47(2): 229-244.
- Swart, D.H. 1986. Physical environmental interactions in the Sondags River/Schelmhoek area. CSIR Research Report 568: 1-93.
- Swart, D.H. 1987. Erosion of a man made dune, Beachwood Mangrove Nature Reserve. CSIR Report T/SEA 8713: 1-28.

- Swart, D.H. 1988. St Lucia dredging monitoring. Report prepared for Natal Provincial Administration Roads Department. CSIR Research Report EMA/C 8878.
- Swart, D.H., Crowley, J.B., Moller, J.P. & de Wet, A. 1990. Nature and behaviour of the flood at the river mouth. Transactions of the Royal Society of South Africa 47: 217-245.
- Swart, D.H., Morant, P., Moller, J., Crowley, J. & de Wet, A. 1988. A record of events at the Orange River mouth during the March 1988 flood. South African Journal of Science 84: 881-889.
- Switzer, T.B. 2004. The role of water column and benthic communities in the spatial and temporal production and uptake of nutrients in controlling the trophic status of the Knysna River estuary, South Africa. PhD thesis, University of Cape Town, Rondebosch.
- Tabot, P. & Adams, J.B. 2012. Morphological and physiological responses of *Triglochin buchenaui* Köcke, Mering and Kadereit to various combinations of water and salinity: implications for resilience to climate change. Wetland Ecology and Management 20: 373-388.
- Tabot, P. & Adams, J.B. 2013. Early responses of *Bassia diffusa* (Thunb.) Kuntze to submergence for different salinity treatments. South African Journal of Botany 84: 19-29
- Talbot, F.H. 1955. Notes on the biology of the white stumpnose, *Rhabdosargus globiceps* (Cuvier), and on the fish fauna of the Klein River Estuary. Transactions of the Royal Society of South Africa 34:387-407.
- Talbot, M.M.B. 1982a. Aspects of nitrogen fixation (acetylene reduction) in the Swartkops estuary. MSc thesis, University of Port Elizabeth, Port Elizabeth.
- Talbot, M.M.B. & Bate, G.C. 1987. The distribution and biomass of the seagrass *Zostera capensis* in a warm-temperate estuary. Botanica Marina 30: 91-99.
- Talbot, M.M.B., Knoop, W.T. & Bate, G.C. 1990. The dynamics of estuarine macrophytes in relation to flood/siltation cycles. Botanica Marina 33: 159-164.
- Talbot, M.M.B., Small, J.G.C. & Bate, G.C. 1988. Spatial patterns of nitrogen fixation (acetylene reduction) along environmental gradients in a warm-temperate estuary. Journal of Experimental Marine Biology and Ecology 117: 255-270.
- Talbot, M.M.J.F. 1982b. Aspects of the ecology and biology of *Gilchristella aestuarius* (G & T)(Pisces: Clupeidae) in the Swartkops estuary. MSc thesis, University of Port Elizabeth, Port Elizabeth.
- Talbot, M.M.J.F. & Baird, D. 1985a. Feeding of the estuarine round herring *Gilchristella aestuarius* (G & T) (Stolephoridae). Journal of Experimental Marine Biology and Ecology 87: 199-214.
- Talbot, M.M.J.F. & Baird, D. 1985b. Oxygen consumption of the estuarine round herring *Gilchristella aestuarius* (G & T). South African Journal of Zoology 20: 1-4.
- Talbot, M.M.J.F., Branch, E., Marsland, S. & Watling, R. 1985. Metals in South African estuaries. X. Blind, Ihlanza, Nahoon and Quinera Rivers. Water SA 11: 65-68.
- Taljaard, S. 1987. Nutrient circulation in the Palmiet River estuary: a summer study. MSc thesis, University of Port Elizabeth, Port Elizabeth.
- Taljaard, S. 2007. Interpretation of legislation pertaining to management of environmental threats within estuaries. C.A.P.E. Estuaries Guideline 1: 33 pp.
- Taljaard, S., Adams, J.B., Turpie, J.K., van Niekerk, L., Bate, G., Cyrus, D., Huizinga, P., Lamberth, S. & Weston, B. 2004. Methodology for the determination of the Preliminary Ecological Reserve for estuaries. Department of Water Affairs and Forestry, Pretoria. 1328 pp.
- Taljaard, S., Eagle, G.A. & Hennig, H.F-K.O. 1986. The Palmiet estuary: a model for water circulation using salinity and temperature measurements over a tidal cycle. Water SA 12: 119-126.

- Taljaard, S., Joubert, W. & Van Niekerk, L. 2007. Nutrient cycling and transformation in coastal ecosystems focussing on estuaries and the influence of catchment fluxes. A South African Perspective. CSIR/NRE/ECO/IR/2007/0007/A.
- Taljaard, S. & Largier, J.L. 1989. Water circulation and nutrient distribution patterns in the Palmiet River estuary: a winter study. CSIR Research Report 680: 38 pp.
- Taljaard, S. & Slinger, J.H. 1997. Decision support requirements for estuarine water quality management. CSIR Technical Report ENV/S-T97001.
- Taljaard, S., Slinger, J.H., van Niekerk, L. & Huizinga, P. (eds) 1997. Topographic and physico-chemical surveys of three Eastern Cape estuaries during August 1996. CSIR Technical Report ENV/S-T 97003.
- Taljaard, S., van Niekerk, L., Huizinga, P. & Joubert, W. 2003. Resource monitoring procedures for estuaries for application in the Ecological Reserve Determination and Implementation Process. WRC Report No. 1308/1/03.
- Taljaard, S., van Niekerk, L. & Joubert, W. 2009. Extension of a qualitative model on nutrient cycling and transformation to include microtidal estuaries on wave-dominated coasts: Southern hemisphere perspective. Estuarine, Coastal and Shelf Science 85: 407-421.
- Tattersall, O.S. 1951. Report on a small collection of mysidacea from estuarine waters of South Africa. Transactions of the Royal Society of South Africa 33(2):153-187.
- Taylor, D.I. 1981. Primary production of Swartvlei in mid-summer 1980, with emphasis on the production ecology of the littoral zone. MSc Limnology Project Report, Department of Zoology & Entomology, Rhodes University, Grahamstown: 67 pp.
- Taylor, D.I. 1983. The effects of a major macrophyte regression upon primary production in the littoral zone of Swartvlei. Archiv für Hydrobiologie 96: 345-353.
- Taylor, D.I. 1987. Tidal exchange of carbon, nitrogen and phosphorus between a *Sarcocornia* salt-marsh and the Kariega estuary, and the role of salt-marsh brachyura in this transfer. PhD thesis, Rhodes University, Grahamstown: 188 pp.
- Taylor, D.I. 1992. The influence of upwelling and short-term changes in concentrations of nutrients in the water column on fluxes across the surface of a salt marsh. Estuaries 15: 68-74.
- Taylor, D.I. & Allanson, B.R. 1993. Impacts of dense crab populations on carbon exchanges across the surface of a salt marsh. Marine Ecology Progress Series 101: 119-129.
- Taylor, D.I. & Allanson, B.R. 1995. Organic carbon fluxes between a high marsh and estuary, and the inapplicability of the outwelling hypothesis. Marine Ecology Progress Series 120: 263-270.
- Taylor, R.H. 1980a. A land capability study for hippopotamuses at Lake St Lucia, Zululand. MSc thesis, University of Natal, Pietermaritzburg.
- Taylor, R.H. 1980b. Ringed birds recovered in the St Lucia area. Lammergeyer No. 28: 46.
- Taylor, R.H. 1980c. Historical notes relating to the Lake St Lucia area. Natal Parks Board, Pietermaritzburg, Unpublished report: 6 pp.
- Taylor, R.H. 1981. Stomach contents of a greater flamingo. Lammergeyer No. 31: 45-46.
- Taylor, R.H. 1982a. Human utilization of the St Lucia system. In: Taylor, R.H (ed.), St Lucia Research Review, pp. 226-242. Natal Parks Board, Pietermaritzburg.
- Taylor, R.H. (ed.) 1982b. St Lucia research review. Natal Parks Board Report: 257 pp.
- Taylor, R.H. 1982c. The aquatic environment: Physical and chemical characteristics. In: Taylor, R.H (ed.), St Lucia Research Review, pp. 42-56. Natal Parks Board, Pietermaritzburg.

- Taylor, R.H. 1982d. The Mkuze swamps. In: Taylor, R.H (ed.), St Lucia Research Review, pp. 201-210. Natal Parks Board, Pietermaritzburg.
- Taylor, R.H. 1983. Is St Lucia dying? Natal Parks Board News, June Issue.
- Taylor, R.H. 1987. Lake St Lucia bibliography. Natal Parks Board, St Lucia Research Series No. 2: 1-40.
- Taylor, R.H. 1991. The Greater St Lucia Wetland Park. Published by Parke-Davis for the Natal Parks Board: 48 pp.
- Taylor, R.H. (ed.) 1993. Proceedings of the workshop on water requirements for Lake St Lucia. Department of Environment Affairs, Pretoria (ISBN 0-620-17459-5).
- Taylor, R.H. 2006. Ecological responses to changes in the physical environment of the St Lucia Estuary. PhD thesis, Department of Plant and Environmental Sciences, Norwegian University of Life Sciences, Norway.
- Taylor, R.H. 2007. The state of the St Lucia estuarine system February 2007. Ezemvelo KZN Wildlife: 12 pp.
- Taylor, R.H. 2008a. St Lucia aerial bird count. Ezemvelo KZN Wildlife: 4 pp.
- Taylor, R.H. 2008b. State of St Lucia Report. Ezemvelo KZN Wildlife: 4 pp.
- Taylor, R.H. 2008c. The management of Kosi Mouth. Ezemvelo KZN Wildlife: 4 pp.
- Taylor, R.H. & Blake, D. 1986. Crocodile nest survey: Lake St Lucia: December 1985 January 1986. Ezemvelo KZN Wildlife: 6 pp.
- Taylor, R.H. & Cunningham, A.B. 1983. The conservation of wetlands. Journal of the Limnological Society of southern Africa 9: 141-145.
- Taylor, R.H., Farm, B.P. & Starfield, A.M. 1987. A rule-based ecosystem model for the management of Lake St Lucia. Journal of the Limnological Society of Southern Africa 13: 97-100.
- Taylor, R.H., Adams, J.B. & Haldorsen, S. 2006a. Primary habitats of the St Lucia estuarine system, South Africa, and their responses to mouth management. African Journal of Aquatic Science 31(1): 31-41.
- Taylor, R.H., Kelbe, B., Haldorsen, S., Botha, G.A., Wejden, B., Været, L. & Simonsen, M.B. 2006b. Groundwater-dependent ecology of the shoreline of the subtropical Lake St Lucia estuary. Environmental Geology 49: 586-600.
- Taylor, W.M. 1982. The climatology of the St Lucia area. In: Taylor, R.H (ed.), St Lucia Research Review, pp. 7-28. Natal Parks Board, Pietermaritzburg.
- Taylor, W.M. 1983. Current recreation use of the St Lucia Mkuzi area. Natal Parks Board, Pietermaritzburg, unpublished report: 48 pp.
- Teale, G. 1962. Lake St Lucia Game Reserve paradise to be lost African Wildlife 38(2): 62.
- Ter Morshuizen, L.D. 1995. Silting up of the Kariega River estuary fact or fiction? Ichthos 46: 11.
- Ter Morshuizen, L. D. 1996. Distribution patterns of fishes in the head region of a turbid Eastern Cape estuary. MSc thesis, Rhodes University, Grahamstown.
- Ter Morshuizen, L.D. & Whitfield, A.K. 1994. The distribution of littoral fish associated with eelgrass *Zostera capensis* in the Kariega estuary, a southern African system with a reversed salinity gradient. South African Journal of Marine Science 14: 95-105.
- Ter Morshuizen, L.D., Whitfield, A.K. & Paterson, A.W. 1996. Influence of freshwater flow regime on fish assemblages in the Great Fish River and estuary. Southern African Journal of Aquatic Sciences 22: 52-61.

- Ter Morshuizen, L.D., Whitfield, A.K. & Paterson, A.W. 1997. Distribution patterns of fishes in an Eastern Cape estuary and river with particular emphasis on the ebb and flow region. Transactions of the Royal Society of South Africa 51: 257-280.
- Terörde, A.I. 2008. Variation in the use of intermittently open estuaries by birds: a study of four estuaries in the Eastern Cape, South Africa. MSc thesis, University of Cape Town, Rondebosch.
- Terörde, A.I. & Turpie, J.K. 2012. Use of a small, intermittently-open estuary by waterbirds: a case study of the East Kleinemonde Estuary, Eastern Cape, South Africa. African Journal of Aquatic Science 37(2): 183-190.
- Teske, P.R. 2000. Macrozoobenthos of permanently open and temporarily open/closed Eastern Cape estuaries. MSc thesis, University of Port Elizabeth, Port Elizabeth.
- Teske, P.R., Cherry, M.I. & Matthee, C.A. 2003. Population genetics of the endangered Knysna seahorse, *Hippocampus capensis*. Molecular Ecology 12:1703-1715.
- Teske, P.R., Froneman, P.W., Barker, N.P. & McQuaid, C.D. 2007a. Phylogeographic structure of the cardean shrimp, *Palaemon peringueyi*, in South Africa: further evidence for intraspecific genetic units associated with marine biogeographic provinces. African Journal of Marine Science 29(2): 253-258.
- Teske, P.R., Lockyear, J.F., Hecht, T. & Kaiser, H. 2007b. Does the endangered Knysna seahorse, *Hippocampus capensis*, have a preference for aquatic vegetation type, cover or height. African Zoology 42(1): 23-30.
- Teske, P.R., McQuaid, C.D., Froneman, P.W. & Barker, N.P. 2006. Impacts of marine biogeographic on phylogeographic patterns on three South African estuarine crustacean species. Marine Ecology Progress Series 314: 283-293.
- Teske, P.R., Papadopoulus, I., Zardi, G.I., McQuaid, C.D., Edkins, M.T., Griffiths, C.L. & Barker, N.P. 2007c. Implications of life history for genetic structure and migration rates of southern African coastal invertebrates: planktonic, abbreviated and direct development. Marine Biology
- Teske, P.R. & Wooldridge, T.H. 2001. A comparison of the macrobenthic faunas of permanently open and temporarily open/closed South African estuaries. Hydrobiologia 464: 227-243.
- Teske, P.R. & Wooldridge, T.H. 2003. What limits the distribution of subtidal macrobenthos in permanently open and temporarily open/closed South African estuaries? Salinity vs. sediment particle size. Estuarine, Coastal and Shelf Science 57: 225-238.
- Teske, P.R. & Wooldridge, T.H. 2004. Affinities of some common estuarine macroinvertebrates to salinity and sediment type: empirical data from Eastern Cape estuaries, South Africa. African Zoology 39(2): 183-192.
- Thomas, C.M. 2003. A comparative study of the phytoplankton biomass and size structure in two subtropical temporarily open/closed estuaries in KwaZulu-Natal. MSc thesis, University of KwaZulu-Natal, Durban.
- Thomas, C.M., Perissinotto, R. & Kibirige, I. 2005. Phytoplankton biomass and size structure in two South African eutrophic, temporarily open/closed estuaries. Estuarine, Coastal and Shelf Science 65: 223-238.
- Thwala, N.N. 2004. The subtidal benthos of Mngazana Estuary. MSc thesis, Nelson Mandela Metropolitan University, Port Elizabeth.
- Thwala, X.C. 2005. The zooplankton of temporarily open/closed estuaries: case studies of the Mdloti and the Mhlanga estuaries, KwaZulu-Natal north coast. MSc thesis, University of KwaZulu-Natal, Durban: 60 pp.
- Tibbles, B.J., Lucas, M.I., Coyne, V.E. & Newton, S.T. 1994. Nitrogenase activity in marine sediments from a temperate saltmarsh lagoon: modulation by complex polysaccharides, ammonium and oxygen. Journal of Experimental Marine Biology and Ecology 184(1): 1–20.
- Tibbles, B.J. & Rawlings, D.E. 1994. Characterization of nitrogen-fixing bacteria from a temperate saltmarsh lagoon, including isolates that produce ethane from acetylene. Microbial Ecology 27(1): 65-80.

- Tilney, R.L. & Hecht, T. 1990. The food and feeding habits of two co-occurring marine catfish *Galeichthys feliceps* and *G. ater* (Osteichthys: Ariidae) along the south east coast of South Africa. Journal of Zoology, London 221: 171-193.
- Tilney, R.L. & Hecht, T. 1993. Early ontogeny of *Galeichthys feliceps* from the south east coast of South Africa. Journal of Fish Biology 43: 183-212.
- Tinley, K.L. 1971. Lake St Lucia and its peripheral sand catchment: the ecology and implications of proposals to reprieve a condemned system. Wildlife Society of Southern Africa, Johannesburg.
- Tinley, K.L. 1976. The ecology of Tongaland, 3: Kosi lake system. Wildlife Society of Southern Africa (Natal Branch) Report: 1-62.
- Tirok, K. & Scharler, U.M. 2013. Dynamics of pelagic and benthic microalgae during drought conditions in a shallow estuarine lake (Lake St Lucia). Estuarine, Coastal and Shelf Science 118: 86-96.
- Todaro, M.A., Dal Zotto, M., Bownes, S.J. & Perissinotto, R. 2011. First records of Gastrotricha from South Africa, with a description of a new species of *Halichaetonotus* (Chaetonotida: Chaetonotidae). Zookeys 142: 1-13.
- Toeffie, Z. 2001. A preliminary examination of the morphological and genetic structure within populations of the Knysna seahorse *Hippocampus capensis* from two South African estuaries. MSc thesis, University of Western Cape, Tygerberg.
- Tooth, T. 1946. When the pelicans come to St Lucia. South African Angler 1(1): 9.
- Tunley, K.L., Attwood, C.G., Moloney, C.L. & Fairhurst, L. 2009. Variation in population structure and life-history parameters of steentjies *Spondyliosoma emarginatum*: effects of exploitation and biogeography. African Journal of Marine Science 31(2):133-143.
- Turpie, J.K. 1994. Comparative foraging ecology of two broad-ranging migrants, Grey Plover *Pluvialis* squatarola and Whimbrel *Numenius phaeopus* (Aves: Charadrii) in tropical and temperate latitudes of the western Indian Ocean. PhD thesis, University of Cape Town, Cape Town.
- Turpie, J.K. 1995. Prioritizing South African estuaries for conservation: a practical example using waterbirds. Biological Conservation 74: 175-185.
- Turpie, J.K. 2004. South African National Spatial Biodiversity Assessment 2004: Technical Report. Volume 3: Estuary Component. South African National Biodiversity Institute, Pretoria.
- Turpie, J.K., Adams, J.B., Joubert, A., Harrison, T.D., Colloty, B.M., Maree, R.C., Whitfield, A.K., Wooldridge, T.H., Lamberth, S.J., Taljaard, S. & van Niekerk, L. 2002. Assessment of the conservation priority status of South African estuaries for use in management and water allocation. Water SA 28(2): 191-206.
- Turpie, J. & Clark, B. 2006. Classification and prioritization of CFR estuaries in terms of health, conservation and economic importance and the development of a regional conservation plan Discussion document of proposed targets for estuary conservation. Report prepared for CapeNature and the C.A.P.E. Estuaries Management Programme. Anchor Environmental Consultants cc: 10 pp.
- Turpie, J.K. & Clark, B. 2007. Development of a conservation plan for temperate South African estuaries on the basis of biodiversity importance, ecosystem health and economic costs and benefits. Final Report by Anchor Environmental Consultants cc to C.A.P.E. Regional Estuarine Management Programme, Cape Town: 111 pp.
- Turpie, J., Clark, B., Cowley, P., Bornman, T., Adams, J., Bate, G., Van Nieker, L., Gama, P., Lamberth, S., Taljaard, S., Wooldridge, T., Terorde, A., Riddin, T. & Rajkaran, A. 2008. Integrated ecological-economic modelling as an estuarine management tool: a case study of the East Kleinemonde Estuary: Model Report WRC K5-1679-0-1.

- Turpie, J., Clark, B., Cowley, P., Bornman, T. & Terörde, A. 2009a. Integrated ecological-economic modelling as an estuarine management tool: A case study of the East Kleinemonde Estuary. Volume II: Model construction, evaluation and user manual. WRC Report No. 1679/2/08: 123 pp.
- Turpie, J., Clark, B., Knox, D., Martin, P., Pemberton, C. and C. Savy. 2004. Contributions to information requirements for the implementation of resource directed measures for estuaries: Vol 1: Improving the biodiversity importance rating of South African estuaries. Water Research Commission, WRC 1247/1/04.
- Turpie, J.K., Cowley, P., Terörde, A. & Clark, B.M. 2009b. Integrated ecological-economic modelling as an estuarine management tool a case study of the East Kleinemonde Estuary-Volume 2. WRC Report No.1679-02-08.
- Turpie, J.K. & Hockey, P.A.R. 1993. Comparative diurnal and nocturnal foraging behaviour and energy intake of premigratory Grey Plovers *Pluvialis squatarola* and Whimbrels *Numenius phaeopus* in South Africa. Ibis 135: 156-165.
- Turpie, J.K. & Hockey, P.A.R. 1996. Foraging ecology and seasonal energy budgets of Grey Plovers *Pluvialis squatarola* and Whimbrels *Numenius phaeopus* at the southern tip of Africa. Ardea 84: 57-74.
- Turpie, J., Joubert, A., Babiker, H., Chaudhry, J., Child, M., Hempson, T., Humphry, G., Joseph, G., la Grange, R., Lipsey, M., Mann, G., Okes, N., Puttick, J. & Wistebaar, T. 2009c. Integrated ecological-economic modelling as an estuarine management tool: A case study of the East Kleinemonde Estuary. Volume 1: The economic value of the East Kleinemonde Estuary and impacts of changes in freshwater inputs. WRC Report No. 1679/1/08: 49 pp.
- Tweddle, G. P. 2005. Population dynamics of selected ichthyofaunal components in the temperate, temporarily open/closed Kasouga Estuary, South Africa. MSc thesis, Rhodes University, Grahamstown.
- Tyson, N. 1988. The Swartkops estuary: an urban jewel. African Wildlife 42: 150-153.
- Uncles, R.J., Baird, D. & Reddering, J.S.V. 1990. Tidal dynamics and sediment bed-type of an estuary with a constricted mouth. In: Hautong, W., Jingyong, W. & Hua, D. (eds), Physics of Shallow Seas, pp. 197-209. China Ocean Press, Beijing.
- Underhill, L.G. 1987a. Waders (Charadrii) and other waterbirds at Langebaan lagoon, South Africa, 1975-1986. Ostrich 58: 145-155.
- Underhill, L.G. 1987b. Changes in the age structure of curlew sandpiper populations at Langebaan Lagoon, South Africa, in relation to lemming cycles in Siberia. Transactions of the Royal Society of South Africa 46(3): 209-214.
- Underhill, L.G. & Cooper, J. 1982-1984. Counts of waterbirds at coastal wetlands in southern Africa. Western Cape Wader Study Group and Percy Fitzpatrick Institute of African Ornithology, University of Cape Town, Unpublished reports.
- Underhill, L.G., Cooper, J. & Waltner, M. 1980. The status of waders (Charadrii) and other birds in the coastal region of the southern and eastern Cape, summer 1978/79. Western Cape Wader Study Group, Cape Town: 248 pp.
- van As, L.L., van As, J.G., Christison, K.W. & Cyrus, D.P. 2001. *Argulus belones* Van Kempen, 1909 (Crustacea: Branchiura) found on the needlefish, South Africa. Proceedings of the Microscopy Society of South Africa 31: 63.
- van Ballegooyen, R.C., Taljaard, S., van Niekerk, L., Lamberth, S.J., Theron, A.K. & Weerts, S.P. 2007. Freshwater flow dependency in South African marine ecosystems: A proposed assessment framework and initial assessment of South African marine ecosystems. WRC Report No. KV 191/07: 88 pp. + Appendices.
- van Bonde, C. 1940. Report on a marine biological survey of St Lucia estuary, St Lucia lake and the Umfolosi river, Zululand. Unpublished report, Department of Sea Fisheries, Cape Town.
- van der Elst, R.P. 1972. Fresh water fish in super saline waters. Natal Wildlife 13(3): 13.

- van der Elst, R.P. 1977. On the Richards Bay sanctuary area. Natal Wildlife 18(2): 4-6.
- van der Elst, R.P. 1978a. Notes on the teleost fauna of the Kobole estuary, Transkei. South African Journal of Wildlife Research 8: 83-85.
- van der Elst, R.P. 1978b. The St Lucia sport fishery a 21 year catch analysis. Oceanographic Research Institute, Durban, Unpublished report: 1-20.
- van der Elst, R.P. 1988. A guide to the common sea fishes of southern Africa. C. Struik, Cape Town: 398 pp.
- van der Elst, R.P., Birnie, S.L. & Everett, B.I. (eds) 1999. Siyaya catchment demonstration project: an experiment in estuarine rehabilitation. Oceanographic Research Institute Special Publication No. 6: 99 pp + appendices.
- van der Elst, R.P., Blaber, S.J.M., Wallace, J.H. & Whitfield, A.K. 1976. The fish fauna of Lake St Lucia under different salinity regimes. In: Heydorn, A.E.F. (ed.), Proceedings of the St Lucia Scientific Advisory Council Workshop Meeting Charters Creek 15-17 February 1976, Appendix: 22 pp. Natal Parks, Game and Fish Preservation Board, Pietermaritzburg.
- van der Elst, R.P., Govender, A. & Chater, S.A. 1993. The biology and status of the garrick (*Lichia amia*). In: Beckley, L.E. & van der Elst, R.P. (eds), Fish, fishers and fisheries, pp. 28-31. Oceanographic Research Institute Special Publication No. 2: 215 pp.
- van der Horst, G. 1978. The structure of the testis of the mullet, *Liza dumerili* (Teleostei; Mugilidae) with special reference to spermatogenesis. Zoologica Africana 13: 233-243.
- van der Horst, G. & Cross, R.H.M. 1978. The structure of the spermatozoon of *Liza dumerili* (Teleostei) with notes on spermatogenesis. Zoologica Africana 13: 245-258.
- van der Horst, G. & Erasmus, T. 1978. The breeding cycle of male *Liza dumerili* (Teleostei: Mugilidae) in the mouth of the Swartkops estuary. Zoologica Africana 13: 259-273.
- van der Horst, G. & Erasmus, T. 1981. Spawning time and spawning grounds of mullet with special reference to *Liza dumerili* (Steindachner, 1869). South African Journal of Science 77: 73-78.
- van der Horst, G. & Lasiak, T. 1989. Characteristics of mature oocytes from four species of marine teleosts. South African Journal of Zoology 24: 74-75.
- van der Merwe, G. 1967. The future of Lake St Lucia. Bokmakierie 19(2): 31-32.
- van der Merwe, L. 1988a. A hydrographic survey of the mouth of the Orange River, September 1987. CSIR, Stellenbosch.
- van der Merwe, L. 1988b. River mouth surveys of the west and south west Cape coast (Orange, Olifants, Berg, Diep, Palmiet and the Klein River). CSIR (Stellenbosch) Report EMA/D 8802: 31 pp. + Appendix.
- van der Merwe, R. 1974. The environmental study of the Swartkops River basin. Zwartkops Trust, Port Elizabeth.
- van der Merwe, R. 1975. People have a right to plan their environment. African Wildlife 29(1): 8-11.
- van der Molen, J. & Perissinotto, R. 2011. Microalgal productivity in an estuarine lake during a drought cycle: The St Lucia Estuary, South Africa. Estuarine, Coastal and Shelf Science 92: 1-9.
- van der Walt, B.A. & Mann, B.Q. 1998. Aspects of the reproductive biology of *Sarpa salpa* (Pisces: Sparidae) off the east coast of South Africa. South African Journal of Zoology 33: 241-248.
- van der Westhuizen, H.C. & Marais, J.F.K. 1977. Stomach content analyses of *Pomadasys commersonni* from the Swartkops estuary (Pisces: Pomadasyidae). Zoologica Africana 12: 500-504.

- van der Westhuizen, H.W. 2007. Valuing preferences for freshwater inflows into the Bira, Bushmans, Kasouga, Keiskama, Kleinemond East, Nahoon and Tyolomnqa estuaries. MCom thesis, Nelson Mandela Metropolitan University, Port Elizabeth.
- van Driel, D. & Breen, C.M.. 2001. Influence of human activities. In: Breen, C.M. & McKenzie, M. (eds), Managing Estuaries in South Africa. An introduction, pp. 20-31. Institute of Natural Resources, Pietermaritzburg.
- van Foreest, D. 1985. Numerical model for the wind-driven circulation in the Bot River estuary. Transactions of the Royal Society of South Africa 45: 285-290.
- van Heerden, I.L. undated. A sedimentary investigation of a core taken from Lake St Lucia, Zululand. Unpublished Report: 49 pp.
- van Heerden, I.L. 1976. The geology of the Lake St Lucia and some aspects of its sedimentation. In: Heydorn, A.E.F. (ed.), Proceedings of the St Lucia Scientific Advisory Council Workshop Meeting Charters Creek 15-17 February 1976. Paper 7: 27 pp. Natal Parks, Game and Fish Preservation Board, Pietermaritzburg.
- van Heerden, I.L. 1985. Barrier/estuarine processes; Bot River estuary An interpretation of aerial photographs. Transactions of the Royal Society of South Africa 45: 239-252.
- van Heerden, I.L. 1986. Fluvial sedimentation in the ebb-dominated Orange estuary. South African Journal of Science 82: 141-147.
- van Heerden, I.L. 1993. Management of the St Lucia and Mfolozi estuaries, Zululand, as determined from a study of mouth processes. Unpublished report, Natal Parks Board, Pietermaritzburg.
- van Heerden, I.L. 1994. Introduction (St Lucia and Mfolozi mouth and coastal processes during the Domoina floods). Unpublished report: 28 pp.
- van Heerden, I.L. & Swart, D.H. 1986a. An assessment of past and present geomorphological and sedimentary processes operative in the St Lucia estuary and environs. CSIR Research Report No. 569: 1-117.
- van Heerden, I.L. & Swart, D.H. 1986b. Fluvial processes in the Mfolozi flats and the consequences for St Lucia Estuary. In: Schutze RE (ed.), Proceedings of the 2nd South African National Hydrology Symposium, Pietermaritzburg. Agricultural Catchment Research Unit 22: 202 218.
- van Lienden, W.G. 1959. Memorandum regarding the drainage and reclamation of a large tract of swamp lands belong to the Crown, situated near the mouth of the Umfolozi and Umsinduzi rivers Zululand. Unpublished Report: 9 pp.
- van Niekerk, L., Bate, G.C. & Whitfield, A.K. (eds) 2008. An Intermediate Ecological Reserve Determination study of the East Kleinemonde Estuary. Water Research Commission Report 1581/2/08, Pretoria.
- van Niekerk, L. & Turpie, J.K. (eds) 2012. South African National Biodiversity Assessment 2011:Technical Report. Volume 3: Estuary Component. CSIR Report Number CSIR/NRE/ECOS/ER/2011/0045/B. Council for Scientific and Industrial Research, Stellenbosch.
- van Staden, Q. 2001. Population dynamics and exploit potential of mullet (Pisces: Family Mugilidae) in the Swartkops Estuary. MSc thesis, University of Port Elizabeth, Port Elizabeth.
- van Tonder, G.J., Botha, J.F. & Muller, J.L. 1986. The problems of sea water intrusion near Lake Mzingazi at Richards Bay. Water SA 12: 83-88.
- van Wyk, A.C. 1983. Effect of dredging in the Berg River estuary. MSc thesis, University of Cape Town, Rondebosch.
- van Wyk, J.B. 1970. An introduction to the ecology of Seekoevlei, Cape Peninsula. Report to the Department of Nature Conservation, Division of Inland Fisheries: 18 pp.

- van Zijl, J.S.V. 1971. Results of an electrical sounding profile, Eastern shores area St Lucia. National Physical Research Laboratory Confidential Report: 6 pp.
- van Zyl, G.N. 1973. A plan for the St Lucia estuary. Natal Town & Regional Planning Commission Report 27: 1-33.
- Venayagamoorthy, S.K. 2001. Turbulent mixing and dispersion in environmental flows. MSc thesis, University of KwaZulu-Natal, Durban.
- Venayagamoorthy, S.K. & Stretch, D.D. 2006. Lagrangian mixing in decaying stably stratified turbulence. Journal of Fluid Mechanics 564: 197-226.
- Velásquez, C.R. & Hockey, P.A.R. 1992. The importance of supratidal foraging habitats for waders at a south temperate estuary. Ardea 80: 243-253.
- Velásquez, C.R., Kalejta, B. & Turner, E. 1990. The Berg River estuary: an important wetland for Caspian Terns *Sterna caspia* in South Africa. Marine Ornithology 18: 65-68.
- Velásquez, C.R., Kalejta, B. & Hockey, P.A.R. 1991. Seasonal abundance, habitat selection and energy consumption by waterbirds at the Berg River estuary, South Africa. Ostrich 62: 109-123.
- Veldhuis, H.A. 1987. An analysis of factors controlling the distribution of zooplankton in Knysna estuary. MSc thesis, University of Cape Town, Rondebosch.
- Venter, J.H.T. 1972. Die plantekologie van Richardsbaai, Natal. PhD thesis, University of the Orange Free State, Bloemfontein.
- Venter, J.A. & Mann, B.Q. 2012. Preliminary assessment of surf-zone and estuarine line-fish species of the Dwesa-Cwebe Marine Protected Area, Eastern Cape, South Africa. Koedoe 54(1): 1-10.
- Viljoen, A. & Cyrus, D.P. 2002a. Temporal variation in the recruitment of larval fish into the Mhlathuze Estuary in northern KwaZulu-Natal, South Africa. Marine and Freshwater Research 53: 439-445.
- Viljoen, A. & Cyrus, D.P. 2002b. Diversity and density of the family Mugilidae in two estuarine types on the east coast of southern Africa. Journal of Fish Biology 61: 255.
- Vincent, J. 1980. The ecology of Lake St Lucia. Environment RSA 7: 4-6.
- Vivier, L. & Cyrus, D.P. 1999a. Dune mining and the Nhlabane Estuary, South Africa: The effects of a dredger crossing on the zoobenthic community. Marine Pollution Bulletin 39: 308-314.
- Vivier, L. & Cyrus, D.P. 1999b. The zoobenthic fauna of the Nhlabane Coastal Lake system, KwaZulu-Natal, South Africa, 20 years after construction of a barrage. Water SA 25: 533-537.
- Vivier, L. & Cyrus, D.P. 2001. Juvenile fish recruitment through wave-overtopping into a closed subtropical estuary. African Journal of Aquatic Science 26: 109-113.
- Vivier, L. & Cyrus, D.P. 2002. Ichthyofauna of the sub-tropical Nhlabane Estuary, KwaZulu-Natal: drought-related changes in the fish community during extended mouth closure. Marine and Freshwater Research 53: 457-464.
- Vivier, L. & Cyrus, D.P. 2009. Alternative nursery habitat for estuarine associated marine fish during prolonged closure of the St Lucia estuary, South Africa. Estuarine, Coastal and Shelf Science 85: 118-125.
- Vivier, L., Cyrus, D.P. & Jerling, H.L. 2010. Fish community structure of the St Lucia estuarine system under prolonged drought conditions and its potential for recovery after mouth breaching. Estuarine, Coastal and Shelf Science 86: 568-579.
- Vivier, L., Cyrus, D.P., Owen, R.K. & Jerling, H.L. 2010. Fish assemblages in the Mfolozi-Msunduzi estuarine system, KwaZulu-Natal, South Africa, when not linked to the St Lucia mouth. African Journal of Aquatic Science 35(2): 141-154.

- Vogel, J.C. 1972a. The chemical composition of the Lake St Lucia water in February 1972. Report to the Technical Committee on Lake St Lucia August 1972. National Physical Research Laboratory Report, CSIR, Pretoria: pp. 9.
- Vogel, J.C. 1972b. Natural isotope studies in Lake St Lucia. Unpublished Report: 10 pp.
- Vogel, J.C. & van Urk, H. 1971. Isotopic studies at Lake St Lucia. National Physical Research Laboratory Report, Unpublished Report: 11 pp.
- Vogel, J.C. & van Urk, H. 1975. Isotopic investigation of Lake St Lucia. National Physical Research Laboratory Report, CSIR, Pretoria.
- Vorsatz, J. 2000. Life history strategies in the estuarine sandprawn *Callianassa kraussi*. MSc thesis, University of Port Elizabeth, Port Elizabeth.
- Vorwerk, P.D. 2000. Ichthyofaunal community structures in different types of Eastern Cape estuaries. MSc thesis, Rhodes University, Grahamstown. 145 pp.
- Vorwerk, P. D. 2006. A preliminary examination of selected biological links between four Eastern Cape estuaries and the inshore marine environment. Unpublished PhD thesis, Rhodes University, Grahamstown, South Africa.
- Vorwerk, P.D., Froneman, P.W. & Paterson, A.W. 2007. Recovery of the critically endangered river pipefish, *Syngnathus watermeyeri*, in the Kariega Estuary, Eastern Cape province. South African Journal of Science 103: 199-201.
- Vorwerk, P.D., Froneman, P.W., Paterson, A.W., Strydom, N.A. & Whitfield, A.K. 2008a. Biological responses to a resumption in river flow in a fresh water deprived, permanently open southern African estuary. Water SA 34(5): 597-604.
- Vorwerk, P.D., Froneman, P.W., Paterson, A.W. & Whitfield, A.K. 2008b. Fish community response to increased river flow in the Kariega Estuary, a fresh-water deprived, permanently open southern African estuary. African Journal of Aquatic Science 33(3): 189-200.
- Vorwerk, P.D., Paterson, A.W., Froneman, P.W. & Whitfield, A.K. 2009. Increased abundance of two important sport fishery species following renewed river flow into a freshwater-deprived South African estuary. Fisheries Management and Ecology 16: 420-423.
- Vorwerk, P.D., Whitfield, A.K., Cowley, P.D. & Paterson, A.W. 2001. A survey of selected Eastern Cape estuaries with particular reference to the ichthyofauna. Ichthyological Bulletin of the J.L.B. Smith Institute of Ichthyology 72: 1-52.
- Vorwerk, P.D., Whitfield, A.K., Cowley, P.D. & Paterson, A.W. 2003. The influence of selected environmental variables on fish assemblage structure in a range of southeast African estuaries. Environmental Biology of Fishes 66: 237-247.
- Vosloo, M.C. 2004. A comparative assessment of the impact of recreational and subsistence fishing on selected Eastern Cape estuarine ecosystems using the ECOPATH modelling approach. MSc thesis, University of Port Elizabeth, Port Elizabeth.
- Vrdoljak, S.M. & Hart, R.C. 2007. Groundwater seeps as potentially important refugia for freshwater fishes on the Eastern Shores of Lake St Lucia, KwaZulu-Natal, South Africa. African Journal of Aquatic Science 32(2): 125-132.
- Vromans, D.C. 2011. Macrophyte phenology in a temporarily open/closed estuary compared with a permanently open estuary. MSc thesis, Nelson Mandela Metropolitan University, South Africa. 225 pp.
- Vumazonke, L.U., Mainoane, T.S., Bushula, T. & Pakhomov, E.A. 2008. A preliminary investigation of winter daily food intake by four small teleost fish species from the Igoda Estuary, Eastern Cape, South Africa. African Journal of Aquatic Science 33(1): 83-86.
- Wager, V.A. 1960. St Lucia wilderness trail. African Wildlife 14(4): 293-301.

- Wager, V.A. 1972. Kosi Bay. African Wildlife 26(2): 81-86.
- Waldron, M. 1986. The importance of water levels in the management of the Klein River estuary, Hermanus. MSc thesis, University of Cape Town, Cape Town.
- Wallace, J.H. 1969. Some effects of recent high salinities on the fish and molluscan shellfish life in St Lucia Lake, Zululand. Oceanographic Research Institute, Durban, Unpublished report: 1-5.
- Wallace, J.H. 1974. Aspects of the biology and ecology of the estuarine fishes of the east coast of South Africa. PhD thesis, University of Natal, Pietermaritzburg.
- Wallace, J.H. 1975a. The estuarine fishes of the east coast of South Africa. Part 1. Species composition and length distribution in the estuarine and marine environments. Part 2. Seasonal abundance and migrations. Investigational Report of the Oceanographic Research Institute 40: 1-72.
- Wallace, J.H. 1975b. The estuarine fishes of the east coast of South Africa. Part 3. Reproduction. Investigational Report of the Oceanographic Research Institute 41: 1-48.
- Wallace, J.H. 1976. Biology of teleost fish, with particular reference to St Lucia. In: Heydorn, A.E.F. (ed.), Proceedings of the St Lucia Scientific Advisory Council Workshop Meeting Charters Creek 15-17 February 1976. Paper 15: 13 pp. Natal Parks, Game and Fish Preservation Board, Pietermaritzburg.
- Wallace, J.H. 1977. About estuarine fish. Eastern Cape Naturalist 60: 9-10.
- Wallace, J.H., et al. 1971. Preliminary report on aspects of the biology and ecology of the fish fauna of the Kosi Bay estuarine lakes. Oceanographic Research Institute, Durban, Unpublished Report: 12 pp.
- Wallace, J.H., Kok, H.M. & Beckley, L.E. 1984a. Inshore small-mesh trawling survey of the Cape south coast Part 2. Occurrence of estuarine-associated fishes. South African Journal of Zoology 19: 165-169.
- Wallace, J.H., Kok, H.M., Beckley, L.E., Bennett, B., Blaber, S.J.M. & Whitfield, A.K. 1983. South African estuaries and their importance to fishes. Port Elizabeth Museum, Humewood: 9 pp.
- Wallace, J.H., Kok, H., Beckley, L., Bennett, B., Blaber, S.J.M. & Whitfield, A.K. 1984b. South African estuaries and their importance to fishes. South African Journal of Science 80: 203-207.
- Wallace, J.H. & Schleyer, M.H. 1979. Age determination in two important species of South African angling fishes, the kob (*Argyrosomus hololepidotus* Lacep.) and the spotted grunter (*Pomadasys commersonni* Lacep.) Transactions of the Royal Society of South Africa 44: 15-26.
- Wallace, J.H. & van der Elst, R.P. 1975. The estuarine fishes of the east coast of South Africa. Part 4. Occurrence of juveniles in estuaries. Part 5. Ecology, estuarine dependence and status. Investigational Report of the Oceanographic Research Institute 42: 1-63.
- Walker, D.R. 2004. Plant and algal distribution in response to environmental variables in selected Eastern Cape estuaries. PhD thesis, University of Port Elizabeth, Port Elizabeth.
- Walker, D.R., Perissinotto, R. & Bally, R.P.A. 2001. Phytoplankton/protozoan dynamics in the Nyara Estuary, a small temporarily open system in the Eastern Cape (South Africa). African Journal of Aquatic Science 26(1): 31-38.
- Walmsley Environmental Consultants. 1993. Environmental impact assessment for raising the weir at Lake Nhlabane. Contractual Report W/024: 119 pp.
- Ward, C.J. 1960. Report on spread of mangroves and siltation: Umlalazi Nature Reserve. Natal Parks Board, Pietermaritzburg, Unpublished report: 1-9.
- Ward, C.J. 1971. Plant ecology of Isipingo Beach area. MSc thesis, University of Natal, Pietermaritzburg.
- Ward, C.J. 1976. Aspects of the ecology and distribution of submerged macrophytes and shoreline vegetation of Lake St Lucia. In: Heydorn, A.E.F. (ed.), Proceedings of the St Lucia Scientific Advisory Council

- Workshop Meeting Charters Creek 15-17 February 1976. Paper 10: 12 pp. Natal Parks, Game and Fish Preservation Board, Pietermaritzburg.
- Ward, C.J. 1982a. Aspects of the ecology and distribution of submerged macrophytes and shoreline vegetation of Lake St Lucia. In: Taylor, R.H. (ed.), St Lucia Research Review, pp. 77-87. Natal Parks Board, Pietermaritzburg.
- Ward, C.J. 1982b. Report on weed growth in the upper reaches of St Lucia estuary. Unpublished Report: 6 pp.
- Ward, C.J. & Steinke, T.D. 1982. A note on the distribution and approximate areas of mangroves in South Africa. South African Journal of Botany 1: 51-53.
- Ward, C.J., Steinke, T.D. & Ward, M.C. 1986. Mangroves of the Kosi system, South Africa: their reestablishment since a mass mortality in 1965/66. South African Journal of Botany 52: 501-512.
- Warren, S.J. 1964. Some aspects of the ecology and biology of two estuarine grapsoid crabs. MSc thesis, Rhodes University, Grahamstown.
- Warwick, P-A. 2002. Water quality indicators in estuaries: a case-study in KwaZulu-Natal. MSc thesis, University of KwaZulu-Natal, Durban.
- Wasserman, R.J. 2012. Feeding ecology of the early life-history stages of two dominant gobiid species in the headwaters of a warm-temperate estuary. Estuarine, Coastal and Shelf Science 109: 11-19.
- Wasserman, R.J. & Froneman, P.W. 2013. Risk effects on copepods: suppression of egg production in the presence of predatory early life-history fish. Journal of Plankton Research 35: 421-426.
- Wasserman, R.J., Noyon, M., Avery, T.S. & Froneman, P.W. 2013. Mediating interactions among lower trophic levels: community stability induced by early life-history fish in the estuarine plankton. PLOS ONE, DOI 10.1371/journal.pone.0061019.
- Wasserman, R.J. & Strydom, N.A. 2011. The importance of estuary head waters as nursery areas for young estuary- and marine-spawned fishes in temperate South Africa. Estuarine, Coastal and Shelf Science 94: 56-67.
- Wasserman, R.J., Strydom, N.A. & Weyl, O.L.F. 2011a. Diet of largemouth bass, *Micropterus salmoides* (Centrachidae), an invasive alien in the lower reaches of an Eastern Cape river, South Africa. African Zoology 46(2): 378-386.
- Wasserman, R.J., Strydom, N.A. & Wooldridge, T.H. 2010. Larval fish dynamics in the Nxaxo-Ngqusi Estuary complex in the warm temperate subtropical transition zone of South Africa. African Zoology 45(1): 63-77.
- Wasserman, R.J., Weyl, O.L.F, Pereira-da-Conceicoa, L.L. & Strydom, N.A. 2012. The diet of *Anguilla mossambica* (Anguillidae) elvers of the Sundays River, Eastern Cape, South Africa. African Journal of Aquatic Science 37: 347-349.
- Wasserman, R.J., Weyl, O.L.F. & Strydom, N.A. 2011b. The effects of instream barriers on the distribution of migratory marine-spawned fishes in the lower Sundays River, South Africa. Water SA 37(4): 495-504.
- Watling, H.R. & Watling, R.J. 1974. Environmental studies in Saldanha Bay and Langebaan Lagoon. I. Trace metal concentrations in selected molluscs and algae. CSIR, Pretoria, FIS Special Report 70: 77 pp.
- Watling, H.R. & Watling, R.J. 1976. Trace metals in oysters from Knysna estuary. Marine Pollution Bulletin 7: 45-47.
- Watling, R.J. 1982. East Cape Marine Pollution Monitoring Programme. Report for the period May-December, 1981. Zoology Department, University of Port Elizabeth, Report Series No. 17.
- Watling, R.J., Baird, D., Talbot, M.M.J.F. & Branch, E.B. 1983. Investigations into the pollution status of the East London area. Part 1. University of Port Elizabeth, Zoology Department Report Series No. 27: 82 pp.

- Watling, R.J., Talbot, M.M.J., Branch, E. & Marsland, S. 1985. Metals in South African estuaries. IX. Buffalo River. Water SA 11: 61-64.
- Watling, R.J., Talbot, M.M.J.F. & Watling, H.R. 1982. Preliminary investigation on the pollution status of the East London area. Part 1. Zoology Department, University of Port Elizabeth, Report Series No. 21.
- Watling, R.J. & Watling, H.R. 1975. Trace metal studies in Knysna Estuary. Environment RSA 2: 5-7.
- Watling, R.J. & Watling, H.R. 1980. Metal surveys in South African estuaries. II. Knysna estuary. CSIR Special Report FIS 203: 122 pp.
- Watling, R.J. & Watling, H.R. 1982. The significance of the relative concentrations of Fe, Al, Ni and Co in estuarine and coastal sediments from the south-eastern Cape. University of Port Elizabeth, Zoology Department Report Series No. 23.
- Watling, R.J. & Watling, H.R. 1982a. Metal surveys in South African estuaries. I. Swartkops River. Water SA 8: 26-35.
- Watling, R.J. & Watling, H.R. 1982b. Metal surveys in South African estuaries. II. Knysna River. Water SA 8: 36-44.
- Watling, R.J. & Watling, H.R. 1982c. Metal surveys in South African estuaries. III. Hartenbos, Little Brak and Great Brak Rivers (Mossel Bay). Water SA 8: 108-113.
- Watling, R.J. & Watling, H.R. 1982d. Metal surveys in South African estuaries. IV. Keurbooms and Bietou Rivers (Plettenberg Bay). Water SA 8: 114-119.
- Watling, R.J. & Watling, H.R. 1982e. Metal surveys in South African estuaries. V. Kromme and Gamtoos Rivers (St Francis Bay). Water SA 8: 187-191.
- Watling, R.J. & Watling, H.R. 1982f. Metal surveys in South African estuaries. VI. Sundays River. Water SA 8: 192-195.
- Watling, R.J. & Watling, H.R. 1983. Metal surveys in South African estuaries. VII. Bushmans, Kariega, Kowie and Great Fish Rivers. Water SA 9: 66-70
- Watling, R.J., Watling, H.R. & Butler, L.R.P. 1980a. The monitoring of Knysna lagoon for trace metals. CSIR (Pretoria) Special Reports FIS 117 and FIS 165.
- Watling, R.J., Watling, H.R. & Butler, L.R.P. 1980b. National Physical Research Laboratory: Internal Report on (A) The distribution of trace metals in the Wilderness Lakes and Algoa Bay areas; (B) The monitoring of Knysna Lagoon for trace elements; (C) Trace metal monitoring of the south-eastern Cape, & (D) A study on the chemical speciation of toxic metals in the environment and their determination. National Physical Research Laboratory Report FIS 204.
- Watt-Pringle, P. & Strydom, N.A. 2003. Habitat use by larval fishes in a temperate South African surf zone. Estuarine, Coastal and Shelf Science 58: 765-774.
- Wearne, W.D. 1965. Historical notes on conditions at the St Lucia Lake and Environs. Manuscript prepared for the Commission of Inquiry into the alleged threat to animal and plant life in St Lucia Lake. Natal Parks Board, Pietermaritzburg, Unpublished Report: 42 pp.
- Webb, P., Perissinotto, R. & Wooldridge, T. 1987. Feeding of *Mesopodopsis slabberi* (Crustacea, Mysidacea) on naturally occurring phytoplankton. Marine Ecology Progress Series 38: 115-123.
- Webb, P. & Wooldridge, T.H. 1989. Diet elucidation: supplementary inferences from mysid feeding appendage morphology. South African Journal of Zoology 24: 106-109.
- Webb, P. & Wooldridge, T.H. & Schlacher, T. 1997. Distribution and osmoregulation in four species of mysid shrimp. Comparative Biochemistry Physiology 118A: 427-431.

- Weerts, S.P. 2002. Habitat utilisation by juvenile fishes in Mhlatuze Estuary and Richards Bay harbour. MSc thesis, University of Zululand, Durban.
- Weerts, S.P., Cilliers, G. & Cyrus, D.P. 2003. Estuarine macrocrustacea of Richards Bay harbour, South Africa, with particular reference to the penaeid prawns. African Zoology 38(2): 286-296.
- Weerts, S.P. & Cyrus, D.P. 1998/99. A review of the ichthyofauna of the Mhlathuze Estuary. Southern African Journal of Aquatic Sciences 24: 99-110.
- Weerts, S.P. & Cyrus, D.P. 2001. The ichthyofauna of the Mhlathuze coastal lakes: some preliminary results. African Journal of Aquatic Science 26: 99-107.
- Weerts, S.P. & Cyrus, D.P. 2002a. Occurrence of young and small-sized fishes in different habitats within a subtropical South African estuary and adjacent harbour. Marine and Freshwater Research 53: 447-456.
- Weerts, S.P. & Cyrus, D.P. 2002b. Recruitment, settlement and abundance of sparids in adjacent estuarine embayments: KwaZulu-Natal, South Africa. Journal of Fish Biology 61: 265.
- Weerts, S.P., Cyrus, D.P. & Forbes, A.T. 1997. The diet of juvenile *Sillago sihama* (Forsskal, 1775) from three estuarine systems in KwaZulu-Natal. Water SA 23: 95-100.
- Weisser, P.J. & Howard-Williams, C. 1982. The vegetation of the Wilderness lakes system and the macrophyte encroachment problem. Bontebok 2: 19-40.
- Weiss, H.W. & Midgley, D.C. 1976. The influence on St Lucia estuary of changes in the Mfolozi. In: Heydorn, A.E.F. (ed.), Proceedings of the St Lucia Scientific Advisory Council Workshop Meeting Charters Creek 15-17 February 1976. Paper 5: 15 pp. Natal Parks, Game and Fish Preservation Board, Pietermaritzburg.
- Weisser, P.J., Whitfield, A.K. & Hall, C.M. 1992. The recovery and dynamics of submerged aquatic macrophyte vegetation in the Wilderness lakes, southern Cape. Bothalia 22: 283-288.
- Wepener, V. & Vermeulen, L.A. 1998/99. Comments on the water quality of the Mhlathuze Estuary in relation to determining the Ecological Integrity Class. Southern African Journal of Aquatic Sciences 24: 86-98.
- Wepener, V., Cyrus, D.P., Vermeulen, L.A., O'Brien, G.C. & Wade, P. 2006. Development of a water quality index for estuarine water quality management in South Africa. WRC Report No. 1163/1/06: 118.
- White, P.N. & Bruton, M.N. 1983. Food and feeding mechanisms of *Gilchristella aestuarius* (Pisces: Clupeidae). South African Journal of Zoology 18: 31-36.
- Whitfield, A.K. 1976. An investigation of the family Mugilidae in St, Lucia, Zululand, with special reference to predation and population densities. In: Heydorn, A.E.F. (ed.), Proceedings of the St Lucia Scientific Advisory Council Workshop Meeting Charters Creek 15-17 February 1976. Paper 17: 12 pp. Natal Parks, Game and Fish Preservation Board, Pietermaritzburg.
- Whitfield, A.K. 1977a. Predation of fish in Lake St Lucia, Zululand. MSc thesis, University of Natal, Pietermaritzburg.
- Whitfield, A.K. 1977b. New life for St Lucia. South African Panorama 22: 48-49.
- Whitfield, A.K. 1977c. The future of aquatic birds at Lake St Lucia. Bokmakierie 29: 24-25.
- Whitfield, A.K. 1978a. The importance of the tidal cycle to wading birds on mud flats. Bokmakierie 30(1): 24-25.
- Whitfield, A.K. 1978b. Relationship between fish and piscivorous bird densities at Lake St Lucia. South African Journal of Science 74: 478.
- Whitfield, A.K. 1978c. Pied kingfisher catches two fishes in one dive. Ostrich 49: 45.

- Whitfield, A.K. 1979. Field observations on the lepidophagous teleost *Terapon jarbua* (Forskal). Environmental Biology of Fishes 4: 171-172.
- Whitfield, A.K. 1980a. A quantitative study of the trophic relationships within the fish community of the Mhlanga estuary, South Africa. Estuarine and Coastal Marine Science 10: 417-435.
- Whitfield, A.K. 1980b. Distribution of fishes in the Mhlanga estuary in relation to food resources. South African Journal of Zoology 15: 159-165.
- Whitfield, A.K. 1980c. Factors influencing the recruitment of juvenile fishes into the Mhlanga estuary. South African Journal of Zoology 15: 166-169.
- Whitfield, A.K. 1980d. Food chains in Lake St Lucia. In: Bruton, M.N. & Cooper, K.H. (eds), Studies on the Ecology of Maputaland, pp. 427-431. Rhodes University, Grahamstown and Wildlife Society, Durban.
- Whitfield, A.K. 1980e. A checklist of fish species recorded from Maputaland estuarine systems. In: Bruton, M.N. & Cooper, K.H. (eds), Studies on the Ecology of Maputaland, pp. 204-209. Rhodes University, Grahamstown and Wildlife Society, Durban.
- Whitfield, A.K. 1982. Trophic relationships and resource utilization within the fish communities of the Mhlanga and Swartvlei estuarine systems. PhD thesis, University of Natal, Pietermaritzburg.
- Whitfield, A.K. 1983. Factors influencing the utilization of southern African estuaries by fishes. South African Journal of Science 79: 362-365.
- Whitfield, A.K. 1984. The effects of prolonged aquatic macrophyte senescence on the biology of the dominant fish species in a southern African coastal lake. Estuarine, Coastal and Shelf Science 18: 315-329.
- Whitfield, A.K. 1985. The role of zooplankton in the feeding ecology of fish fry from some southern African estuaries. South African Journal of Zoology 20: 166-171.
- Whitfield, A.K. 1986a. Fish community structure response to major habitat changes within the littoral zone of an estuarine coastal lake. Environmental Biology of Fishes 17: 41-51.
- Whitfield, A.K. 1986b. Predation by whitebreasted cormorants on fishes in a southern Cape estuarine system. Ostrich 57: 248-249.
- Whitfield, A.K. 1987a. Feeding ecology of marine fish species in Cape estuaries. The Naturalist 31(1): 37-41.
- Whitfield, A.K. 1987b. Feeding ecology of some estuarine fish. Ichthos 16: 16-17.
- Whitfield, A.K. 1988a. The role of tides in redistributing macrodetrital aggregates within the Swartvlei estuary. Estuaries 11: 152-159.
- Whitfield, A.K. 1988b. The fish community of the Swartvlei estuary and the influence of food availability on resource utilization. Estuaries 11: 160-170.
- Whitfield, A.K. 1988c. Springing mullet, snapping crocodiles, swirling sharks and swimming pelicans. Ichthos 18: 19.
- Whitfield, A.K. 1988d. Why do mullet jump? Ichthos 18: 20.
- Whitfield, A.K. 1989a. Ichthyoplankton interchange in the mouth region of a southern African estuary. Marine Ecology Progress Series 54: 25-33.
- Whitfield, A.K. 1989b. Fish larval composition, abundance and seasonality in a southern African estuarine lake. South African Journal of Zoology 24: 217-224.
- Whitfield, A.K. 1989c. Ichthyoplankton in a southern African surf zone: nursery area for the postlarvae of estuarine associated fish species? Estuarine, Coastal and Shelf Science 29: 533-547.

- Whitfield, A.K. 1989d. The benthic invertebrate community of a southern Cape estuary: structure and possible food sources. Transactions of the Royal Society of South Africa 47: 159-179.
- Whitfield, A.K. 1989e. Paradise lagoon or paradise lost? Ichthos 22: 2-3.
- Whitfield, A.K. 1989f. The restoration of Paradise lagoon. Ichthos 23: 14-15.
- Whitfield, A.K. 1989g. Estuarine fishes of southern Africa. Ichthos 24: 12-13.
- Whitfield, A.K. 1990a. Life-history styles of fishes in South African estuaries. Environmental Biology of Fishes 28: 295-308.
- Whitfield, A.K. 1990b. Estuarine fishes, illustrated by the spotted grunter. In: van der Elst, R.P. (ed.), Marine Recreational Fishing: Resource Usage, Management and Research, pp. 73-75. South African National Scientific Programmes Report No. 167: 126 pp.
- Whitfield, A.K. 1990c. Estuaries. In: Herbst, J.F. & Shackleton, L. (eds), Marine Science and Technology in South Africa, pp. 24-25. Foundation for Research Development, Pretoria.
- Whitfield, A.K. 1992a, Juvenile fish recruitment over an estuarine sand bar, Ichthos 36: 23.
- Whitfield, A.K. 1992b. A characterization of southern African estuarine systems. Southern African Journal of Aquatic Sciences 18: 89-103.
- Whitfield, A.K. 1992c. Why should we study fishes in estuaries? Ichthos 33: 5.
- Whitfield, A.K. 1992d. Estuarine research. Ichthos 35: 10-11.
- Whitfield, A.K. 1993a. Fish biomass estimates from the littoral zone of an estuarine coastal lake. Estuaries 16: 280-289.
- Whitfield, A.K. 1993b. Preliminary evaluation of the impact of the proposed dam on the ecology of the Haga Haga River and estuary. In: Impact assessment: evaluation of proposed dam site on the Haga Haga River. Pollution Control Technologies, East London, Report No. 2/1993.
- Whitfield, A.K. 1993c. Why are there so few freshwater fish species in our estuaries? Ichthos 37: 23.
- Whitfield, A.K. 1994a. Abundance of larval and 0+ juvenile marine fishes in the lower reaches of three southern African estuaries with differing freshwater inputs. Marine Ecology Progress Series 105: 257-267.
- Whitfield, A.K. 1994b. Bigfin mudskipper found in Kariega estuary. Ichthos 43: 14-15.
- Whitfield, A.K. 1994c. Fish species diversity in southern African estuarine systems: an evolutionary perspective. Environmental Biology of Fishes 40: 37-48.
- Whitfield, A.K. 1994d. An estuary-association classification for the fishes of southern Africa. South African Journal of Science 90: 411-417.
- Whitfield, A.K. 1994e. A review of ichthyofaunal biodiversity in southern African estuarine systems. In: Teugels, G.G., Guégan, J.F. & Albaret, J.J. (eds), Biological diversity of African fresh- and brackish water fishes. Annales du Musée Royal de l'Afrique Centrale, Tervuren, Belgique 275: 149-163.
- Whitfield, A.K. 1994f. Voracious little predators. Ichthos 41: 12.
- Whitfield, A.K. 1995a. Threatened fishes of the world: *Syngnathus watermeyeri* Smith, 1963 (Syngnathidae). Environmental Biology of Fishes 43: 152.
- Whitfield, A.K. 1995b. Threatened fishes of the world: *Hippocampus capensis* Boulenger, 1900 (Syngnathidae). Environmental Biology of Fishes 44: 362.
- Whitfield, A.K. 1995c. Mass mortalities of fish in South African estuaries. Southern African Journal of Aquatic Sciences 21: 29-34.

- Whitfield, A.K. 1996a. Fishes and the environmental status of South African estuaries. Fisheries Management and Ecology 3: 45-57.
- Whitfield, A.K. 1996b. Threatened fishes of the world: *Clinus spatulatus* Bennett, 1983 (Clinidae). Environmental Biology of Fishes 46: 26.
- Whitfield, A.K. 1996c. A review of factors influencing fish utilization of South African estuaries. Transactions of the Royal Society of South Africa 51: 115-137.
- Whitfield, A.K. 1996d. A review of estuarine ichthyology in South Africa over the past 50 years. Transactions of the Royal Society of South Africa 51: 79-89.
- Whitfield, A.K. 1997. Fish conservation in South African estuaries. Aquatic Conservation: Marine and Freshwater Ecosystems 7: 1-11.
- Whitfield, A.K. 1998. Biology and ecology of fishes in southern African estuaries. Ichthyological Monographs of the J.L.B. Smith Institute of Ichthyology 2: 223 pp.
- Whitfield, A.K. 1999. Ichthyofaunal assemblages in estuaries: A South African case study. Reviews in Fish Biology and Fisheries 9(2): 151-186.
- Whitfield, A.K. 2000. Available scientific information on individual South African estuarine systems. Water Research Commission Report No. 577/3/00: 217 pp.
- Whitfield, A.K. 2001a. Structure and functioning. In: Breen, C.M. & McKenzie, M. (eds), Managing Estuaries in South Africa. An introduction, pp. 10-19. Institute of Natural Resources, Pietermaritzburg.
- Whitfield, A.K. 2001b. Estuaries and people. SA Waterbulletin 27(6): 12-13.
- Whitfield, A.K. 2002. The estuarine ecoregion. In: le Roux, J. (ed.), The Biodiversity of South Africa 2002, pp. 22-23. Struik Publishers, Cape Town.
- Whitfield, A.K. 2005a. Langebaan A new type of estuary? African Journal of Aquatic Science 30(2): 207-209.
- Whitfield, A.K. 2005b. Preliminary documentation and assessment of fish diversity in sub-Saharan African estuaries. African Journal of Marine Science 27(1): 307-324.
- Whitfield, A.K. 2005c. Fishes and freshwater in southern African estuaries A review. Aquatic Living Resources 18: 275-289.
- Whitfield, A.K. 2010. A century of fish research in South African estuaries. African Journal of Aquatic Science 35(3): 211-225.
- Whitfield, A.K., Adams, J.B., Bate, G.C., Bezuidenhout, K., Bornman, T.G., Cowley, P.D., Froneman, P.W., Gama, P.T., James, N.C., Mackenzie, B., Riddin, T., Snow, G.C., Strydom, N.A., Taljaard, S., Terörde, A.I., Theron, A.K., Turpie, J.K., van Niekerk, L., Vorwerk, P.D. & Wooldridge, T.H. 2008. A multidisciplinary study of a small, temporarily open/closed South African estuary, with particular emphasis on the influence of mouth state on the ecology of the system. African Journal of Marine Science 30(3), 453-473.
- Whitfield, A.K., Allanson, B.R. & Heinecken, T.J.E. 1983. Report No. 22: Swartvlei (CMS 11). In: Heydorn, A.E.F. & Grindley, J.R. (eds), Estuaries of the Cape. Part II. Synopses of Available Information on Individual Systems. CSIR Research Report 421: 62 pp.
- Whitfield, A.K. & Bate, G.C. (eds) 2007. A review of information on temporarily open/closed estuaries in the warm and cool temperate biogeographic regions of South Africa, with particular emphasis on the influence of river flow on these systems. WRC Report No. 1581/1/07: 214 pp.
- Whitfield, A.K., Bate, G.C., Adams, J.B., Cowley, P.D., Froneman, P.W., Gama, P.T., Strydom, N.A., Taljaard, S., Theron, A.K., Turpie, J.K., van Niekerk, L. & Wooldridge, T.H. 2012a. A review of the ecology and

- management of temporarily open/closed estuaries in South Africa, with particular emphasis on river flow and mouth state as primary drivers of these systems. African Journal of Marine Science 34(2): 163–180.
- Whitfield, A.K., Bate, G.C., Forbes, T. & Taylor, R.H. 2013. Relinkage of the Mfolozi River to the St Lucia estuarine system urgent imperative for the long-term management of a Ramsar and World Heritage Site. Aquatic Ecosystem Health & Management 16(1): 104-110.
- Whitfield, A.K., Beckley, L.E., Bennett, B., Branch, G.M., Kok, H.M., Potter, I.C. & van der Elst, R.P. 1989. Composition, species richness and similarity of ichthyofaunas in eelgrass *Zostera capensis* beds of southern Africa. South African Journal of Marine Science 8: 251-259.
- Whitfield, A.K. & Blaber, S.J.M. 1976. The effects of temperature and salinity on *Tilapia rendalli* Boulenger 1896. Journal of Fish Biology 9: 99-104.
- Whitfield, A.K. & Blaber, S.J.M. 1978a. Resource segregation among iliophagus fish in Lake St Lucia, Zululand. Environmental Biology of Fishes 3: 293-296.
- Whitfield, A.K. & Blaber, S.J.M. 1978b. Food and feeding ecology of piscivorous fishes at Lake St Lucia, Zululand. Journal of Fish Biology 13: 675-691.
- Whitfield, A.K. & Blaber, S.J.M. 1978c. Distribution, movements and fecundity of Mugilidae at Lake St Lucia. Lammergeyer 26: 53-63.
- Whitfield, A.K. & Blaber, S.J.M. 1978d. Scale-eating habits of the marine teleost *Terapon jarbua* (Forskål). Journal of Fish Biology 12: 61-70.
- Whitfield, A.K. & Blaber, S.J.M. 1978e. Feeding ecology of piscivorous birds at Lake St Lucia. Part 1: Diving birds. Ostrich 49: 185-198.
- Whitfield, A.K. & Blaber, S.J.M. 1979a. Feeding ecology of piscivorous birds at Lake St Lucia. Part 2: Wading birds. Ostrich 50: 1-9.
- Whitfield, A.K. & Blaber, S.J.M. 1979b. Feeding ecology of piscivorous birds at Lake St Lucia. Part 3: Swimming birds. Ostrich 50: 10-20.
- Whitfield, A.K. & Blaber, S.J.M. 1979c. Predation on striped mullet (*Mugil cephalus*) by *Crocodylus niloticus* at St Lucia, South Africa. Copeia 1979: 266-269.
- Whitfield, A.K. & Blaber, S.J.M. 1979d. The distribution of the freshwater cichlid *Sarotherodon mossambicus* in estuarine systems. Environmental Biology of Fishes 4: 77-81.
- Whitfield, A.K. & Blaber, S.J.M. 1980. The diet of *Atilax paludinosus* (water mongoose) at St Lucia, South Africa. Mammalia 44: 315-318.
- Whitfield, A.K., Blaber, S.J.M. & Cyrus, D.P. 1981. Salinity ranges of some southern African fish species occurring in estuaries. South African Journal of Zoology 16: 151-155.
- Whitfield, A.K. & Bok, A.H. 1998. Estuarine fishes. In: Lubke, R.A. & de Moor, I.J. (eds), Field Guide to the Eastern and Southern Cape Coasts. pp. 205-215. University of Cape Town Press, Cape Town.
- Whitfield, A.K. & Bruton, M.N. 1989. Some biological implications of reduced fresh water inflow into eastern Cape estuaries: a preliminary assessment. South African Journal of Science 85: 691-695.
- Whitfield, A.K. & Bruton, M.N. 1996. Extinction of the river pipefish *Syngnathus watermeyeri* in the Eastern Cape Province, South Africa. South African Journal of Science 92: 59-60.
- Whitfield, A.K. & Cowley, P.D. 2010. The status of fish conservation in South African estuaries. Journal of Fish Biology 76: 2067-2089.
- Whitfield, A.K. & Cyrus, D.P. 1978. Feeding succession and zonation of aquatic birds at False Bay, Lake St Lucia. Ostrich 49: 8-15.

- Whitfield, A.K. & Elliott, M. 2002. Fishes as indicators of environmental and ecological changes within estuaries: a review of progress and some suggestions for the future. Journal of Fish Biology 61 (Supplement A): 229-250.
- Whitfield, A.K., Elliott, M., Basset, A., Blaber, S.J.M. & West, R.J. 2012b. Paradigms in estuarine ecology a review of the Remane diagram with a suggested revised model for estuaries. Estuarine, Coastal and Shelf Science 97: 78-90.
- Whitfield, A.K. & Harrison, T.D. 1996. *Gilchristella aestuaria* (Pisces: Clupeidae) biomass and consumption of zooplankton in the Sundays Estuary. South African Journal of Marine Science 17, 49-53.
- Whitfield, A.K. & Harrison, T.D. 2003. River flow and fish abundance in a South African estuary. Journal of Fish Biology 62: 1467-1472.
- Whitfield, A.K. & Harrison, T.D. 2008. Fishes as indicators of estuarine health and estuarine importance. In: Encyclopedia of Ecology, Volume 2, Ecological Indicators. Jorgensen, S.E. & Fath, B.D. (eds), pp. 1593-1599. Elsevier, Oxford.
- Whitfield, A.K. & Heeg, J. 1977. On the life cycles of the cestode *Ptychobothrium belones* and nematodes of the genus *Contracaecum* from Lake St Lucia, Zululand. South African Journal of Science 73: 121-122.
- Whitfield, A.K. & Kok, H.M. 1992. Recruitment of juvenile marine fishes into permanently open and seasonally open estuarine systems on the southern coast of South Africa. Ichthyological Bulletin of the J.L.B. Smith Institute of Ichthyology 57: 1-39.
- Whitfield, A.K. & Lubke, R.A. 1998. Estuarine and coastal lake ecology. In: Lubke, R.A. & de Moor, I.J. (eds), Field Guide to the Eastern and Southern Cape Coasts, pp. 216-231. University of Cape Town Press, Cape Town.
- Whitfield, A.K. & Marais, J.F.K. 1999. The ichthyofauna. In: Allanson, B.R. & Baird, D. (eds), Estuaries of South Africa, pp. 209-233. Cambridge University Press, Cambridge.
- Whitfield, A.K., Panfili, J. & Durand, J.D. 2012c. A global review of the cosmopolitan flathead mullet *Mugil cephalus* Linnaeus 1758 (Teleostei: Mugilidae), with emphasis on the biology, genetics, ecology and fisheries aspects of this apparent species complex. Reviews in Fish Biology and Fisheries 22(3): 641-681.
- Whitfield, A.K. & Paterson, A.W. 1995. Flood-associated mass mortality of fishes in the Sundays estuary. Water SA 21(4): 385-389.
- Whitfield, A.K. & Paterson, A.W. 2003. Distribution patterns of fishes in a freshwater deprived Eastern Cape estuary, with particular emphasis on the geographical headwater region. Water SA 29(1): 61-67.
- Whitfield, A.K., Paterson, A.W., Bok, A.H. & Kok, H.M. 1994. A comparison of the ichthyofaunas in two permanently open eastern Cape estuaries. South African Journal of Zoology 29: 175-185.
- Whitfield, A.K. & Swart, D.H. 1990. South African estuaries a precious resource. Ichthos 27: 4-6.
- Whitfield, A.K. & Taylor, R. 2009. A review of the importance of freshwater inflow to the future conservation of Lake St Lucia. Aquatic Conservation: Marine and Freshwater Ecosystems 19: 838-848.
- Whitfield, A.K., Taylor, R.H., Fox, C. & Cyrus, D.P. 2006. Fishes and salinities in the St Lucia system A review. Reviews in Fish Biology and Fisheries 16: 1-20.
- Whitfield, A.K., Taylor, R.H., Grange, N., Cowley, P.D., Wooldridge, T.H., Adams, J.B. & Bate, G.C. 2000. Functional ecosystems: estuaries. In: Durham, B.D. & Pauw, J.C. (eds), Summary Marine Biodiversity Status Report for South Africa, pp. 6-9. National Research Foundation, Pretoria.
- Whitfield, A.K. & Ter Morshuizen, L.D. 1992. Is the river pipefish extinct? Conserva 7: 21.
- Whitfield, A.K. & Wood, A.D. (ed.) 2003. Studies on the river-estuary interface region of selected Eastern Cape estuaries. Water Research Commission Report No. 756/1/03: 313 pp.

- Whitfield, A.K. & Wooldridge, T.H. 1994. Changes in freshwater supplies to southern African estuaries: some theoretical and practical considerations. In: Dyer, K.R. & Orth, R.J. (eds). Changes in Fluxes in Estuaries: Implications from Science to Management, pp. 41-50. Olsen & Olsen, Fredensborg, Denmark.
- Williams, A.J. 1986. Wetland birds at the Orange River mouth and their conservation significance. Bontebok 5: 17-23.
- Williams, A.J. & Randall, R.M. 1995. Pelecaniform birds in South African wetlands. In: Cowan, G.I. (ed.), Wetlands of South Africa, pp. 147-161. Department of Environmental Affairs and Tourism, Pretoria.
- Willis, J.P. 1985. The bathymetry, environmental parameters and sediments of the Bot River estuary, S.W. Cape Province. Transactions of the Royal Society of South Africa 45: 253-284.
- Willis, J.P., Fortuin, H.H.G. & Eagle, G.A. 1977. A preliminary report on the geochemistry of recent sediments in Saldanha Bay and Langebaan lagoon. Transactions of the Royal Society of South Africa 42: 497-509.
- Winch, J.J.W.W. & Hodgson, A.N. 2007. The effect of temperature and salinity on oxygen consumption in the brachyuran crab *Cyclograpsus punctatus* (Crustacea: Decapoda: Grapsidae). African Zoology 42(1), 118-123.
- Winter, M.F. 1975. A pebble analysis of the Lake St Lucia Pleistocene barrier complex, Zululand. BSc project, University of Natal, Pietermaritzburg.
- Winter, P.E.D. 1979. Studies on the distribution, seasonal abundance and diversity of the Swartkops estuary ichthyofauna. MSc thesis, University of Port Elizabeth, Port Elizabeth.
- Winter, P.E.D. 1990. The estuarine-marine exchange of dissolved and particulate material at the Swartkops River estuary, Algoa Bay, South Africa. PhD thesis, University of Port Elizabeth, Port Elizabeth.
- Winter, P.E.D. & Baird, D. 1991. The exchange of phosphate between the Swartkops estuary and Algoa Bay. South African Journal of Science 87: 192-197.
- Winter, P.E.D., Schlacher, T. & Baird, D. 1996. Carbon flux between an estuary and the ocean: a case for upwelling. Hydrobiologia 337: 123-132.
- Wiseman, K.A., Burns, M.E.R. & Vernon, C.J. 1993. Report No. 42: Nahoon (CSE 44), Qinira (CSE 45) and Gqunube (CSE 46). In: Morant, P.D. (ed.), Estuaries of the Cape. Part II. Synopses of Available Information on Individual Systems. CSIR Research Report No. 441: 136 pp.
- Wiseman, K.A. & Sowman, M.R. 1992. An evaluation of the potential for restoring degraded estuaries in South Africa. Water SA 18: 13-19.
- Wood, A.D. 2010. A field guide to the ecology of temporarily open/closed estuaries in South Africa. SAIAB, Grahamstown & WRC, Pretoria.
- Wood, A., Cowley, P.C. & Paterson, A. 2003. Protocols contributing to the management of estuaries in South Africa, with a particular emphasis on the Eastern Cape Province. Volume 2 Report C: A classification system for Eastern Cape Estuaries, with management guidelines for the sustainable use of their living resources. CES Report.
- Wooldridge, T.H. 1974. A study of the zooplankton of two Pondoland estuaries. MSc thesis, University of Port Elizabeth, Port Elizabeth.
- Wooldridge, T.H. 1975. Pondoland estuaries. The Eastern Cape Naturalist 56: 28-29.
- Wooldridge, T.H. 1976. The zooplankton of the Msikaba estuary. Zoologica Africana 11: 23-44.
- Wooldridge, T.H. 1977. The zooplankton of the Mngazana, a mangrove estuary in Transkei, southern Africa. Zoologica Africana 12: 307-322.

- Wooldridge, T.H. 1979. Studies on the biology and ecology of estuarine copepoda, mysidacea and the beach mysid, *Gastrosaccus psammodytes* in the eastern Cape, South Africa. PhD thesis, University of Port Elizabeth, Port Elizabeth.
- Wooldridge, T.H. 1986a. Distribution, population dynamics and estimates of production for the estuarine mysid, *Rhopalophthalmus terranatalis*. Estuarine, Coastal and Shelf Science 23: 205-223.
- Wooldridge, T.H. (ed.) 1986b. East London programme final report. Institute for Coastal Research, University of Port Elizabeth, Report No. 7: 602 pp.
- Wooldridge, T.H. 1988. Estuaries on the south-east coast of southern Africa. In: Farbicus, M.P. & Heath, E.T. (ed.), The coastline between the Kei and Chalumna Rivers: proposals for future development. Institute for Planning Research, Report No. 34: 90-98.
- Wooldridge, T.H. 1991. Exchange of two species of decapod larvae across an estuarine mouth inlet and implications of anthropogenic changes in the frequency and duration of mouth closure. South African Journal of Science 87: 519-525.
- Wooldridge, T.H. 1992. Ecology of the area proposed for the extension of the Fishwater flats water reclamation works. In: Bate, G.C. & McLachlan, A. (ed.), Integrated Environmental Management Plan for the Proposed Extensions to the Fishwater Flats Water Reclamation Works. Institute for Coastal Research, University of Port Elizabeth, Report No. C18: 117 pp.
- Wooldridge, T.H. 1994a. The effect of periodic inlet closure on recruitment in the estuarine mudprawn, *Upogebia africana* (Ortmann). In: Dyer, K.R. & Orth, R.J. (eds), Changes in Fluxes in Estuaries: Implications from Science to Management, pp. 329-333. Olsen & Olsen, Fredensborg, Denmark.
- Wooldridge, T.H. 1994b. Ecological considerations. Chapter 8. In: Committee of State Road Authorities, South Africa. Guidelines for the hydraulic design and maintenance of river crossings. Volume 1, Hydraulics, Hydrology and Ecology. Technical Recommendations for Highways (TRH) 25, Department of Transport: 3 pp.
- Wooldridge, T.H. 1998. Estuarine invertebrates. In: Lubke, R.A. & de Moor, I.J. (eds), Field Guide to the Eastern and Southern Cape Coasts, pp. 198-204. University of Cape Town Press, Cape Town.
- Wooldridge, T.H. 1999. Estuarine zooplankton community structure and dynamics. In: Allanson, B.R. & Baird, D. (eds), Estuaries of South Africa, pp. 141-166. Cambridge University Press, Cambridge.
- Wooldridge, T.H. 2007. Biotic response to altered freshwater inflow patterns to the Kromme River Estuary, South Africa. WIT Transactions on Ecology and the Environment 103: 687-696.
- Wooldridge, T.H. 2010. Characterization of the mesozooplankton community in response to contrasting estuarine salinity gradients in the Eastern Cape, South Africa. African Journal of Aquatic Science 35: 173-184.
- Wooldridge, T.H. & Bailey, C. 1982. Euryhaline zooplankton of the Sundays estuary and notes on trophic relations. South African Journal of Zoology 17: 151-163.
- Wooldridge, T.H. & Callahan, R. 2000. The effects of a single artificial freshwater release into the Kromme Estuary. 3: Estuarine zooplankton response. Water SA 26: 311-318.
- Wooldridge, T.H. & Deyzel, S.H.P. 2009a. The subtidal macrozoobenthos of the river-dominated Great Berg Estuary. Transactions of the Royal Society of South Africa 64(2): 204-218.
- Wooldridge, T.H. & Deyzel, S.H.P. 2009b. Temperature and salinity as abiotic drivers of zooplankton community dynamics in the Great Berg Estuary. Transactions of the Royal Society of South Africa 64(2): 219-237.
- Wooldridge, T.H. & Deyzel, S.H.P. 2012. Variability in estuarine water temperature gradients and influence on the distribution of zooplankton: a biogeographical perspective. African Journal of Marine Science 34(4): 465-477.

- Wooldridge, T.H. & Erasmus, T. 1980. Utilization of tidal currents by estuarine zooplankton. Estuarine and Coastal Marine Science 11: 107-114.
- Wooldridge, T.H. & Loubser, H. 1996. Larval release rhythms and tidal exchange in the estuarine mudprawn, *Upogebia africana*. Hydrobiologia 337: 113-121.
- Wooldridge, T.H. & Melville-Smith, R. 1979. Copepod succession in two South African estuaries. Journal of Plankton Research 1: 329-341.
- Wooldridge, T.H. & Wallace, J.H. 1977. Nature conservation problems in the Seekoei Estuary. Zoology Department, University of Port Elizabeth, Unpublished report: 3 pp.
- Wooldridge, T.H. & Webb, P. 1988. Predator-prey interactions between two species of estuarine mysid shrimps. Marine Ecology Progress Series 50: 21-28.
- Wortmann, J. 1999. A modelling approach for determining the fresh water requirements of estuarine macrophytes. PhD thesis, University of KwaZulu-Natal, Durban.
- Wortmann, J., Hearne, J.W. & Adams, J.B. 1997. A mathematical model of an estuarine seagrass. Ecological Modelling 98: 137-149.
- Wortmann, J., Hearne, J.W. & Adams, J.B. 1998. Evaluating the effects of freshwater inflow on the distribution of estuarine macrophytes. Ecological Modelling 106: 213-232.
- Wright, C.I. 1990. The sediment dynamics of St Lucia estuary mouth, Zululand, South Africa. MSc thesis, University of Natal, Durban.
- Wright, C.I. 1993. St Lucia an embattled estuary. African Wildlife 47: 259-263.
- Wright, C.I. 1995. The sediment dynamics of St Lucia and Mfolozi estuary mouths, Zululand, South Africa. Geological Survey of South Africa Bulletin 109.
- Wright, C.I., Lindsay, P. & Cooper, J.A.G. 1997. The effect of sedimentary processes on the ecology of the mangrove-lined Kosi estuary/lake system, South Africa. Mangroves and Saltmarshes 1(2): 79-94.
- Wright, C.I., McMillan, I.K. & Mason, T.R. 1990. Foraminifera and sedimentation patterns in St Lucia estuary mouth, Zululand, South Africa. South African Journal of Geology 93(4): 592-601.
- Wright, C.I. & Mason, T.R. 1990. Sedimentary environment and facies of St Lucia estuary mouth, Zululand, South Africa. Journal of African Earth Science 11: 411-420.
- Wright, C.I. & Mason, T.R. 1993. Management and sediment dynamics of St Lucia estuary mouth, Zululand, South Africa. Environmental Geology 56: 93-118.
- Wynberg, R.P. & Branch, G.M. 1991. An assessment of bait-collecting for *Callianassa kraussi* in Langebaan lagoon, Western Cape, and of associated avian predation. South African Journal of Marine Science 11: 141-152.
- Wynberg, R.P. & Branch, G.M. 1994. Disturbance associated with bait-collecting for sandprawns (*Callianassa kraussi*) and mudprawns (*Upogebia africana*): long-term effects on the biota of intertidal sandflats. Journal of Marine Research 52: 523-528.
- Yeld, J. 1994. Rietvlei wetlands another St Lucia-type controversy. African Wildlife 48: 7-8.
- Yssel, S. 1986. Introducing the Knysna estuary: dynamics, damage and demand. Custos 15: 19-21.
- Zietsman, I. 2004. Hydrodynamics of temporarily open estuaries, with case studies of Mhlanga and Mdloti. MSc thesis, University of KwaZulu-Natal, Pietermaritzburg.
- Zhang, P., Schumann, E.H. & Shone, R.W. 1995. Effects of a storm surge coincident with a high spring tide in the Gamtoos estuary, May 1992. South African Journal of Science 91: 412-414.

- Zoutendyk, P. & Bickerton, I. 1988. Burrow identification of some estuarine organisms. South African Journal of Zoology 23: 235-238.
- Zwamborn, J.A. 1980. Small-craft harbour and launching site. Preliminary evaluation. Volume IV: south coast Groot Kei River to Cape Point, Part 1: Groot Kei to Knysna. CSIR Report No. T/SEA 8012.

ESTUARINE INDEX

NBA = 2011 National Biodiversity Assessment of the condition/health of South African estuaries.

Estuary	Page	Classification	Information	Condition	NBA
Amanzimnyama	96	Temporarily open/closed	Poor	Excellent	Good
Baakens	47	Canalized estuary	Poor	Poor	Poor
Beechamwood	86	Temporarily open/closed	Nil	Excellent	Excellent
Bilanhlolo	124	Temporarily open/closed	Poor	Fair	Fair
Bira	58	Temporarily open/closed	Poor	Good	Good
Blind	68	Temporarily open/closed	Poor	Poor	Fair
Blinde	29	Temporarily open/closed	Poor	Good	Good
Bloukrans	39	River mouth	Poor	Good	Excellent
Boboyi	127	Temporarily open/closed	Poor	Fair	Fair
Boknes	50	Temporarily open/closed	Poor	Fair	Fair
Bokramspruit	16	Temporarily open/closed	Poor	Fair	Fair
Bot/Kleinmond	23	Estuarine lake	Moderate	Fair	Fair
Breede	27	Permanently open estuary	Moderate	Fair	Good
Buffalo	67	Permanently open estuary	Poor	Fair	Fair
Buffels (East)	22	Temporarily open/closed	Poor	Good	Good
Bulolo	106	Temporarily open/closed	Poor	Good	Good
Bulungula	96	Temporarily open/closed	Poor	Good	Good
Bulura	71	Temporarily open/closed	Poor	Good	Good
Bushmans	50	Permanently open estuary	Moderate	Fair	Fair
Cebe	81	Temporarily open/closed	Poor	Good	Good
Cefane	72	Temporarily open/closed	Poor	Good	Good
Cintsa	72	Temporarily open/closed	Poor	Good	Fair
Cunge	71	Temporarily open/closed	Poor	Good	Good
Cwili	76	Temporarily open/closed	Poor	Good	Good
Damba	130	Temporarily open/closed	Poor	Fair	Fair
Diep	14	Temporarily open/closed	Moderate	Poor	Poor
Duiwenhoks	28	Permanently open estuary	Poor	Good	Good
Durban Bay	144	Estuarine bay	Moderate	Poor	Poor
Dwesa	89	Temporarily open/closed	Nil	Excellent	None
Eerste	19	Temporarily open/closed	Poor	Poor	Poor
Elands	41	River mouth	Poor	Good	Excellent
Elandsbos	40	River mouth	Poor	Good	Excellent
Fafa	135	Temporarily open/closed	Poor	Fair	Fair
Gamtoos	46	Permanently open estuary	Moderate	Fair	Fair
Gericke	30	Temporarily open/closed	Nil	Poor	None
Goda	66	Temporarily open/closed	Poor	Good	Good
Goukamma	35	Temporarily open/closed	Poor	Good	Good
Goukou	28	Permanently open estuary	Poor	Fair	Fair
Gourits	29	Permanently open estuary	Poor	Fair	Fair
Gqunube	70	Permanently open estuary	Poor	Good	Good
Gqunqe	82	Temporarily open/closed	Poor	Excellent	Excellent
Gqutywa	59	Temporarily open/closed	Poor	Good	Good
Gqwarha	77	Temporarily open/closed	Nil	Good	None
Grant's	51	Temporarily open/closed	Poor	Fair	None
Great Fish	55	Permanently open estuary	Moderate	Good	Fair
Great Kei	76	Permanently open estuary	Poor	Good	Fair
Groot (East)	42	River mouth	Poor	Fair	Good
Groot (West)	39	Temporarily open/closed	Poor	Good	Good
Groot Berg	13	Permanently open estuary	Moderate	Fair	Fair
Groot Brak	32	Temporarily open/closed	Poor	Fair	Fair
Gwaing	33	Temporarily open/closed	Poor	Good	Good
Gxara	77	Temporarily open/closed	Poor	Good	Good
CAULU .	, ,	Temporarity open/closed	1 001	3004	3000

Estuary	Page	Classification	Information	Condition	NBA
Gxulu	65	Temporarily open/closed	Poor	Good	Good
Haga-Haga	74	Temporarily open/closed	Poor	Good	Good
Hartenbos	31	Temporarily open/closed	Poor	Fair	Fair
Heuningnes	26	Permanently open estuary	Poor	Fair	Fair
Hickman's	67	Temporarily open/closed	Poor	Good	Good
Hlanze	68	Temporarily open/closed	Poor	Fair	Fair
Hlozi	66	Temporarily open/closed	Poor	Good	Good
Hluleka	103	Temporarily open/closed	Poor	Good	Good
Houtbaai	15	River Mouth	Poor	Poor	Poor
Ingo	109	Temporarily open/closed	Nil	Excellent	None
Jujura	85	Temporarily open/closed	Poor	Good	Good
Kaaimans	33	Permanently open estuary		Good	Good
Kaba/Khaba	123	Temporarily open/closed	Poor	Fair	Good
Kabeljous	45	Temporarily open/closed	Moderate	Good	Fair
Khandandlovu	121	Temporarily open/closed	Poor	Fair	Good
Kariega	51	Permanently open estuary		Fair	Fair
Kasuka	52	Temporarily open/closed	Moderate	Good	Good
Keiskamma	60	Permanently open estuary		Fair	Fair
Keurbooms	37	Permanently open estuary		Good	Excellent
Kiwane	61	Temporarily open/closed	Poor	Good	Good
Klein	24	Estuarine lake	Moderate	Fair	Fair
Klein Brak	31	Temporarily open/closed	Poor	Fair	Fair
Kleinemonde (East)	54	Temporarily open/closed	Good	Good	Good
Kleinemonde (West)	54	Temporarily open/closed	Moderate	Good	Good
Klein Palmiet	55	Temporarily open/closed	Poor	Fair	Fair
Klipdrif	43	Temporarily open/closed	Poor	Fair	Fair
Klipdrifsfontein	27	Temporarily open/closed	Poor	Excellent	Excellent
Knysna	36	Estuarine bay	Good	Good	Good
Kobonqaba	80	Permanently open estuary	Poor	Good	Good
Kongweni	125	Temporarily open/closed	Poor	Poor	Fair
Koshwana	130	Temporarily open/closed	Poor	Fair	Fair
Kosi	156	Estuarine lake	Good	Good	Good
Kowie	52	Permanently open estuary		Fair	Fair
Krom	17	Temporarily open/closed	Poor	Excellent	Excellent
Kromme	44	Permanently open estuary		Fair	Fair
Ku-Boboyi	120	Temporarily open/closed	Poor	Fair	Good
Kumpenzu	92	Temporarily open/closed	Poor	Excellent	Good
Ku-Nocekedwa	88	Temporarily open/closed	Nil	Good	Excellent
Kwagoqo	87	Temporarily open/closed	Nil	Good	Excellent
Kwanyana	115	Temporarily open/closed	Poor	Good	Good
Kwelera	70	Permanently open estuary		Good	Good
Kwenxura	73	Temporarily open/closed	Poor	Good	Good
Langebaan	14	Estuarine embayment	Good	Good	Fair
Lilyvale	63	Temporarily open/closed	Poor	Fair	Fair
Little Manzimtoti	142	Temporarily open/closed	Poor	Fair	Fair
Lottering	40	River mouth	Poor	Good	Excellent
Lourens	20	Temporarily open/closed	Poor	Poor	Fair
Lovu	142	Temporarily open/closed	Poor	Poor	Fair
Luphathana	112	Temporarily open/closed	Poor	Excellent	Excellent
Lwandilana	101	Temporarily open/closed	Poor	Good	Excellent
Lwandile	102	Temporarily open/closed	Poor	Good	Good
Maalgate	32	Temporarily open/closed	Poor	Fair	Good
Mahlongwa	139	Temporarily open/closed	Poor	Fair	Fair
Mahlongwana	139	Temporarily open/closed	Poor	Fair	Good
Maitland	47	Temporarily open/closed	Poor	Fair	Fair
Makosi	133	Temporarily open/closed	Poor	Fair	Good
Manzimtoti	143	Temporarily open/closed	Poor	Poor	Fair
Maphuzi	99	Temporarily open/closed	Poor	Good	Good

Estuary	Page	Classification	Information	Condition	NBA
Masimini	81	Temporarily open/closed	Nil	Good	None
Matikulu/Nyoni	150	Permanently open estuary	Poor	Fair	Good
Matjies	38	Temporarily open/closed	Poor	Good	Good
Mbango	128	Temporarily open/closed	Poor	Poor	Poor
Mbhanyana	93	Temporarily open/closed	Poor	Good	Excellent
Mbhashe	92	Permanently open estuary	Moderate	Good	Fair
Mbizana	123	Temporarily open/closed	Poor	Fair	Good
Mbokodweni	143	Temporarily open/closed	Poor	Poor	Poor
Mbotyi	111	Temporarily open/closed	Poor	Good	Good
Mcantsi	65	Temporarily open/closed	Poor	Good	Fair
Mdlotane	148	Temporarily open/closed	Poor	Fair	Good
Mdloti	146	Temporarily open/closed	Moderate	Fair	Fair
Mdumbi	101	Permanently open estuary	Poor	Good	Good
Mendu	90	Temporarily open/closed	Poor	Excellent	Excellent
Mendwana	90	Temporarily open/closed	Nil	Excellent	Excellent
Mfazazana	133	Temporarily open/closed	Poor	Poor	Fair
Mfolozi	153	River mouth	Moderate	Poor	Fair
Mgeni	145	Temporarily open/closed	Good	Poor	Fair
Mgobezeleni	155	Estuarine lake	Poor	Good	Good
Mgwalana	58	Temporarily open/closed	Poor	Good	Good
Mgwegwe	114	Temporarily open/closed	Poor	Excellent	Excellent
Mhlabatshane	132	Temporarily open/closed	Poor	Fair	Good
Mhlali	147	Temporarily open/closed	Poor	Poor	Fair
Mhlanga	145	Temporarily open/closed	Moderate	Fair	Fair
Mhlangamkulu	129	Temporarily open/closed	Poor	Fair	Fair
Mhlangankulu	122	Temporarily open/closed	Poor	Fair	Fair
Mhlangeni	126	Temporarily open/closed	Poor	Fair	Fair
Mhlathuze	152	Estuarine bay	Moderate	Fair	Fair
Mhlungwa	132	Temporarily open/closed	Poor	Poor	Fair
Mkhomazi	140	Permanently open estuary	Poor	Poor	Fair
Mkhozi	111	Temporarily open/closed	Poor	Excellent	Excellent
Mkumbane	136	Temporarily open/closed	Poor	Poor	Fair Excellent
Mkweni	113	Temporarily open/closed	Poor	Good Good	
Mlalazi	151 64	Permanently open estuary	Poor		Good
Mlele Mnamfu	134	Temporarily open/closed	Poor Poor	Good Fair	Good Fair
Mncwasa	98	Temporarily open/closed Temporarily open/closed	Poor	Good	Good
Mnenu	103	Temporarily open/closed	Poor	Good	Good
Mngazana	105	Permanently open estuary	Moderate	Good	Good
Mngazi	105	Permanently open estuary	Poor	Good	Fair
Mntafufu	100	Permanently open estuary	Poor	Good	Good
Mnyamenana	116	Temporarily open/closed	Nil	Excellent	None
Mnyameni	116	Temporarily open/closed	Poor	Good	Good
Morgan	75	Temporarily open/closed	Poor	Good	Fair
Mpahlane	117	Temporarily open/closed	Poor	Excellent	Good
Mpahlanyana	117	Temporarily open/closed	Poor	Good	Good
Mpako	98	Temporarily open/closed	Poor	Good	Good
Mpande	104	Temporarily open/closed	Poor	Good	Good
Mpambanyoni	138	Temporarily open/closed	Poor	Poor	Fair
Mpekweni	57	Temporarily open/closed	Poor	Good	Good
Mpenjati	122	Temporarily open/closed	Poor	Fair	Good
Msikaba	113	Permanently open estuary	Moderate	Excellent	Excellent
Msimbazi	141	Temporarily open/closed	Poor	Fair	Good
Mthakatye	102	Permanently open estuary	Poor	Excellent	Good
Mthambane	107	Temporarily open/closed	Poor	Good	Good
Mthamvuna	119	Temporarily open/closed	Poor	Good	Good
Mtana	60	Temporarily open/closed	Poor	Good	Good
Mthatha	100	Permanently open estuary	Poor	Fair	Fair

Estuary	Page	Classification	Information	Condition	NBA
Mtati	57	Temporarily open/closed	Poor	Good	Good
Mtendwe	73	Temporarily open/closed	Poor	Good	Good
Mthentu	114	Permanently open estuary	Poor	Excellent	Excellent
Mtentwana	118	Temporarily open/closed	Poor	Good	Fair
Mtentweni	129	Temporarily open/closed	Poor	Fair	Fair
Mtonga	104	Temporarily open/closed	Poor	Good	Good
Mtwalume	134	Temporarily open/closed	Poor	Poor	Fair
Mvoti	148	River mouth	Poor	Poor	Fair
Mvuzi	135	Temporarily open/closed	Poor	Poor	Fair
Mvutshini	124	Temporarily open/closed	Poor	Fair	Fair
Mzamba	118	Permanently open estuary	Poor	Good	Good
Mzimayi	137	Temporarily open/closed	Poor	Fair	Fair
Mzimkhulu	128	Permanently open estuary	Poor	Poor	Fair
Mzimpunzi	110	Temporarily open/closed	Poor	Good	Good
Mzimvubu	107	River mouth	Poor	Fair	Fair
Mzintlava	110	Permanently open estuary	Poor	Good	Good
Mzinto	137	Temporarily open/closed	Poor	Fair	Fair
Mzumbe	131	Temporarily open/closed	Poor	Poor	Fair
Nahoon	69	Permanently open estuary	Moderate	Fair	Fair
Ncera	64	Temporarily open/closed	Poor	Fair	Good
Ncizele	79	Temporarily open/closed	Poor	Good	Good
Nebelele	84	Temporarily open/closed	Nil	Good	Good
Nenga	99	Temporarily open/closed	Poor	Good	Fair
Ngadla	85	Temporarily open/closed	Poor	Good	Good
Ngane	140	Temporarily open/closed	Poor	Fair	Good
Ngculura	59	Temporarily open/closed	Poor	Good	Good
Ngogwane	78	Temporarily open/closed	Poor	Good	Good
Ngoma	89	Temporarily open/closed	Poor	Excellent	Excellent
Ngqinisa	61	Temporarily open/closed	Poor	Good	Good
Ngqusi	80	Permanently open estuary	Poor	Good	Good
Ngqurha	49	Temporarily open/closed	Poor	Poor	Poor
Ngqwara	83	Temporarily open/closed	Poor	Excellent	Excellent
Nhlabane	153	Estuarine lake system	Moderate	Poor	Poor
Nkanya	94	Temporarily open/closed	Poor	Good	Good
Nkodusweni	108	Temporarily open/closed	Poor	Fair	Good
Noetsie	36	Temporarily open/closed	Poor	Good	Good
Nonoti	149	Temporarily open/closed	Poor	Fair	Good
Nqabara	88	Permanently open estuary	Poor	Good	Good
Nqakanqa	97	Temporarily open/closed	Nil	Good	Excellent
Nqakanqana	97	Temporarily open/closed	Nil	Good	Excellent
Ntlonyane	93	Temporarily open/closed	Poor	Good	Good
Ntlupeni	108	Temporarily open/closed	Poor	Excellent	Good
Ntshambili	131	Temporarily open/closed	Poor	Fair	Good
Nyara	73	Temporarily open/closed	Poor	Excellent	Excellent
Nyumbazana	94	Temporarily open/closed	Nil Poor	Excellent	None
Old Woman's	56 12	Temporarily open/closed		Good	Fair
Olifants	12 23	Permanently open estuary	Moderate	Fair Fair	Fair
Onrus	12	Temporarily open/closed River mouth	Poor	Fair Fair	Poor
Orange Palmint			Moderate		Fair
Palmiet	22 37	Permanently open estuary	Moderate	Good Fair	Fair Fair
Piesang		Temporarily open/closed	Poor		Fair Good
Quinerha	69 78	Temporarily open/closed	Poor	Fair Good	Good
Qolora Oora	78 84	Temporarily open/closed	Poor Poor	Good Excellent	Good Good
Qora Ouko	84 75	Permanently open estuary			
Quko Patal		Temporarily open/closed	Poor	Excellent	Good
Ratel Richards Ray	26 152	Temporarily open/closed	Poor Moderate	Good Poor	Fair Fair
Richards Bay	132	Estuarine bay	wioderate	FUUI	ган

Estuary	Page	Classification	Information	Condition	NBA
Riet	53	Temporarily open/closed	Poor	Good	Good
Rocky Bay	138	Temporarily open closed	Nil	Fair	None
Rooiels	21	Temporarily open/closed	Poor	Good	Good
Ross' Creek	63	Temporarily open/closed	Poor	Fair	Good
Rufane	53	Temporarily open/closed	Poor	Poor	Fair
Sandlundlu	120	Temporarily open/closed	Poor	Fair	Fair
Schuster	17	Temporarily open/closed	Poor	Good	Excellent
Seekoei	45	Temporarily open/closed	Moderate	Fair	Fair
Seteni	147	Temporarily open/closed	Poor	Fair	Fair
Sezela	136	Temporarily open/closed	Poor	Fair	Fair
Shelbertsstroom	62	Temporarily open/closed	Poor	Fair	Fair
Shixini	86	Permanently open estuary	Poor	Good	Good
Sihlontlweni	83	Temporarily open/closed	Poor	Excellent	Good
Sikatsha	112	Temporarily open/closed	Poor	Excellent	Excellent
Sikombe	115	Temporarily open/closed	Poor	Good	Excellent
Silwermyn	18	Temporarily open/closed	Poor	Fair	Fair
Sinangwana	105	Temporarily open/closed	Poor	Good	Good
Sipingo	144	Modified estuary	Poor	Poor	Poor
Sir Lowry's Pass	20	Temporarily open/closed	Poor	Poor	Poor
Siyaya	151	Temporarily open/closed	Poor	Fair	Poor
Slang	43	Temporarily open/closed	Poor	Fair	Fair
Sout (East)	38	Permanently open estuary	Poor	Excellent	Excellent
Sout (West)	15	Canalized estuary	Poor	Poor	Poor
St Lucia	154	Estuarine lake system	Excellent	Fair	Poor
Steenbras	21	Permanently open estuary	Poor	Good	Good
Storms	41	River mouth	Poor	Good	Good
Sundwana	95	Temporarily open/closed	Nil	Excellent	Excellent
Sundays	49	Permanently open estuary	Good	Fair	Fair
Swartkops	48	Permanently open estuary	Excellent	Fair	Fair
Swartvlei	34 87	Estuarine lake system	Good Nil	Good Good	Good Excellent
Tenza Thongathi	87 146	Temporarily open/closed Temporarily open/closed	Poor	Poor	Poor
Thongathi Thongazi	121	Temporarily open/closed	Poor	Fair	Good
Thatshana	56	Temporarily open/closed	Nil	Fair	None
Thukela	150	River mouth	Poor	Fair	Fair
Timba	79	Permanently open estuary	Nil	Fair	Good
Tshani	100	Temporarily open/closed	Poor	Fair	Good
Tsitsikamma	42	Temporarily open/closed	Poor	Fair	Good
Tweekuilen	30	Temporarily open/closed	Nil	Poor	None
Tyolomnqa	62	Temporarily open/closed	Poor	Good	Good
Uilkraals	24	Permanently open estuary	Poor	Good	Fair
Umgababa	141	Temporarily open/closed	Poor	Fair	Good
Uvuzana	125	Temporarily open/closed	Poor	Fair	Fair
van Stadens	46	Temporarily open/closed	Poor	Fair	Good
Verlorenvlei	13	Estuarine lake	Poor	Poor	Fair
Vungu	126	Temporarily open/closed	Poor	Poor	Good
Wilderness	34	Estuarine lake system	Good	Good	Good
Wildevoëlvlei	16	Temporarily open/closed	Poor	Poor	Fair
Xhorha	95	Permanently open estuary	Poor	Good	Good
Zalu	82	Temporarily open/closed	Poor	Good	Excellent
Zandvlei	18	Temporarily open/closed	Moderate	Fair	Fair
Zeekoei	19	Temporarily open/closed	Moderate	Poor	Poor
Zinkwasi	149	Temporarily open/closed	Poor	Fair	Fair
Zolwane	119	Temporarily open/closed	Poor	Good	Good
	127	Temporarily open/closed	Poor	Fair	Fair